# 1.0 Public Consultation and Involvement Program Update

## **TABLE OF CONTENTS**

1.0	PUBLIC	INVOLVEMENT PROGRAM UPDATE	1
1.1	PREFA	CE	1
1.2	PRE-E	NVIRONMENTAL IMPACT STATEMENT FILING: ROUND 3	1
	1.2.1	Council Meeting Notes – Round 3	1
	1.2.2	Stakeholder Workshop Meeting Notes – Round 3	5
	1.2.3	MFEA Press Releases	47
1.3	POST-I	ENVIRONMENTAL IMPACT STATEMENT FILING: ROUND 4	49
	1.3.1	Advertising	49
	1.3.2	Environmental Impact Statement Seminars	57
	1.3.3	Newsletters	135
	1.3.4	Open Houses	148
	1.3.5	Public Information Booths	185
	1.3.6	Stakeholder Meetings	188
	1.3.7	Website	235
	1.3.8	Aboriginal Consultation	235

## **LIST OF TABLES**

Table 1.3-1 Newspaper Advertising	50
Table 1.3-2 Environmental Impact Statement Seminars	57
Table 1.3-3 MFEA Newsletter Distribution	136
Table 1.3-4 Public Open House Sessions	153
Table 1.3-5 Public Information Booths	190
Table 1.3-6 Consultation Meetings	193

## 1.0 PUBLIC INVOLVEMENT PROGRAM UPDATE

#### 1.1 PREFACE

Section 1 of the supplemental filing provides materials on the public involvement and consultation activities that were undertaken for the project following submission of EIS documents to federal/provincial regulators responsible for the Environmental Assessment, licencing and approvals for the project. Specifically, this section documents Round 3 Public Involvement Program materials that were not finalized at the time of EIS filing, and Round 4 of the Public Involvement Program for the proposed Floodway Expansion project, including detailed reporting on numbers of meetings, and records of what was presented and heard at various public consultation and involvement events held by the proponent and the Environmental Assessment Study Team during this round of activities. Also included are updates to Aboriginal consultation activities since the time of the EIS filing.

## 1.2 PRE-ENVIRONMENTAL IMPACT STATEMENT FILING: ROUND 3

This section contains information from Round 3 that was not finalized at the time EIS documents were filed.

## 1.2.1 Council Meeting Notes - Round 3

#### 1.2.1.1 Town of Morris

## Manitoba Floodway Expansion Project – Round 3 Municipal Meetings - EIA

#### Meeting Highlights

Meeting With Town of Morris Council Office – Morris, Manitoba June 8, 2004

#### In Attendance

#### For RM of Morris

Mayor B. Stevenson

- I. Grossman
- D. Hoffman
- J. Bergstresser
- C. Peters
- B. Fulford
- R. Murray
- M. Anderson (CAO)

## For Environmental Assessment Team

J. Osler - TetrES/InterGroup

## For Manitoba Floodway Expansion Authority

J. Thomson - Vice-President - Transportation

## Purpose of Meeting

The meeting was requested by the Environmental Assessment Team for the Floodway Expansion Project to:

- · Review status of EIA
- · Present key developments in project description since last meeting
- Present initial EIA findings
- Obtain input on additional mitigation measures
- Describe next steps in EIA findings

The meeting is one of a series of sessions being held with municipal Councils in the areas affected by the proposed Floodway Expansion Project as part of Round 3 of the EIA PIP.

1

Town of Morris Meeting – Round 3 June 8, 2004

## **Meeting Process**

John Osler of the Environmental Assessment Team made a brief summary presentation about:

- Status and scope of the Floodway Expansion EIA
- Important recent developments in the features of the Floodway Expansion project channel, highway bridges, agricultural drainage drop structures, outlet, land acquisition for channel, construction sequence.
- Initial EIA findings for:
  - o Groundwater levels and quality
  - Drainage and related effects
  - o Construction access and disruption
  - Land requirements and related effects
  - o Way of life / project benefits

Copies of the presentation as well as more detailed information about the Initial EIA Findings were provided to those in attendance. An electronic version of the presentation accompanies these notes.

Throughout and following the presentation, discussion took place in which:

- Council asked questions, offered perspectives, and identified issues related to what had been presented
- Where appropriate, representatives of the Environmental Assessment Team and Manitoba Floodway Expansion Authority offered perspectives on items raised by Council.

The following are highlights of the meeting and are intended to capture the key points that were raised or presented. They are not presented in the sequence in which they were raised at the meeting, nor are they a detailed or verbatim transcription of what was said.

#### Questions, Key Perspectives and Issues Identified by Council

The trucking industry is an important economic element of the community and with it PTH 75. Loss of the highway and the connection has substantial impacts not only in Morris but throughout the valley.

Are there any issues with dyking along the Red River?

Response – Enhancements to the West Dyke are being made to increase the level of freeboard to protect against possible wind and wave action. Enhancements to the west dyke will increase the level of protection to residents north of the dyke, it will not result in increased water levels south of the dyke.

Summer Operation – If this is pursued in the current project there are more issues to be considered than only the enhancement of recreational benefits in the City of Winnipeg. Obvious issues include the bank erosion that occurs all along the Red River from fluctuations in river levels.

Town of Morris Meeting – Round 3 June 8, 2004 Response – No recreation activities in the floodway will be implemented that either impede the flow of water through the channel or potentially place demand on the supply of water. J. Thomson noted that most applicants propose trails and other static or passive uses for the floodway channel following construction.

No summer operation of the floodway will occur during construction. Concerns have been raised by the public and others regarding impediments to fish passage, riverbank stability, and potential impacts to property owners both upstream and downstream. Further study and analysis, including securing the appropriate environmental approvals, is required before future summer operations can take place.

A Councillor described the relative importance of Morris to the surrounding region with the provision of potable water. The suggestion was made that the inclusion of a weir in the Red River immediately downstream of the Town might help ensure adequate water supply was present during low flow periods and help to reduce bank erosion.

Erosion – Another issue with potential summer water level operations is the impact it will have on riverbank erosion and is another reason this should be researched more before this is allowed to happen

If the floodway channel is not going to be deepened and just widened, will it accommodate the same water flow?

Response - The expanded floodway will still be able to accommodate 140 000 cfs with little to no deepening and just widening.

## 1.2.2 Stakeholder Workshop Meeting Notes - Round 3

The following are stakeholder workshop notes that were not finalized until after EIS documents were filed.

Date of Workshop	Workshop Location	Participating Organizations
June 3, 2004	Ste. Agathe	North Ritchot Action Committee
		768 Association
		Red River Valley Group
		Ritchot Concerned Citizens' Committee
June 15, 2004	Selkirk	Coalition for Flood Protection North of the Floodway
		Selkirk District Planning Board
		Birds Hill Park
		Area Residents
June 22, 2004	Winnipeg	Red River Basin Board
		Provincial Council of Women of Manitoba
		International Erosion Control Association
		Pembina Valley Conservation District
		International Institue of Sustainable Development
		North Turnbull Drive Group
		Area Resident

The following information is documented in this section:

- A copy of the invitation letter;
- A copy of the letter to review draft meeting notes;
- A copy of the letter indicating that the meeting notes have been finalized;
- Invitation lists;
- Sign in sheets;
- Finalized workshop notes;
- Workshop notes tracker/Action items tracker.

A copy of the Round 3 Public Involvement Program Newsletter and sample of presentation material was previously filed with the EIS filing in August and can be found in Appendix 3D.

#### Letter of Invitation





May 26, 2004

#### SAMPLE LETTER

Dear <NAME>:

#### RE: INVITATION TO PARTICIPATE IN A WORKSHOP FOR THE PROPOSED RED RIVER FLOODWAY EXPANSION PROJECT – PRESENTATION OF INITIAL FINDINGS

We are pleased to invite your organization to a Floodway Expansion Environmental Impact Assessment (EIA) workshop on **<DATE>** at the **<LOCATION>** from **<TIME>**. So everyone can participate in the session, we are asking that one to a maximum of three representatives from your organization attend the event. Back in February 2004, we conducted EIA workshops in Ste. Agathe, Selkirk, Dugald and Winnipeg. At these workshops, we provided project information and recorded your issues and concerns regarding the proposed Floodway Expansion project. This workshop has been organized for your organization to hear about initial findings of the EIA, as well as other relevant developments related to the project and EIA. The workshop will include an opportunity to:

- Preview information on the proposed Floodway Expansion Project to be presented at the Public Open House scheduled for <DATE> at the <LOCATION> between <TIME>.
- 2. Hear a presentation about the initial EIA findings for the Floodway Expansion Project.
- Provide your organization's perspectives on the initial findings.

findings.

The workshop will have the following format:

6:15 p.m 7:00 p.m.	A light meal will be provided with an opportunity to preview storyboard information on the proposed Floodway Expansion Project.
7:00 p.m 8:30 p.m.	Presentation of initial findings combined with a question and answer period.
8:30 p.m 9:30 p.m.	Round table session providing each participant with an opportunity to comment on initial

If you are interested, information about issues raised during the first round of EIA public involvement can be found on our web site at www.floodwayeia.com.

Should you have any questions regarding the format of the upcoming workshop, please feel free to contact Rhonda Kezema. You may also confirm or decline your attendance by contacting Rhonda at (204) 942-0654 or email <a href="mailto:rkezema@intergroup.ca">rkezema@intergroup.ca</a>. We look forward to meeting with you again in June.

Yours truly, INTERGROUP CONSULTANTS LTD.

Denis De Pape Principal and Senior Consultant

## <u>Draft Meeting Notes Letter</u>



Suite 604-283 Portage Avenue

July 14, 2004

#### SAMPLE LETTER

Dear < NAME>:

RE: DRAFT MEETING NOTES FROM THE <WORKSHOP DATE>, STAKEHOLDER WORKSHOP IN <LOCATION> REGARDING THE PROPOSED RED RIVER FLOODWAY EXPANSION PROJECT

Please find enclosed for your review and comment draft meeting notes from the <WORKSHOP DATE>, workshop in <LOCATION>, Manitoba regarding the proposed Red River Floodway Expansion Project. We have included copies to distribute to your members for their review. Please provide any comments you might have by July 28, 2004. I can be reached at (204) 942-0654 or by e-mail at bmcqurk@intergroup.ca.

Once the meeting notes have been finalized, they will be posted on the Environmental Assessment Team's web site (www.floodwayeia.com) and included in the Environmental Impact Statement. The Environmental Assessment Team's web site contains information on upcoming public involvement events associated with the Project and is updated regularly.

If you have any questions or comments about the Project or the public involvement process, beyond any meeting note changes, please do not hesitate to call Denis De Pape or John Osler of InterGroup Consultants, Ltd. at (204) 942-0654.

Yours truly,

INTERGROUP CONSULTANTS LTD.

But In Il

Brett McGurk Research Analyst

Enclosure

## <u>Final Meeting Notes Letter</u>



Suite 604-283 Portage Avenue Winnipeg, Manitoba R3B 2B5 e-mail: intergroup@intergroup.ca

August 3, 2004

#### SAMPLE LETTER

Dear < NAME>:

#### RE: FINAL MEETING NOTES ON THE PROPOSED FLOODWAY EXPANSION PROJECT

Please find enclosed the finalized notes from the workshop held on <WORKSHOP DATE>, in <LOCATION>, Manitoba regarding the proposed Red River Floodway Expansion Project. The final version of the notes has been revised to reflect any comments that were received during the review process, and will be included in a supplemental filing and posted on the Environmental Assessment Team's web site (www.floodwayeia.com). The Environmental Assessment Team's web site contains information on the Project and is updated regularly.

If you have any questions or comments about the Project or the public involvement process, please do not hesitate to call Denis De Pape or John Osler of InterGroup Consultants, Ltd. at (204) 942-0654.

Yours truly,

INTERGROUP CONSULTANTS LTD.

But me Il

Brett McGurk Research Analyst

Enclosure

## 1.2.2.1 Ste. Agathe Workshop

**Invitation List** 

**DR. ROB STEWART** 

North Ritchot Action Committee

MR. MORRIS MOROZ

Market Gardener

MR. ALBERT SUMKA

Market Gardener

MR. ROBERT DUERKSEN

768 Association Inc.

MR. FRANK WOYTOWICH

Red River Valley Group

MR. BOB STARR

Ritchot Concerned Citizen's Committee Inc.

Sign in Sheet

## STE. AGATHE WORKSHOP REGARDING

# THE PROPOSED FLOODWAY EXPANSION PROJECT – ENVIRONMENTAL IMPACT STATEMENT: INITIAL FINDINGS

Thursday, June 3, 2004 @ 6:15 p.m.

Name (Please Print)

1

Hrank Woytowick

Dosg Peterson Ride Hay

BRIAN ETER

Rida Cason ROBERT STARR

ROTS LOUPFOOT

Rob Skwart Paul Cliston Ste. Agathe Workshop - Organization

RM Ritchest Red River Valley

Group.

MFEA

MEA

KGS

RITCHOT CONCERNED . CITIZENS COMMITTEE INC

768 Assoc

NRKC W Ar

tels/IC

## Workshop Notes

## Manitoba Floodway Expansion Project – Round 3 Stakeholder Workshops - EIA

#### Workshop Highlights

Ste. Agathe Hall – Ste. Agathe, Manitoba June 3, 2004

#### In Attendance

#### For North Ritchot Action Committee

- P. Clifton (left meeting early but returned)
- R. Stewart

#### For Red River Valley Group

- D. Ford
- F. Woytowich

#### For Ritchot Concerned Citizens' Committee

- R. Starr (left meeting early)
- M. Clifton (left meeting early)

## For 768 Association

R. Loudfoot

#### For KGS

R. Carson

## For Environmental Assessment Team

- J. Osler TetrES/InterGroup
- D. Morgan TetrES/InterGroup
- D. De Pape TetrES/InterGroup
- B. McGurk TetrES/InterGroup
- D. Harron TetrES/InterGroup

## For Manitoba Floodway Expansion Authority

- D. Peterson
- R. Hay Floodway Engineer
- B. Peter Manager Design and Contracts
- D. McNeil Vice President Hydraulics (left meeting early)

Ste. Agathe Workshop – Round 3

June 3, 2004

#### Purpose of Workshop

The session was one of three workshops being held with organizations interested in the proposed Floodway Expansion Project. This series of workshops were part of the second round of the Public Involvement Program (PIP) for the Floodway Expansion Project Environmental Impact Assessment.

The purposes of the second round of workshops were to:

- Review status of EIA
- · Present initial EIA findings
- Obtain input on possible mitigation measures

#### Workshop Process

The Ste. Agathe workshop was part of Round Two of the PIP associated with the EIA of the proposed Floodway Expansion Project. Organizations that were invited to Round One workshops to identify their issues, perspectives and concerns about the project were also invited to participate in Round Two workshops to hear about initial EIA findings and provide comments on possible mitigation measures.

The sessions proceeded as follows:

- A light meal with an opportunity to preview the open house storyboards
- Hear a presentation on initial EIA findings combined with a question and answer period
- Round Table session providing each participant with an opportunity to comment on initial EIA findings.

During the open discussion and round table session:

- Stakeholder representative asked questions, offered perspectives, and commented on the initial EIA findings.
- Where appropriate, representatives of the Environmental Assessment Team and Manitoba Floodway Expansion Authority provided clarification and offered perspectives on items raised by the participants.

The following are highlights from the evening's discussion and are intended to capture the key points that were raised or presented. They are not presented in the sequence that they were raised at the meeting, nor are they a detailed or verbatim transcription of what was said. The input received during the workshop is presented by organization and not attributed to any one individual.

## General comments from attending organizations

The organizations stated that the compensation legislation is very important to them. They noted that MFEA's open house in Howden was not sufficient consultation on the legislation. The organizations also expressed disappointment that they were not provided the opportunity to shape the legislation. They should have been given this opportunity since the people they represent are a primary target audience for the legislation. They pointed out that the compensation bill is about to go to second reading and they have not been invited to comment on it to date.

There are many aspects of the legislation that residents south of the floodway are not pleased with. First, residents feel that it is inappropriate to have the Province, which is responsible for operating the floodway, also adjudicating compensation claims. Second, residents are frustrated that their right to sue has been taken away. Third, attendees noted that it is important to maintain land values in the area, and that compensation should be tied to the land. A negotiated agreement between the landowner and government, not legislation is the preferred vehicle for addressing compensation claims.

Many of the attendees strongly feel that the operating rules that were formalized in 1999 should be included in the assessment of the project. They asserted that granting a licence for the project and allowing the floodway to operate with the current operating rules is inappropriate. They contend that licensing the project would also mean implicitly licencing the floodway operating rules. One comment made by attendees is that they would like to see the floodway operate below state of nature for the protection of residents of the RM of Ritchot.

A high level of frustration was expressed about the Floodway Expansion project and its EIA not adequately dealing with and solving outstanding issues associated with operation of the Existing Floodway.

## Key perspectives and issues of workshop participants

## North Ritchot Action Committee (NRAC)

In the existing environment, is the maximum operation elevation 768 or 778 feet Above Sea Level (ASL)?

Response - The maximum operation elevation at the upstream side of the Inlet Control Structure is 778 feet ASL.

Is the City of Winnipeg's Waste and Water System part of the effects assessment?

Response - The City of Winnipeg's proposed flood protection projects are not within the scope of the effects assessment. However, the cumulative effect analysis will consider improvements to the City of Winnipeg's flood protection works because they are planned future projects.

Are the Shellmouth Dam and Portage Diversion part of the effects assessment? It is important to include these two projects when determining natural water levels.

Response - The Shellmouth Dam and Portage Diversion are part of the existing environment but will not be included in the effects assessment since their operation is not affected by Floodway Expansion.

A holistic approach to Environmental Assessment approach is imperative. Therefore, the Shellmouth Dam and Portage Diversion need to be considered and assessed in the Environmental Impact Assessment. Their operation is not affected by the expansion, but the expanded floodway is affected by their operation and they factor into the definition of natural water levels, into the operation above and below natural and therefore compensation. Moreover, they are patently included in the "cumulative effects" aspect of 16(1) and 16(2) of CEAA. The current environmental review is to satisfy the requirements of CEAA.

Who does the Shellmouth Dam and Portage Diversion benefit?

Response – For flood situations, the Shellmouth Dam and Portage Diversion are operated to benefit Winnipeg primarily. However, the Shellmouth Dam is also a multipurpose structure for water supply, flood protection and recreation for those Manitobans upstream and downstream of the dam.

What is the level of flood protection for residents south of the inlet without deepening?

Response - Without deepening the floodway channel, the level of flood protection is 1 in 120 to 1 in 140 year flood event for residents south of the inlet.

NRAC, as well as other attendees, were disappointed to find out that their level of flood protection has been reduced from 1 in 250-year flood, which the SAFE study claimed, to flood protection in the range of 1 in 120 to 1 in 140 year flood event.

The organization claimed that reducing the impacts of not deepening the floodway channel is to reduce the level of upstream protection. This has not been adequately recognized in the information presented on initial floodway impacts. Both the positives and negatives of not deepening must be included on the storyboards, not just the positives.

In 1997 was the water within a foot of the primary dykes in Winnipeg? The new operating rules say that no place in the City should water be less than two feet from the top of the primary dyke and, if so, more water will be held back with less going around the city. This would cause backwater flooding and is a large concern for residents south of the inlet.

Response – The peak water level in 1997 in St. Norbert was within two feet of the legislated Flood Protection Level (1980) and within one foot of the actual primary dike top elevation (constructed in 1950/51).

It was brought to the attention of the EA Team that using a return frequency in the presentation materials rather than characterizing flood events as "large" or "extreme" would be more useful.

Will the dykes protect the residents of Ste. Agathe if the water is allowed to reach 778 ASL at the inlet?

Response - Under extreme flood operations wherein the levels at the Inlet Control Structure would be allowed to rise to an elevation of 778 feet ASL, the dykes would not be able to protect the residents of Ste. Agathe. The dyking system, however, would protect residents in the 773 to 774 foot ASL range.

A representative commented that it is important for the EA Team to provide information directly to the residents in the community and not rely on Councillors for disseminating information.

Response – The public open houses for the EIA and MFEA's consultation process were intended to allow the general public to discuss the project and provide the EA Team and MFEA with their concerns.

What will the water levels be for a 1:700 year flood event south of the inlet? What will the water levels be for a 1997 type flood with an expanded floodway?

Response — Water levels with the expanded floodway will be lower than with the existing floodway immediately south of the inlet control structure for major flood events (1997) and will be similar for extreme flood events (1 in 700 and larger). For a 1997 type flood event, water levels would be approximately 1.5 feet lower at the inlet and tapering to no effect at Ste. Agathe.

An NRAC representative commented that it would be helpful to have the storyboards numbered at future meetings so people can specify which storyboards that they have comments about.

A representative was of the opinion that the City of Winnipeg should be responsible for the effects upstream until the operating rules have been reviewed.

One representative asked whether he could use Grand Pointe water level information as a proxy for flood protection for his home on Marchand Road – 3 kilometres south of the inlet because the immediate forebay area is not shown in any of the storyboards.

Response - This location should be quite accurate.

It is important to include a slide in the presentation materials and storyboards about what the expanded floodway will not do.

What level of protection will the dykes provide?

Response - The level of protection of the dykes would be approximately 773 to 774. Anything in the 778 and residents would be flooded.

Ste. Agathe Workshop – Round 3 June 3, 2004 5

Have engineers outside of the province, namely IJC engineers, reviewed and evaluated engineering design of components of the project?

Response - A group of outside engineers have reviewed KGS' plans. Moreover, there is a consortium of engineers working on the project, not just KGS.

A representative of NRAC commented that he does not see the engineering firms working on the project as credible. He postulated that since most of the engineering firms are based in Winnipeg no one would be against the project because they have flood protection and the Province and the City are regular clients. He has had to resort to hiring engineers outside of the province to assess the project.

#### Ritchot Concerned Citizens' Committee

Does the effects assessment include summer operations?

Response - The EIA focuses on effects of the project, and summer operation is not included in the effects assessment. However, summer operation of the floodway will be addressed in the cumulative effects analysis.

A representative of the committee was disappointed that nowhere on the storyboards was it mentioned the large amount of debt caused by flooding for those residents south of the inlet.

When will the separate consultation for the compensation legislation begin?

Response - The public had the opportunity to provide comments on the legislation through MFEA's public consultation events held from April to May 2004. Proposed Legislative Bills also have a separate public involvement process.

Does mitigation include mitigating adverse effects?

Response - Mitigation includes attempting to reduce adverse effects of the project specifically.

Can the public participate when the proposed compensation legislation goes to second reading?

Response - The public is allowed to participate in the review of any proposed legislation.

What is the financial contribution of the Federal Government to the project?

Response – To date, the Federal Government has committed to contributing \$120 million.

It was noted that residents south of the inlet should not have to pay for the expansion of the floodway considering it largely benefits the City of Winnipeg.

The group was informed that residents south of the floodway realize the importance of the floodway. However, they feel that they are being sacrificed to protect the residents of Winnipeg, and they are angered that there are still outstanding compensation claims from the 1997 flood. They expect compensation in the future to be dispersed efficiently and equitably.

The floodway bridges are 40 years old and have seen no maintenance. Is it imperative that the structures are replaced?

Response — With the current channel design all vehicular bridges would have to be replaced. It was also determined that due to the conditions of the bridges it was more cost effective to replace the bridges rather than retrofit the vehicular bridges. It is the Province's responsibility for maintaining the bridge structures.

One attendee noted that it has been recognized that summer operation of the floodway affects riverbank stability, but no further consideration has been given by the Province to riprapping the banks upstream of the inlet.

Both representatives of the organization left the workshop early, and for the following reasons:

- Both representatives thought residents upstream of the Inlet Control Structure were receiving 1
  in 250 year flood protection as a result of the project. At the workshop, the organization was
  informed that their level of flood protection would be up a 1 in 140 year flood event.
- 2. Representatives of the organization thought that MFEA was going to hold separate consultation processes on the compensation legislation and summer operations. It was brought to their attention that MFEA held those discussions during its round of public involvement in April. Representatives claimed that the environmental assessment process was not transparent and open due to MFEA not having separate consultation processes on the above topics. The organization also commented that MFEA must be more sensitive to upstream residents' concerns, noting that upstream residents have suffered greatly since 1997, and many of the residents have not financially recovered since the 1997 flood and are under a great deal of stress and anxiety over the situation.

Who should the organization contact to address their concerns on the consultation processes with respect to the compensation legislation and summer operations?

MFEA Response – Steve Topping, Director of Water Branch, Department of Water Stewardship, was identified as the person these concerns should be directed to.

Robert Starr, Maxine Clifton, and Doug McNeil left the meeting in frustration before it was completed.

What effects can upstream residents expect with the floodway expansion during a 1997-type flood under the current operating rules, including the effects of wave action from passing boats and wind?

MFEA Response — With a repeat of the a 1997 flood with and expanded floodway and current operating rules, the resultant peak water level would be approximately 18 inches lower at the Floodway Inlet Structure reducing to no difference at Ste. Agathe. The flood protection works in the valley constructed since the 1997 flood were required to meet the 1997 flood peak plus two feet of freeboard. Freeboard is a "safety factor" against thing such as waves if the water level is at the 1997 level.

Note: Various participants at the meeting, including representatives of both NRAC and RCCC, noted in review of the meeting notes that their understanding of the response provided at the workshop was that during a 1997 equivalent flood event with the Expanded Floodway, water levels would be at the top of the existing flood protection level and would overtop if subjected to the wake of a passing boat.

#### Red River Valley Group

The scope of the project needs to be broadened to include flood protection for the entire Red River Valley, not just focusing on flood protection for Winnipeg.

How much money is being saved by reducing excavation by 10,000 million cubic yards?

Response - An exact dollar amount is not currently available.

If costs for the proposed Floodway Expansion Project are reduced by changes to the amount of excavation, some of the savings should be used to improve flood protection for those south of the floodway inlet?

Response — The project is estimated to cost approximately 660 million dollars. The increased cost to replace the bridges will be partly offset by the reduced cost of excavating less material.

What erosion control measures are in place for the inlet and outlet?

Response - The outlet will be widened and designed to dissipate the energy of water as it exits at the outlet. Riprapping will occur immediately north of the outlet on the west bank and will extend for approximately one kilometre north over the area where erosion could occur from the water discharged from the expanded floodway. For the inlet, additional riprapping will be done on the upstream side of the structure itself to meet current design standards and handle extreme floods.

Was the recreational component of the project factored into the benefit/cost analysis?

Response – The benefit/cost analysis did not include possible recreational opportunities associated with the project.

How far east would floodwaters travel for areas south of the inlet if we experienced a 1 in 700 year flood?

Response - The water would extend for approximately 3 miles further than the 1997 flooded area.

What is the life expectancy of the inlet structure?

Response - The inlet structure has a life expectancy of approximately 75 years. However, a well-maintained structure could last up to 100 years.

Is there a plan to replace the inlet structure?

Response - The inlet structure will not be replaced because the dam safety analysis has determined that it is sound. There will be upgrades to the structure for security and other reasons.

Why in 1997 were reinforcement rods placed in the structure?

Response — Reinforcement rods were placed in the structure for safety precautions. There was a concern that the two beams that support the hydraulic cylinders were suspect. Normally the cylinders have an upward force on the gate. At a certain time in the stroke they become net buoyant and once past that condition it was thought that they would pull right out of the concrete. New anchors have now been installed.

Is 6 per cent of the cost for the project allocated to recreation?

Response - No final decision has been made with respect to funding recreational opportunities associated with the project.

A representative feels that the province is in a conflict of interest by being both responsible for the operation of the floodway and resolving compensation claims.

What is the design for the new bridge structures?

Response – The bridge structures will be similar to the existing bridges. The bridges will be built higher and they will have fewer piers, however.

How much land will be required for the purpose of the Project?

Response – A maximum of 500 acres (200 hectares) of land is to be acquired in floodway channel area; this amount has decreased from the original design where 1000 acres of land were needed. The exact location is not known but should be documented in the EIA.

What was determined through the inlet safety analysis?

Response - It was determined that enhancements are necessary at the inlet control structure such improved fire protection system and installation of additional riprap. It was also determined that the inlet could withstand the design flood and the water level of 778 feet ASL.

Ste. Agathe Workshop – Round 3 June 3, 2004 9

Did recreation lead the design of the floodway channel?

Response - No. The Province determined that instead of using the floodway only for flood protection that it would consider recreational opportunities that do not interfere with its primary purpose.

#### 768 Association

For a 1997-type flood and an expanded floodway the water levels will be roughly 1.5 lower at the structure tapering to no effect in Ste. Agathe. Will the water levels be the same regardless of the cross-section of the channel?

Responses - Although the exact numbers are not currently available, the numbers should not change significantly with the difference in the channel cross-section. One benefit for upstream residents will be less frequent operation above natural water levels with an expanded floodway.

Is the City protected from a 1 in 700 year flood with the change in channel design?

Response - The City of Winnipeg will be protected from a 1 in 700 year flood event regardless of what the final channel design will be.

When will each segment of the project be completed?

Response - The goal of the project is to have the floodway in a state so it could be operated during an emergency each spring.

Will the inlet lip berm be lowered to allow water to enter into the floodway at a lower level? Attendees noted that they would like the lip elevation lowered so water could enter into the floodway at a lower level and, thereby, reduce backwater effects.

Response – There is no plan to change the lip elevation. The inlet lip is at its current elevation to reduce the chance of ice entering into the floodway.

A representative commented that he was concerned with the operating rules; his experience with EIA processes is that when a project is granted a licence that it is allowed to be built and operate based on the current "rules". He feels that licensing this project will also mean implicitly licencing the floodway operating rules, which he feels should be included in the scope of the Environmental Assessment.

## 1.2.2.2 Selkirk Workshop

**Invitation List** 

MR. JACK JONASSON

Coalition for Flood Protection North of the Floodway

MR. DON PEARSON

Selkirk and District Planning Board

MR. JAKE BUHLER

Cook's Creek Conservation District

MR. ANDY SZUKIEWICZ

Bird's Hill Park

MR. JIM STINSON

Selkirk, MB

MR. GARY MACKINNON

Springhill Winter Park

MR. STU MCKAY

Cats on the Red

Sign in Sheet

## SELKIRK WORKSHOP

#### REGARDING

# THE PROPOSED FLOODWAY EXPANSION PROJECT – ENVIRONMENTAL IMPACT STATEMENT: INITIAL FINDINGS

Tuesday, June 15, 2004 @ 6:15 p.m.

Name (Please Print)

Eric Blais

BEH MIGOK

Osla Osla

Jant Joneson

Pon Pearson

Doug Peterson

Pudy brukinosos

Jim STINSON

gizant mounz

RICK CARSON NORM SMITH Selkirk Workshop - Organization

OHY

J G

IG

CFNF

Schirt Phy

MFEA

24/25

Bird Hill Pet

Lockfood

ACRES.

KGS Group

COALITION

MFEA

#### SELKIRK WORKSHOP

## REGARDING

# THE PROPOSED FLOODWAY EXPANSION PROJECT -ENVIRONMENTAL IMPACT STATEMENT: INITIAL FINDINGS

Tuesday, June 15, 2004 @ 6:15 p.m.

Doug Chorney

Selkirk Workshop - Organization

Resident St Peteri Rd Coalition for Flood Protestic

## Workshop Notes

## Manitoba Floodway Expansion Project - Round 3 Stakeholder Workshops - EIA

#### Workshop Highlights

Selkirk Legion – Selkirk, Manitoba June 15, 2004

#### In Attendance

## For Coalition for Flood Protection North of the Floodway

- J. Jonasson
- N. Smith
- D. Chorney

### For Selkirk District Planning Board

D. Pearson

#### For Birds Hill Park

A. Swizderski

## Area residents

- J. Stinson
- D. Allan

#### For KGS

R. Carson

## For Acres

G. Mohr

#### For UMA

E. Blais

## For Environmental Assessment Team

- J. Osler TetrES/InterGroup
- D. Morgan TetrES/InterGroup
- B. McGurk TetrES/InterGroup

## For Manitoba Floodway Expansion Authority

- D. Peterson
- B. Peter
- D. McNeil

Selkirk Workshop – Round 3

1

June 15, 2004

#### Purpose of Workshop

The session was one of three workshops being held with organizations interested in the proposed Floodway Expansion Project. This series of workshops were part of the second round of the Public Involvement Program (PIP) for the Floodway Expansion Project Environmental Impact Assessment.

The purposes of the second round workshops were to:

- Review status of EIA
- Present initial EIA findings
- · Obtain input on possible mitigation measures

## Workshop Process

The Selkirk workshop was part of Round Two of the PIP associated with the EIA of the proposed Floodway Expansion Project. Organizations that were invited to Round One workshops to identify their issues, perspectives and concerns about the project were also invited to participate in Round Two workshops to hear about initial EIA findings and provide comments on possible mitigation measures.

The sessions proceeded as follows:

- A light meal with an opportunity to preview the open house storyboards
- Hear a presentation on initial EIA findings combined with a question and answer period
- Round table session providing each participant with an opportunity to comment on initial EIA findings.

During the open discussion and round table session:

- Stakeholder representative asked questions, offered perspectives, and commented on the initial EIA findings
- Where appropriate, representatives of the Environmental Assessment Team and Manitoba Floodway Expansion Authority provided clarification and offered perspectives on items raised by the participants

The following are highlights from the evening's discussion and are intended to capture the key points that were raised or presented. They are not presented in the sequence that they were raised at the meeting, nor are they a detailed or verbatim transcription of what was said. The input received during the workshop is presented by organization and not attributed to any one individual.

#### Coalition for Flood Protection North of the Floodway (CFNF)

Members of CFNF are displeased that the Environmental Assessment only considers the effects associated with the Floodway Expansion Project and does not address problems with the Existing Floodway. Members of the organization indicated that the Floodway Expansion would exacerbate problems such as ice jamming north of the floodway outlet. They view MFEA as inheriting the floodway and its associated problems and that the scope of the project should include remedying these existing problems.

CFNF met with Terry Sargeant, Chair of the CEC and he indicated that alternatives to the project would not be considered, but the presentation suggests alternatives will be considered.

Response - The EIS will provide a brief overview on what flood protection alternatives were assessed in the past such as the Ste. Agathe detention structure; however, an examination of individual alternatives will not be included. A decision was made that the Floodway Expansion was the best option for flood protection for Winnipeg.

Which alternatives will be noted in the EIS?

Response - All of the alternatives will be mentioned in the EIS.

Dunning Crossing is an important transportation route for emergency vehicles and is often inaccessible during times of high precipitation. Is this problem considered part of the existing environment?

Response – This issue is considered part of the existing environment and will not be included in the Environmental Assessment. The issue would remain if the Project did not proceed.

Will the EIA discuss the proposed compensation legislation?

Response - The EIA will acknowledge that there is compensation legislation and it will be addressed in the cumulative effects analysis.

CFNF is upset that their right to sue has been taken away via the proposed compensation legislation.

Why was a downstream effects title not included in the presentation materials?

Response – The PIP materials do address downstream effects under the general effects heading of the presentation.

CFNF noted that during floodway operation it takes 12 hours for the water to reach the outlet through the city, while through the floodway it takes 6 hours. CFNF feels that the time delay could result in a double dosage of water that impacts ice jamming, causing subsequent backwater flooding. The organization noted that this time shift and its subsequent effects are unnatural. The organization commented that with the expanded floodway the problem would only be exacerbated because water levels would increase and flow at increased velocities.

Response - There are several areas in Selkirk that are prone to ice jams such as Breezy Point, Sugar Island and the Selkirk Bridge. The engineering studies have concluded that the Project will not have any significant impact on ice jams. The maximum design flows of the existing and expanded floodway are greater than what ice jams can withstand. The reported impact of the floodway includes a flow that reaches the Selkirk area a few hours before it would naturally through the Red River, but the impact would not be significant as it is likely that the ice jam would still be in place.

CFNF reiterated that it would like the engineering calculations for water flows of the Red River and the floodway at the time water exits the floodway outlet in Lockport during a flood event.

CFNF is not pleased with the quality of information on ice jamming north of the outlet. The organization noted that an in-depth study is required on ice jamming north of the outlet.

What was learned about ground water quality and quantity?

Response - The final report on groundwater quality and quantity still has to be completed. One important issue that is still being investigated is the possibility of surface water entering into the aquifer.

The organization feels that people north of the floodway deserve the same level of flood protection as those individuals in the city and south of the floodway.

There is a history of frustration with residents north of the outlet with inequitable distribution of financial assistance provided by the government of Manitoba to those who are affected by flooding. After the 1997 flood, for example, residents south of the inlet received \$110 million for flood proofing their homes, \$700 million is now being spent to protect the City of Winnipeg, and very little financial assistance has been provided to residents north of the outlet.

The proposed compensation legislation only talks about artificial flooding. CFNF asked how the Provincial government would compensate the farmer who has a feedlot and cannot operate it anymore due to flooding. The proposed legislation does not address this issue.

CFNF attended a preliminary CEC meeting on the scope of what could be discussed at the hearings and they were disappointed about the limited scope.

Why was there was no advertising in the Selkirk Journal the week of the open house in Selkirk?

Response – The open house was advertised two weeks ago. At the first open house, the public commented that that providing the notice only a week in advance was not enough time, so it was decided to advertise two weeks in advance of the open house.

The organization felt that they should be afforded the opportunity to hire independent consultants to evaluate information provided throughout the entire Environmental Assessment process, not just at the hearings. This is perceived as a major flaw of the Environmental Assessment process.

How will groundwater pollution from wastewater from the Highway 59 trailer court lagoon that empties into the floodway be addressed?

Response - This is an existing situation that is required to meet wastewater discharge regulations and is not part of the project. Water Stewardship is the provincial department responsible for water quality concerns of this nature. The wastewater discharges into the floodway from various sources are not part of MFEA's mandate.

There are locations in the floodway where the aquifer has been exposed when the original floodway was constructed. Periodically, water comes out of the ground and groundwater contamination is a large concern. Will this problem be remedied with the current project?

Response — Addressing this issue is not within the scope of the Project or the Environmental Assessment. Where construction or operation of the Floodway Expansion Project has the potential to adversely impact groundwater aquifers, appropriate mitigation steps will be taken to address this. This continues to be studied. Floodway Expansion will not make this situation worse.

The organization was pleased to hear that floodway channel deepening has been reduced to avoid possible groundwater effects.

CFNF believes the additional volume of water north of the floodway outlet during extreme flood events needs to be mitigated against. This artificial flooding will have a large impact on residents north of the outlet.

#### Area Residents

If it is determined that the project will cause significant environmental effects, is it possible to explore alternatives?

Response – The Environmental Assessment assesses the effects of the project and identifies ways to mitigate those effects. If it is determined that the residual effects of the project are too severe, a decision could be made not to proceed with the project. The Environmental Assessment process does not provide for re-assessment of past alternatives.

Where does the EIS go? Who reviews it?

Response — The EIS will be submitted to Manitoba Conservation. Once the EIS is released by, Manitoba Conservation, members of the public have 60 days to the review the document and to provide comments. MFEA will be required to respond to these comments and address any questions raised by Manitoba Conservation and others. Subsequently, public hearings will be held by the Clean Environment Commission (CEC). The hearings will be conducted to review the EIS and issues raised by the public in the Environmental Assessment process. The CEC reports the findings and provides advice and recommendations to the provincial Minister on issues discussed at the hearings. The minister will then make a decision on whether or not the project Should be granted a licence. Federally, the EIS will be provided to the federal responsible authorities (Infrastructure Canada and Fisheries and Oceans Canada) for consideration in their separate screening process. The draft screening report will be available for public review and comment and these comments will be considered in finalizing the report and making a determination as required under CEAA.

Does the EIA advocate mitigation first and then compensation if necessary?

Response - Emphasis is placed first on mitigating any adverse effects of the project and, if necessary, compensation.

It is difficult to put a dollar amount on quality of life and this is inevitably tied to the quality of water. The attendee commented that quantifying quality of life is necessary and needs to be included in the EIS. Also, if his quality of life was affected by the project, the only form of compensation would be for the provincial government to buy him out.

What do you mean when you say "summer" operation? One individual thought that the term needed to be changed to accurately reflect what it means.

Response - Summer operation is related to the period over the summer months (June, July, August) when rainfall is intense over a short duration.

Are there plans to reinstate the Red River Dredging Program? Where has dredging taken place in the past?

Response - There has been no decision by the Federal Government on whether the Red River Dredging Program will be reinstated. There are four areas along the Red River from Selkirk to the mouth of Lake Winnipeg where dredging has occurred in the past.

When will the EIS be submitted?

Response - The EIS will be submitted in early August 2004.

Who are the regulators for the project?

Response – Federally, the regulators (Responsible Authorities) are the Department of Fisheries and Oceans (DFO), and Infrastructure Canada. Other federal parties, including representatives from the Canadian Environmental Assessment Agency and Transport Canada are also involved. Provincially, Manitoba Conservation is the regulator.

What happens if the federal responsible authorities do not feel that the assessment was sufficient or the adverse effects are too severe?

Response - The federal responsible authorities have to review the EIS and if the assessment does not meet the requirements of CEAA the project will not proceed. The purpose of CEAA is to ensure that any project that is funded by the Federal Government or that affects federal jurisdiction meets certain environmental standards.

Are the City of Winnipeg upgrades part of the project?

Response - The City of Winnipeg upgrades are not part of the EIA, but will be addressed in the cumulative effects analysis because they are planned future projects.

Slide 18 of the appendix presentation should be changed to, "Ice jamming on the Red River will be related to the operation of the expanded floodway". The individual claims that the project will result in faster and higher water flows.

Interested organizations should be afforded the opportunity to hire independent consultants to evaluate information provided throughout the entire EIA process, not just at the CEC hearings. Attendees perceive this as a major problem with the Environmental Assessment process.

What part of the floodway will be deepened up to two feet?

Response - It has not been determined what locations will be deepened up to two feet. The EIA will indicate what areas of the floodway channel will be deepened.

What six bridges will be replaced?

Response – All six vehicular bridges crossing the floodway will be replaced: 1) St. Mary's Road; 2) PTH 59 South; 3) Trans-Canada Highway No. 1 East; 4) PTH 15; 5) PTH 59 north; and 6) PTH 44.

How long will construction be for the project?

Selkirk Workshop – Round 3 June 15, 2004 6

Response - The Floodway expansion project is planned to be under construction from 2005 to 2008. However, the excavation is planned in a minimum of four segments to limit the amount of time that construction occurs in any one area. The sequence of construction is expected to be from south to north.

What is a subsurface cutoff wall?

Response — A cutoff wall is a mitigation measure to prevent seepage out of an aquifer when excavating materials near an aquifer. A cutoff wall is being considered to avoid potential water level reductions in the Birds Hill aquifer.

How will we find topics of concern in the EIS?

Response - There will be a table of contents, which will be broken down into various Chapters, each one considering a particular element of the environmental assessment. For example, the Physical Environment chapter will discuss water levels and flows.

Does the way of life section of the EIA look at increased stress and anxiety levels due to the threat of flooding?

Response - The EIS will contain a section on way of life, which will look at how the project influences stress and anxiety of those potentially affected.

One attendee noted that it angers him to hear people discussing how to improve recreational opportunities associated with the project when his home and way of life are being threatened by flooding.

When will people be able to see answers to other peoples questions via the website?

Response -The EA Study Team responds directly to the individuals who ask the questions and do not post the responses on the website for the general public. Some of the questions will be answered in the EIS because the information is not currently available to provide a response.

How can people find out about issues in other potentially affected areas?

Response - The issue list at the end of the presentation provides a summary of the issues heard during Round 1 of the EIA PIP. Also, on the EA website, all the meeting notes and the issues report that summarizes the concerns raised by individuals during Round 1 of the EIA can be downloaded.

One attendee noted that breaches in the aquifer need to be dealt with immediately and that a court case could be brought against the provincial government if not done so. He feels that widened the floodway will result in enlargening the breaches and, therefore, potentially allowing floodway water to enter into the aquifer.

Who was responsible for the scope of the Project?

Response - A Project Administration Team with representatives from a variety of provincial and federal departments was responsible for developing the EIS Project Guidelines, which included determining the scope of the assessment. The EA Study Team is responsible for interpreting the quidelines.

Is the project on schedule?

Response — The project is on schedule. If the project is granted an environmental license, construction could commence in 2005.

What is the TAC? Who is on the TAC?

Response — The Technical Advisory Committee (TAC) was developed to review and provide advice on the Floodway Expansion Project to the Provincial Administration Team (PAT). The TAC is made up of representatives from federal and provincial departments that have an interest in the Project, including the PFRA and Transport Canada.

Why are water levels north of the floodway going to be 1 foot higher at the outlet during extreme flood events?

Response — During extreme events (1:700 year return) with the Existing Floodway, general flooding would occur throughout the City of Winnipeg. Water levels will be higher at the outlet since water is not being stored in the Winnipeg Floodplain and instead is transported through the Floodway Expansion downstream. The higher water level is one foot at the outlet structure tapering to zero at Lake Winnipeg.

Residents north of the outlet deserve the same level of flood protection as those within the city of Winnipeg and south of the inlet.

#### Selkirk District Planning Board

Is there a licence for the operation of the floodway?

Response - There is no license for the operation of the Existing Floodway. In 2002, the Federal government passed on the responsibility to the province with respect to operating the floodway. The current operating rules outlined in 1999 are the operating rules that this Project is adopting.

Are there any guidelines that guide the Environmental Impact Assessment?

Response - Guidelines have been prepared pursuant to the requirement of The Manitoba Environment Act and the Canadian Environmental Assessment Act. The purpose of the guidelines is to provide guidance to the Manitoba Floodway Expansion Authority on issues that should be considered in the Environmental Assessment of the Project and information that should be contained in the Environmental Impact Statement.

What is the objective of the CEC process?

Response - The Manitoba Clean Environment Commission is responsible for holding public hearings for the project in accordance with the EA and licensing process. The hearings will review the EIS and issues raised during the EA process by the public. The CEC will report its findings and provide advice and recommendations to the provincial Minister who decides whether the project should be licenced.

Last year water hit the bottom of the bridge in Selkirk and could have caused significant problems. Since Selkirk receives many downstream effects it should receive monies for infrastructure improvements.

Is the bridge in Selkirk going to be replaced?

Response - The bridge in Selkirk will not be replaced as this structure is not part of the Project.

What erosion control measures are in place for the inlet and outlet?

Response - The outlet will be widened and designed to dissipate the energy of water as it exits at the outlet. Riprapping will occur immediately north of the outlet on the west bank and will extend for approximately one kilometre north over the area where erosion could occur from the water discharged from the expanded floodway. For the inlet, additional riprapping will be done on the upstream side of the structure itself to meet current design standards and handle extreme floods.

It is important that the EA addresses problems with the existing floodway. Addressing these issues is imperative in order to move forward and not exacerbate these problems.

What is the design for the new bridges?

Response – The bridge structures will be similar to the existing bridges. The bridges will be built higher and they will have fewer piers, however.

Will the capacity of the Floodway Expansion be reduced due to only deepening it to a maximum of 2 feet instead of 6 feet?

Response - The capacity will not change; additional widening will allow it to accommodate the target design discharge of 140,000 cfs.

## Birds Hill Park Representative

The representative appreciated the opportunity to learn about the concerns of other stakeholders and information pertaining to the project. He noted that there appears to be many differing opinions on the severity of the project effects, and that reaching common ground will likely be difficult.

### 1.2.2.3 Winnipeg Workshop

**Invitation List** 

MS GAILE WHELAN-ENNS

Manitoba Wildland

MR. MARK MYROWICH

International Erosion Control Association

MR. DENNIS CUNNINGHAM

International Institute of Sustainable Development

MR. CLIFF GREENFIELD

Pembina Valley Conservation District

**MS JOAN MOORE** 

University of Manitoba - Faculty of Environment

MR. ALAN DIDUCK

University of Winnipeg Environmental Studies

**ENVIRONMENTAL ACTION COMMITTEE** 

Manitoba Naturalists Society

MR. DON BELL

North Turnbull Drive Group

MR. JOHN SINCLAIR

Natural Resources Institute University of Manitoba

MR. BRUCE HILDEBRAND

Consumers for Responsible Energy

MS PEGGY BAINARD-ACHESON

Native Orchid Conservation Inc.

MR. PAUL CLARKE

Manitoba Wildlife Rehabilitation Organization

MR. WAYNE HELGASON

Social Planning Council of Winnipeg

**MS TRISH SELLERS** 

Water Wisdom

MR. HAROLD TAYLOR

Red River Basin Commission

**MR. LARRY LEVENS** 

**Ducks Unlimited** 

MS ELIZABETH FLEMING

Provincial Council of Women of Manitoba

MR. GARY MACKINNON

Springhill Winter Park

Sign in Sheet

### WINNIPEG WORKSHOP

### REGARDING

# THE PROPOSED FLOODWAY EXPANSION PROJECT – ENVIRONMENTAL IMPACT STATEMENT: INITIAL FINDINGS

Tuesday, June 22, 2004 @ 6:15 p.m.

Name (Please Print)

Valerie Ruther ford

ase Machilla

Konne Saunders.

rober Shutt

Don Axander

Dave Morge

Jim Thouson

Com Oper

Dis Repu

Dennis Cunningham

Vous Mc Wil

Winnipeg Workshop - Organization

Red River Basin Board

465 Group

nov. Counil of Women of 43

NASECA. / IECA-NP

Red Pendo: m Unley Corsoval

tetes.

MFEX

<u> I</u>G-

 $\mathcal{I}$   $\mathcal{L}$ 

IISD

MFEX

## WINNIPEG WORKSHOP REGARDING

## THE PROPOSED FLOODWAY EXPANSION PROJECT — **ENVIRONMENTAL IMPACT STATEMENT: INITIAL FINDINGS**

Tuesday, June 22, 2004 @ 6:15 p.m.

Name (Please Print)

Don Bell Bome Bell

Winnipeg Workshop - Organization

retres

Nort-Turkell

North Tornbull Pr.

### Workshop Notes

### Manitoba Floodway Expansion Project - Round 3 Stakeholder Workshops - EIA

### Workshop Highlights

### Fort Rouge Leisure Centre – Winnipeg, Manitoba June 22, 2004

### In Attendance

#### For Red River Basin Commission

H. Taylor

V. Rutherford

#### For Provincial Council of Women of Manitoba

L. Saunders

### For International Erosion Control Association

V. Lee

D. Anthone

### For Pembina Valley Conservation District

D. Alexander

### For International Institute of Sustainable Development

D. Cunningham

### For North Turnbull Drive Group

C. Gregory

D. Bell

B. Bell

### Area resident

M. Olczyk

### For KGS

D. Macmillan

### For Environmental Assessment Team

D. De Pape - TetrES/InterGroup

J. Osler - TetrES/InterGroup

D. Morgan – TetrES/InterGroup

B. McGurk - TetrES/InterGroup

Winnipeg Workshop - Round 3

June 22, 2004

D. Harron – TetES/InterGroup

### For Manitoba Floodway Expansion Authority

- D. McNeil Vice-President Hydraulics
- J. Thompson Vice-President Transportation
- B. Peter Manager Design and Contracts

### Purpose of Workshop

The session was one of three workshops being held with organizations interested in the proposed Floodway Expansion Project. This series of workshops were part of the second round of the Public Involvement Program (PIP) for the Floodway Expansion Project Environmental Impact Assessment.

The purposes of the second round of workshops were to:

- Review status of EIA
- Present initial EIA findings
- Obtain input on possible mitigation measures

### Workshop Process

The Winnipeg workshop was part of Round Two of the PIP associated with the EIA of the proposed Floodway Expansion Project. Organizations that were invited to Round One workshops to identify their issues, perspectives and concerns about the project were also invited to participate in Round Two workshops to hear about initial EIA findings and provide comments on possible mitigation measures.

The sessions proceeded as follows:

- A light meal with an opportunity to preview the open house storyboards
- · Hear a presentation on initial EIA findings combined with a question and answer period
- Round table session providing each participant with an opportunity to comment on initial EIA findings.

During the open discussion and round table session:

- Stakeholder representative asked questions, offered perspectives, and commented on the initial EIA findings.
- Where appropriate, representatives of the Environmental Assessment Team and Manitoba Floodway Expansion Authority provided clarification and offered perspectives on items raised by the participants.

Winnipeg Workshop – Round 3 June 22, 2004

The following are highlights from the evening's discussion and are intended to capture the key points that were raised or presented. They are not presented in the sequence that they were raised at the meeting, nor are they a detailed or verbatim transcription of what was said. The input received during the workshop is presented by organization and not attributed to any one individual.

### International Institute of Sustainable Development

Has the EIA PIP been reduced by one round?

Response – The PIP contains the same number of rounds of activities as described in Round One. Round one (January/March 2004) related specifically to the EIA and initiated dialogue about the proposed Project. Round Two (April/May) related both to the EIA and key Project elmentsd associated with MFEA's mandate. Round Three (May/June) relates to the EIA and presents initial EIA findings, in terms of project features, potential effects and potential mitigation. Round Four (September) will relate to the EIA and will address the results set out in the EIS.

IISD is interested in looking at the effects of climate change on flooding and how climate change was included in the modeling. The Institute is also interested in how the concept of adaptive management was used in the project.

### Area Residents

Why is a joint Environmental Assessment being conducted?

Response — Infrastructure Canada will be contributing federal funds to the Project and, therefore, has a decision-making role in the Project under CEAA. Manitoba's requirements for environmental review and licensing are set out in The Manitoba Environment Act. Canada and Manitoba have agreed that when an environmental assessment of a project is required under both federal and provincial environment Acts, a cooperative environmental assessment will be undertaken to produce the type and quality of information and conclusions on environmental effects required by all federal and provincial parties making regulatory decisions.

What will the water levels be downstream of the outlet for a 1 in 700 year flood event?

Response – For extreme flood events (1:700 year), downstream water levels would be approximately 1 foot higher immediately north of the outlet tapering to zero at Lake Winnipeg. These water levels are higher due to reduced ponding in Ritchot upstream of Winnipeg.

Winnipeg Workshop – Round 3 June 22, 2004

### International Erosion Control Association (IECA)

Is revegetation north of the outlet the only method being used to mitigate against erosion in the spring?

Response – There is no specific erosion control plan as of yet, but one will be in place prior to construction.

Has information presented at the meeting been provided to those potentially affected residents downstream of the outlet?

Response – The information presented at the meeting has been provided to potentially affected residents and councils north of the outlet through council meetings, open houses and stakeholder workshops.

How were erosion and sedimentation studies conducted?

Response - Alternate sequences of construction were evaluated, with consideration of the erosion potential of each of the schemes considered. An erosion risk assessment using the Corps of Engineers HEC6 numerical model was used to evaluate the differences in erosion potential between each of the options considered. The preferred construction sequence was based on the scheme which had the least risk of erosion. The HEC6 sediment transport analysis software was used to quantify the magnitude of sediment that could potentially be eroded from the Floodway Channel during construction if a spring flood were to occur.

Will there be any opportunity to review the HEC 6 calculations?

Response – The public will be able to review the calculations as documented in the EIS. The EIS will be available on the public registry when it is filed with Manitoba Conservation.

What will the level of detail be in the EIS for the revegetation plan and construction schedule?

Response – The above documents will be as complete as possible prior to filing the EIS. The completed documents will be included in a supplementary filing following EIS submission.

The IECA encourages the use of Certified Professionals in Erosion and Sediment Control (CPESC) during environmental planning and construction of the project.

On slide 17 it mentions that activities will be managed so project related increases in total suspended solids in the Red River would be within provincial and DFO guidelines – What is included in the guidelines?

Response – Representatives of DFO and Manitoba Conservation are on the PAT, and any erosion control measures to be implemented will be reviewed by the two departments and all applicable guidelines adhered to.

Winnipeg Workshop – Round 3 June 22, 2004 Has the EIA looked at current recreational use of the floodway and associated safety concerns? It was mentioned that currently many snowmobilers are ignoring signage in the floodway and are snowmobiling in areas where they are not permitted.

Response — Part of MFEA's mandate is to look at possible recreation opportunities associated with the Floodway Expansion Project. In March 2004, MFEA called for expressions of interests to further explore these opportunities. MFEA is currently reviewing the submissions and a report on what it received. Safety concerns associated with recreational opportunities will also be addressed by MFEA.

Is there historical data on the gouge in the Existing Floodway Channel and its size?

Response - The gouge was present before the 1997 flood and expanded as a result of the 1997 flood.

Has any modelling been conducted on possible suspended solid levels if the floodway has to be used in the summer during construction?

Response – The modelling did not consider this event. No contingency measures have been put in place for such an event but will be addressed prior to construction.

What is the plan for the Seine River Siphon?

Response – There is no need to move the siphon as once expected. A gatewell will be located within the floodway spoil berm to allow pipes to be closed to prevent backwater flooding from the floodway channel to Grand Pointe.

Is there a danger of fish being caught in the floodway channel after a large flood?

Response - There are a series of pools and riffles in the floodway and fish have been known to become stranded in these areas. The intention is to create a continuous channel so fish do not remain in the channel during the winter time and flooding.

### Red River Basin Commission

Does the capacity of the Floodway Expansion change due to reduced deepening and increased widening of the floodway channel?

Response – The capacity of the floodway will not be affected due to changes to channel configuration. The Floodway Expansion will be able to accommodate 140 000 cfs of water.

Will there be additional drop structures in Springfield due to poor drainage in the area?

Winnipeg Workshop – Round 3 June 22, 2004

Response – The Springfield road drainage drop structures will be replaced and capacity improved to accommodate future upgrading of local drainage systems.

There is a perception that erosion on the west bank at the outlet is a substantive problem. What will be constructed to limit erosion on the west bank north of the outlet?

Response – The outlet will be widened and designed to dissipate the energy of water as it exits at the outlet. Riprapping will occur immediately north of the outlet on the west bank and will be extended for approximately one kilometre north of the existing riprap to cover the area where erosion could potentially occur from the water discharged from the Floodway Expansion.

How long is the floodway?

Response - The Existing Floodway is 46 kilometres long.

Where will the floodway channel start to be widened?

Response — The floodway channel will be widened starting at the intersection between the Emerson subdivision and Highway 59. The reason for not starting to widen the channel earlier is because of the gaps constructed in the floodway channel embankment allow the inlet capacity of Expanded Floodway to be reached without widening.

Will there be any construction for the first 5 miles of the floodway channel?

Response – There will be some work conducted on the low flow channel for the first 5 miles of the floodway channel.

Will there be a benefit for the residents of Ritchot if the Floodway Expansion has to be used for summer operation?

Response – There may be a slight benefit for Ritchot with an expanded floodway during summer operation.

The amount of intervenor funding is inadequate for a project of this magnitude. The amount of intervenor funding needs to be increased substantially.

Does the Existing Floodway handle water flows in the 60 000 to 70 000 cfs range?

Response – Under extreme flood events wherein the levels at the inlet control structure would be allowed to rise to an elevation of 778 ASL, the Existing Floodway could accommodate water flows of 90 000 cfs.

Is the impact caused by summer operation included in the EIA?

Winnipeg Workshop – Round 3 June 22, 2004 Response – The operation of the Existing Floodway during the summer will be included in the EIS in the discussion on cumulative effects and will form part of the existing environment against which predicted effects are assessed.

The organization felt that a model to indicate to the public how the floodway will accommodate 140 000 cfs of water would be very useful.

What will the scale for construction be in the summer vs. winter?

Response — The goal is to try and construct as much of the project (adjacent to the River) as possible during the winter months. By conducting construction activities in the winter, it will eliminate the need for additional mitigation projects such as developing cofferdams.

Will the St. Mary's bridge be replaced?

Response – The St. Mary's Bridge will be replaced and the alignment changed to reduce the curvilinear nature of the existing road.

Will the St. Mary's bridge be higher and longer?

Response - All vehicular bridges to be replaced will be built higher and longer and with fewer piers.

Will a boat launch on the north side of the inlet be included in the project? There was a boat launch in this location that was constructed following floodway construction.

Response – This will be considered by MFEA as part of its responsibility to look at possible recreational opportunities associated with the project.

### North Turnbull Drive Group

Due to a reduction in floodway channel excavation, will the Floodway Expansion be able to accommodate 140 000 cfs of water?

Response – Due to increasing the height of the bridges so they do not impede water flow, the reduction in deepening the floodway channel will not affect the ability of the floodway to accommodate design flows.

Residents have encountered erosion problems north of the floodway gates during the last few years. Some individuals have lost 25 to 30 feet of frontage recently. Residents feel that operating the inlet control gates is increasing the velocity of water and wave action and, therefore, causing accelerated riverbank erosion. What erosion protection measures will be in place at the inlet?

Winnipeg Workshop – Round 3 June 22, 2004 Response – Additional riprapping will be done on the upstream side of the inlet structure embankments to meet current design standards and to handle extreme floods. However, there will be no riprapping of private property. The reason for the large amount of erosion in recent years is due to larger flows of water over the last decade.

One representative was disappointed that \$700 million is being spent on flood protection for residents of Winnipeg, while people downstream of the floodway outlet will experience higher water levels during extreme flood events with no additional flood protection except for riprapping.

Will the reduction in property needed reduce the cost of the project?

Response – Overall, the project is still estimated to cost approximately \$660 million. The increased cost to replace the bridges will be partly offset by the reduced cost of excavating less material. The reduction in land requirements for the Floodway Expansion channel construction will not have a material impact on the overall estimated cost of the Project.

The organization is disappointed that \$700 million is being spent to address only large floods. The organization noted that money would be better spent trying to achieve better flood protection for all flood events.

### Provincial Council of Women of Manitoba

Will there by any dredging along the Red River?

Response – This is a separate issue and there are no plans under Floodway Expansion to reinstate the Red River Dredging Program.

### Pembina Valley Conservation District

Has global warming been taken into consideration in the engineering models?

Response – The cumulative effects analysis has included global warming and its possible flood implications.

### Response to Round 3 Questions

The following rationale should be considered in respect to the concern that has been raised.

- Without the Floodway, the riverbanks downstream of the Floodway would be subject to relatively high velocity and stages because the full floodwaters of the Red River would pass along this reach of the river. It is estimated, for example, that at a "natural flood" (no Floodway) that would just peak at the top of river bank, the average velocity of flow in the river (averaged over the cross sect ional area) at this location would be approximately 1.9 m/s under natural conditions.
- With the existing Floodway in place, this "bank-full" flood would be reduced in both water level (by some 3.3 m), and in velocity to about 1.5 m/s.
- Similarly, for larger floods, such as for the magnitude of the 1997 event, this reach of river would have been exposed without the Floodway to extensive flooding (over 2.5 m above the top of the river bank). Velocities of flow would have reached about 2.4 m/s (averaged across river cross section).
- With the Floodway in place, the stage for the 1997 event was limited to the top of the riverbank (approximately) and velocities of flow of only 1.6 m/s. The damages due to overtopping of the riverbank, including erosion of the riverbank and the adjacent land would be eliminated. Some additional velocity along the river bank could be associated with the concentration of outflow through the Floodway Control gates, and as the flow from the gates spreads out into the river downstream, but it is estimated still to be less than what would have occurred without the Floodway.
- For the expanded Floodway, the water levels along this reach will generally be lower than the situation with the existing Floodway. Similarly, the outflow from the structure will generally be reduced for all flood events. This further reduces the velocity along the riverbanks downstream of the Floodway Inlet Control Structure, and lessens to an even greater extent, the erosion potential compared to the pre-Floodway situation.

### Workshop Notes Tracker - Round 3

Status of Workshop Notes - Round Three

Date of Workshop	Workshop	Note taker	r Internal Review			MFEA Review			Stakeholder Review - 1st draft			Post on	Final version to	Post on	
			date sent	date rec.	changes made	date sent	date rec.	changes made	date sent to stakeholders		date rec including Phone calls	changes made	intranet	stakeholders and Roger	floodway eia website
	Ste. Agathe									North Ritchot Action Committee - Dr. Rob Stewart	Aug. 3	Yes	Oct. 6	Oct.15	
03-Jun-04		Brett - IG	Jun. 22	Jun. 25	yes	Jun. 25	Jun. 26	yes	Jul. 8						Yes
									"	Ritchot Concerned Citizens' Committee - Mr. Robert Starr	Jul. 15	Yes	"	п	п
									"	768 Association - Mr. Robert Duerksen		N/A	ı,		"
									"	Red River Valley Group - Mr. Frank Woytowich		N/A	"	"	"
	Selkirk									Coalition for Flood Protection North of		N/A			
15-Jun-04	Workshop	Brett - IG	Jun. 30	Jun. 30	yes	Jul. 2	Jul. 6	yes	Jul. 14	the Floodway - Mr. Jack Jonasson			Jul. 14	Aug. 3	Yes
									"	Selkirk District Planning Board - Mr. Don Pearson		N/A	"	"	"
									ıi	Birds Bill Park - Mr. Robert Mauthe		N/A	п	н	п
									"	Area resident - Jim Stinson		N/A	"	п	"
									"	Area resident - Duncan Allan		N/A	"	"	"
22-Jun-04	Winnipeg Workshop	Brett - IG	Jul. 15	Jul. 19	ves	Jul. 26	Jul. 26	ves	Jul. 28	Int. Erosion Control Assoc Mark Myrowich		N/A	Jul. 28	Aug. 12	Yes
					ĺ				"	NRI - John Sinclair		N/A	"	"	"
									"	Red River Basin Commission - Mr. Harold Taylor		N/A	"	"	п
									"	North Turnbull Drive Group - Bonnie Bell		N/A	"	"	"
									"	Provincial Council of Women of Mb - Ms. Elizabeth Fleming		N/A	"	"	"
									"	Pembina Valley Conservation District - Cliff Greenfield		N/A	"	"	II .
									"	IISD - Mr. Dennis Cunningham		N/A	"	"	"

### <u>Action Items Tracker – Round 3</u>

Date of Workshop	Workshop	Note Taker	Action/item request	Who is responsible	Action/item request completed
03-Jun-04	Ste. Agathe Workshop	Brett - IG	N/A	N/A	N/A
15-Jun-04	Selkirk Workshop	Brett - IG	N/A	N/A	N/A
22-Jun-04	Winnipeg Workshop	Brett - IG	N/A	N/A	N/A

#### 1.2.3 MFEA Press Releases

### Manitoba

Floodway Expansion Authority

Room 200, 155 Carlton Street Winnipeg, MB R3C 3H8 Phone: (204) 945-4900 Fax: (204) 948-2462

# Release

July 28, 2004 For Immediate Release

# NEW MODEL TO ASSIST IN ENGINEERING OF FLOODWAY OUTLET CONTROL STRUCTURE

### Floodway Expansion Projects Builds on Manitoba Research and Engineering Expertise

Winnipeg, Manitoba — Steve Ashton, Manitoba Minister of Water Stewardship, and Raymond Simard, Member of Parliament for St. Boniface, on behalf of Reg Alcock, President of the Treasury Board and Minister responsible for the Canadian Wheat Board, today unveiled a new, innovative scale model designed to test the hydraulic performance of the proposed design of an upgraded Floodway Outlet Control Structure at the Hydraulics Research and Testing Facility at the University of Manitoba.

"This project is an excellent example of how the benefits of the floodway expansion project flow to various sectors of our economy," said Ashton. "In this case, the University of Manitoba is working with local engineering firms to provide analysis of the proposed outlet design. This initiative builds on local expertise and represents an innovative partnership between the academic, technology and business communities."

"Increased flood protection for Winnipeg is a national infrastructure priority and the Government of Canada is pleased with the project's progress and with the participation of the University of Manitoba," said Simard, on behalf of Alcock. "This scale model helps illustrate flood impacts on a small scale, but it is also important to remember that the actual effects – economical, environmental, social – of another major flood in Winnipeg are much more difficult to measure and may have far more devastating consequences."

"The scale model will be important for testing the hydraulic performance of the proposed design," said Ernie Gilroy, CEO of the Manitoba Floodway Expansion Authority (MFEA). "It will help us to assess the impact of a new design on the expanded floodway and will help us to ensure that the structure meets its flood protection objectives. We are pleased to be able to work with the University of Manitoba and our engineers on this innovative project."

As part of the Red River Floodway expansion project, the current capacity of the existing channel will increase from 1,700 cubic metres (60,000 cubic feet) of water per second to 4,000 cubic metres (140,000 cubic feet) per second. To ensure that the Floodway Outlet Control Structure can accommodate the increased discharge, an upgraded outlet structure is being designed.





-2-

The 1:50 scale model will test and assess the hydraulic performance of the proposed design. The testing will focus on velocities in the vicinity of the outlet structure as well as energy dissipation so as to mitigate any downstream erosion of an expanded floodway. The cost for the project is estimated at \$110,000 and will include construction of the model, housing the model, testing at the Civil Engineering Hydraulics Lab and further analysis by Acres Engineering Consultants.

"I felt very strongly that model testing of the proposed floodway outlet structure should be done in Manitoba and the Hydraulics Research & Testing Facility is well equipped to facilitate this task," said Professor Jay Doering, Head of Civil Engineering at the University of Manitoba. "Partnering with local industry and government is both simulating and most welcome. Floodway expansion is yet another example of the world class engineering that occurs in this province. I am fortunate and proud to be associated with this project," added Prof. Doering.

In the aftermath of the 1997 "flood of the century", the Governments of Canada and Manitoba invested \$130 million in flood protection measures including \$110 million for rural Manitoba communities. Over the past year, Canada and Manitoba have announced an additional \$240 million to begin work on the floodway expansion – more than one-third the total project cost. Canada has recognized the project as a national infrastructure priority.

- 30 -

Contact: Ronuk Modha,

Manitoba Floodway Expansion Authority

(204) 945-4178, (204) 945-4900 or 1-866-356-6355

### 1.3 POST-ENVIRONMENTAL IMPACT STATEMENT FILING: ROUND 4

### 1.3.1 Advertising

### Press Releases

Advertising for the 4<sup>th</sup> Round of Public consultation began with the issuing of a press release on September 10, 2004. The press release identified all of the opportunities available for the public to learn about the floodway project, including the Public Information Booths at the St. Norbert Farmers Market, the Selkirk Town Plaza and St. Vital Centre, and the Public Open Houses in Lorette, East St. Paul and the University of Manitoba.

The press release was distributed to a list of Winnipeg and rural media, both print and electronic including:

- CJOB
- CBC Radio
- Winnipeg Free Press
- Winnipeg Sun
- CKY-TV
- CBC Television
- Global Television
- A-Channel
- Selkirk Journal
- Steinbach Carillon
- Beausejour Review
- Western Producer
- Emerson Southeast Journal
- Headingley Headliner
- Scratching River Post
- Valley Leader
- The Red River Vally Eco
- Dawson Trail Dispatch
- Aboriginal Peoples Television Network
- CBWFT Winnipeg
- CKSB St. Boniface
- Manitoba Community Newspapers Association
- CFAM Altona
- CHSM Steinbach/AM 1250
- CKMW Winkler
- CKJS Winnipeg
- CKXL Winnipeg


In addition to the news release distributed on September 10, a subsequent news release was issued on September 24 inviting the public to view the Floodway Outlet Control Structure Model as part of the Public Open House at the University of Manitoba on October 2. Media that attended the event included Global Television, A-Channel, CKY-TV and the Winnipeg Free Press.

### **Print Advertisements**

Newspaper advertisements were also undertaken in various Winnipeg and rural media commencing on Monday, September 13, 2004. A schedule and samples of the advertising is as follows:

Table 1.3-1
Newspaper Advertising

Newspaper	Advertisement Date			
Winnipeg Free Press	Saturday, September 18, 2004			
	Saturday, September 25, 2004			
The Winnipeg Sun	Sunday, September 19, 2004			
La Liberté	Thursday, September 16, 2004			
Altona Red River Valley Echo	Monday, September 13, 2004			
Steinbach Carillon	Thursday, September 16, 2004			
	Thursday, September 23, 2004			
Selkirk Journal	Monday, September 13, 2004			
	Monday, September 20, 2004			
	Monday, September 27, 2004			



## Manitoba

Floodway Expansion Authority

Room 200, 155 Carlton Street Winnipeg, MB R3C 3H8 Phone: (204) 945-4900 Fax: (204) 948-2462

# Release

August 6, 2004 For immediate Release

### ENVIRONMENTAL IMPACT STATEMENT FILED FOR RED RIVER FLOODWAY EXPANSION PROJECT

Public Consultations Result In Significant Improvements to Floodway Project: Gilroy

Winnipeg, MB – Ernie Gilroy, CEO of the Manitoba Floodway Expansion Authority (MFEA) has announced that significant improvements to the Red River Floodway expansion project have been identified in the project's Environmental Impact Statement (EIS) that has been filed with Manitoba Conservation in accordance with the Manitoba Environment Act.

"Since January, MFEA and our environmental consultants have been listening to the concerns of local residents from all corners of the region regarding their views on the Floodway Expansion Project," said Gilroy. "I am pleased to report that significant project improvements have resulted from our public consultation process including groundwater protection, improved land drainage structures, improved transportation infrastructure and a reduction in land acquisition requirements. These improvements have strengthened our EIS and have contributed to help make this project a model for sustainable development."

Gilroy noted that the Environmental Impact Statement concludes that the Project, after the implementation of mitigation measures outlined in the EIS, is expected to create no significant adverse effects on the biophysical or related socio-economic environments.

After the flood of 1997, the International Joint Commission (IJC) concluded that Winnipeg is at risk of major floods larger in magnitude than the 1997 event, and that the potential damages in the City of Winnipeg due to such floods would be greater than \$10 billion for a 1 in 700 year flood. Gilroy noted that, in addition to the economic impact, a flood greater than 1997 would also likely result in significant social and environmental damages. According to the EIS, it is estimated that in the event of a 1 in 700 year flood, 450,000 residents would be at risk of flooding without an expanded floodway.

As part of the environmental approval process, MFEA and the Environmental Assessment (EA) Study Team developed a public consultation and involvement plan (PIP) for the Red River Floodway Expansion Environmental Impact Assessment. The PIP was designed to provide early, ongoing and meaningful opportunities for the public involvement.

2

The process included consultation with municipal Councils, local citizen groups, interested Aboriginal communities, environmental non-government organizations and local residents in the RMs of Morris, Macdonald, Ritchot, Taché, Springfield, St. Clements, East St. Paul, St. Andrews and West St. Paul, in the Towns of Niverville and Morris, and in the Cities of Selkirk and Winnipeg. This consultation process began in January, 2004, and, to date, has consisted of three separate rounds of consultations, which were all completed prior to the filing of the EIS. A fourth round of public consultation is being planned for the fall.

The Red River Floodway expansion project involves a major expansion of the existing floodway protection system which includes the Floodway Channel, bridges, the Inlet and Outlet control works, utilities and services and the West Dyke to help divert flood waters around the City of Winnipeg. The project will allow more water to be diverted around Winnipeg during major floods by increasing the capacity of the floodway channel. This will greatly improve protection for the Winnipeg area from catastrophic floods materially greater than the 1997 flood (approximate 1 in 100 year return period), and provide Winnipeg reliable security against floods of up to the 1 in 700 year return period.

"In 1997, the Red River Floodway came very close to reaching its capacity during the Flood of the Century," said Gilroy. "This project will increase the capacity of the Existing Floodway, provide increased flood protection for residents of the Red River Valley and the City of Winnipeg and increase Winnipeg's flood security against floods up to a magnitude of 1 in 700 years."

The Existing Floodway was constructed between 1962 and 1968 at a cost of \$63 million. Since its completion, the floodway has saved Manitobans more than \$8 billion in flood losses.

The EIS has been filed with Manitoba Conservation in accordance with the Environment Act (Manitoba) and is now subject to review by both provincial and federal regulatory agencies, as well as the public. The EIS can also be accessed at www.gov.mb.ca/conservation/envapprovals/registries/redriverfloodway/index.html

or at the following Public Registries:

- Conservation and Environment Library, Main Floor, 123 Main St. Winnipeg
- St. James-Assiniboia Public Library, 1919 Portage Ave., Winnipeg
- Legislative Library, 200 Vaughan St., Winnipeg
- Manitoba Eco-Network, 2<sup>nd</sup> Floor, 70 Albert St., Winnipeg
- Selkirk and St. Andrews Regional Library, 303 Main St. Selkirk
- Jake Epp Public Library, 255 Elmdale St. Steinbach

-30-

Contact: Ronuk Modha,

Manitoba Floodway Expansion Authority

(204) 945-4178, (204) 945-4900 or 1-866-356-6355

### Manitoba

Floodway Expansion Authority

Room 200, 155 Carlton Street Winnipeg, MB R3C 3H8 Phone: (204) 945–4900 Fax: (204) 948–2462

# Release

September 10, 2004 For Immediate Release

# FLOODWAY AUTHORITY ANNOUNCES PUBLIC OPEN HOUSES AND PUBLIC INFORMATION BOOTH AS PART OF FOURTH ROUND OF CONSULTATION

### Public Encouraged to Learn about Project's Environment Impact Statement (EIS)

Winnipeg, Mb - To provide more opportunity for the public to learn about the Red River Floodway expansion project and the project's Environmental Impact Statement (EIS), the Manitoba Floodway Expansion Authority (MFEA) has announced additional outreach initiatives as part of its fourth round of public consultation.

"Since January, we have been listening and working with Manitobans to improve the floodway expansion project," said Emie Gilroy, CEO of MFEA. "The public's feedback and input has been invaluable and has helped to shape and improve this project. Our commitment is to facilitate an inclusive, innovative and informative public consultation process. The fourth round of public consultation is an excellent opportunity for the public to learn about these improvements and the project's EIS as we move forward on this historic project."

The initiatives announced today include three public open houses in Lorette, East St. Paul and Winnipeg, as well as a Public Information Booth that will be established at the St. Norbert Farmers' Market, the Selkirk Towne Plaza and St. Vital Centre.

"These initiatives complement other components of the fourth round of public consultation which includes half-day seminars on the environmental impact statement for local municipalities, stakeholder groups and the project's technical advisory committee," said the Honourable Reg Alcock, President of the Treasury Board and Minister responsible for the Canadian Wheat Board, on behalf of the Honourable Stephen Owen, Minister of Western Economic Diversification and Minister of State (Sport). "Individual meetings with local First Nations and Métis organizations are also being planned, which is all part of our ongoing commitment to share information and provide Manitobans with the opportunity to provide feedback on this important project."





-2-

"In 1997, the Red River Floodway came very close to reaching its capacity during the Flood of the Century," said Steve Ashton, Manitoba Minister of Water Stewardship. "An expanded floodway will protect an additional 450,000 residents and thousands of local businesses, who would otherwise be at risk of flooding during a 1 in 700 year flood. The fourth round of consultation is another opportunity for the public to learn about the benefits of this critical flood protection project." Ashton noted that it is estimated that the potential damages from a 1 in 700 year flood would be in excess of \$10 billion.

On August 3<sup>rd</sup>, after three separate rounds of consultations were completed, MFEA submitted an EIS to Manitoba Conservation for review. The EIS concluded that the Project, after the implementation of mitigation measures outlined in the EIS, is expected to create no significant adverse effects on the biophysical or related socio-economic environments. The fourth round of public consultation has been undertaken to update the public and provide information on the project's EIS.

Since January, MFEA has undertaken an extensive public consultation process regarding the floodway expansion project. The process included consultation with municipal Councils, local citizen groups, interested Aboriginal communities, environmental non-government organizations and local residents in the RMs of Morris, Macdonald, Ritchot, Taché, Springfield, St. Clements, East St. Paul, St. Andrews and West St. Paul, in the Towns of Niverville and Morris, and in the cities of Selkirk and Winnipeg.

In the aftermath of the 1997 "flood of the century", the Governments of Canada and Manitoba invested \$130 million in flood protection measures, including \$110 million for rural Manitoba communities. Over the past year, Canada and Manitoba have announced an additional \$240 million to begin work on the floodway expansion project. Canada has recognized the project as a national infrastructure priority.

"We want to invite Manitobans to learn more about one of largest infrastructure projects in Manitoba's history," said Gilroy.

The EIS can also be accessed at www.gov.mb.ca/conservation/envapprovals/registries/redriverfloodway/index.html

For more information on the independent environmental assessment process, please visit <a href="https://www.floodwayeia.com">www.floodwayeia.com</a>. For more information on MFEA and the floodway expansion project, please visit <a href="https://www.floodwayauthority.mb.ca">www.floodwayauthority.mb.ca</a> or contact:

Manitoba Floodway Expansion Authority 200-155 Carlton Street, Winnipeg, MB R3C 3H8

Toll free: 1-866-356-6355 Winnipeg: 945-4900

Contact: Ronuk Modha

Manitoba Floodway Expansion Authority

(204) 945-4178, (204) 945-4900, or 1-866-356-6355

-3-

### PUBLIC OPEN HOUSES

Learn About the Floodway Expansion's Environmental Impact Statement (EIS)

Since January 2004, the Manitoba Floodway Expansion Authority (MFEA) has been listening to Manitobans about the proposed Red River Floodway expansion project. These consultations have helped to shape and improve the floodway project. Last month, MFEA submitted an Environmental Impact Statement (EIS) to Manitoba Conservation for review. A fourth round of public consultations has been scheduled to provide an opportunity to help inform the public about the project's EIS.

MFEA representatives will be available at Public Information Booths at the following locations:

Saturday, September 18, St. Norbert Farmers Market,

3514 Pembina Highway

Saturday, September 25, Selkirk Towne Plaza, Selkirk, MB

366 Main Street

Sunday, September 26, St. Vital Centre, Winnipeg, MB

In addition, Public Open Houses will take place at the following locations:

Monday, September 27<sup>th</sup> Lorette Parish Hall, 1282 Dawson Road,

5:00pm to 8:00 pm Lorette, MB

Wednesday, September 29<sup>th</sup> Henderson Highway Legion Hall, 5:00 pm to 8:00 pm 3600 Devries, East St. Paul, MB

Saturday, October 2 Engineering Building,

9:00 am to 4:00 pm University of Manitoba

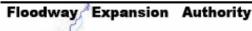
For more information, please visit our website at <a href="https://www.floodwayauthority.mb.ca">www.floodwayauthority.mb.ca</a> or contact us at

Manitoba Floodway Expansion Authority

200-155 Carlton Street, Winnipeg, MB R3C 3H8

Toll free: 1-866-356-6355 Winnipeg: 945-4900

### Manitoba



Room 200, 155 Carlton Street Winnipeg, MB R3C 3H8 Phone: (204) 945-4900 Fax: (204) 948-2462

# **Public Notice**

September 24, 2004 For Immediate Release

### PUBLIC INVITED TO VIEW FLOODWAY OUTLET CONTROL STRUCTURE MODEL

Winnipeg, Manitoba – In response to public interest, the Manitoba Floodway Expansion Authority (MFEA) has announced an opportunity for the public to view the Floodway Outlet Control Structure Model at the University of Manitoba.

"Since its unveiling, Manitobans have expressed an interest in viewing the Outlet Model," said Emie Gilroy, CEO of MFEA. "We are pleased to provide an opportunity for the public to view the model, learn more about the expansion project and participate in our 4<sup>th</sup> Round of public consultation."

In July, Steve Ashton, Manitoba Minister of Water Stewardship, and Raymond Simard, Member of Parliament for St. Boniface, on behalf of Reg Alcock, President of the Treasury Board and Minister responsible for the Canadian Wheat Board, unveiled the new, innovative scale model designed to test the hydraulic performance of the proposed design of an upgraded Floodway Outlet Control Structure.

As part of the Red River Floodway expansion project, the current capacity of the existing channel will increase from 1,700 cubic metres (60,000 cubic feet) of water per second to 4,000 cubic metres (140,000 cubic feet) per second. To ensure that the Floodway Outlet Control Structure can accommodate the increased discharge, an upgraded outlet structure is being designed. Testing on the model will focus on velocities in the vicinity of the outlet structure as well as energy dissipation so as to mitigate any downstream erosion of an expanded floodway.

The viewing will occur on October 2 at the University of Manitoba, Department of Civil Engineering, Hydraulics Research & Testing Facility. Individuals interested in viewing the model are asked to register with:

Becky McEachern Manitoba Floodway Expansion Authority (204) 945-4900 or 1-866-356-6355

-30 -

Contact: Ronuk Modha,

Manitoba Floodway Expansion Authority

(204) 945-4178, (204) 945-4900 or 1-866-356-6355





### 1.3.2 Environmental Impact Statement Seminars

A total of three seminars were held with various segments of the public in areas affected by the proposed Floodway Expansion Project as part of Round 4 Public Involvement.

Table 1.3-2 Environmental Impact Statement Seminars

Date	Location	Focus Group		
Wednesday, September 8, 2004	Winnipeg Convention Centre	Technical Advisory Committee		
Monday, September 13, 2004	Dugald Community Club	Rural Munipalities		
		(Chief Administrative Officers)		
Tuesday, September 14, 2004	Winnipeg Winter Club	Stakeholders		

The Seminars were requested by the EA Study Team and MFEA for the Floodway Expansion Project to:

- Review the status of the EIA.
- Facilitate where to find topic specific information within the EIS documents.
- Discuss initial comments and/or concerns about the reports.

The following information is provided for the Stakeholder and Municipal Seminars:

- A copy of the letter confirming attendance;
- A copy of the letter to review the draft seminar notes;
- A copy of the letter indicating that the meeting notes have been finalized;
- Invitation lists;
- Sign in sheets;
- Finalized seminar notes;
- Seminar notes tracker/Action items tracker; and
- Sample presentation.

The TAC Seminar meeting notes are also included in this section. These notes were forwarded to the TAC for their consideration but were not finalized.

### 1.3.2.1 Technical Advisory Committee

Sign in Sheet

# TECHNICAL ADVISORY COMMITTEE ENVIRONMENTAL IMPACT STATEMENT SEMINAR REGARDING

### THE PROPOSED FLOODWAY EXPANSION PROJECT

Wednesday, September 8, 2004 @ 9:00 a.m. Winnipeg Convention Centre - Presentation Theatre

Name (Please Print)	Department/Organization
Dave macmillan	KGS
Roger Rempel	Tetres
John Osler	Inter Group
Brett McGUrK	InterGroup
DOUG MENEIL	MFEA
Brin Peter	MFEX
NORN MEIER	WELLY
JIMP. MORKEN	ADDLESS CHUST
Gene Piasta	MFEA
Ruth Eden	MFEA
Tara Liske	MFEA
Bryan Schwart	MFEA
MELANIE BUECKERT	MFEA
O'm Thomason	MFEX
Rick Wondlen	P, +blada
Rook Modha	MFEX
L. Mady	INFC.

## TECHNICAL ADVISORY COMMITTEE ENVIRONMENTAL IMPACT STATEMENT SEMINAR REGARDING

### THE PROPOSED FLOODWAY EXPANSION PROJECT

Wednesday, September 8, 2004 @ 9:00 a.m. Winnipeg Convention Centre – Presentation Theatre

Name (Please Print)

Peggy Barried Adeson

Banus Word

MAURICE SHOOK

Dave Johing Kasherine Cumming

OUT BrODES BRIAN BEVAK, LARRY STEINSUIK

Chris Colp

Department/Organization

6.e.e.12. PW 65C.

TETVES CONSULTED INC

Tetres

MB. CONSTANTION

DOE/WPED.

MB INTERGOVERNMENTA AFFAIRS

Parks Carada

NRCan

HIGHUADS

HIGHWAYS

PWasa.

NWP-TC.

InterGroup

# TECHNICAL ADVISORY COMMITTEE ENVIRONMENTAL IMPACT STATEMENT SEMINAR REGARDING

### THE PROPOSED FLOODWAY EXPANSION PROJECT

Wednesday, September 8, 2004 @ 9:00 a.m. Winnipeg Convention Centre - Presentation Theatre

Name (Please Print)	Department/Organization
Don Harron	TITLES
Jim Perouite	MB. CONSERVATION
LARRY STRACHAN	EWIR. COA.
TERRY YOUMANS	EWIR. COA.
ROLLY WICKSTROM	ENVIR. CAM.
Bourly Rovine Jim Popplow me Health	
Jim Popplow me Heelth	18 of Tilities
DAN Malaughon	Monitoba Agriculture, Food 4 Rual Initiatives « E M M
Kristina Farmer	CEAA
Gerry Tessier	N,
Catherine Cook	WRHA
TRANT HEAND	MB Conspartion
Barry Briscoe	Environment Canada
Saddon McLend	for lubrastruction and
Beth Thomson	DFO

# TECHNICAL ADVISORY COMMITTEE **ENVIRONMENTAL IMPACT STATEMENT SEMINAR** REGARDING

### THE PROPOSED FLOODWAY EXPANSION PROJECT

Wednesday, September 8, 2004 @ 9:00 a.m. Winnipeg Convention Centre – Presentation Theatre

Name (Please Print)

Sandra Owens

RICK GRABOUR CKY

Ense Amoitt Chuck Jones

Alan Turner

Joseph Romeo William Lisica. Stan Wepnford D. Reterson

Department/Organization

Health

Transport Consolu Sunface) Manifoling Transportation W214A.

### Seminar Notes

### Manitoba Floodway Expansion Project – Round 4 TAC Meeting

### Meeting Highlights

# Meeting With The Technical Advisory Committee Winnipeg Convention Centre – Winnipeg, Manitoba September 8, 2004

#### In Attendance

### TAC Members

Keith Grady (Infrastructure Canada) Sheldon McLeod (Infrastructure Canada)

Jake Buhler (Cooks Creek Conservation District)

Peggy Bainard-Acheson (Public Works and Government Services Canada) Chris Colp (Public Works and Government Services Canada)

Bruce Webb (Manitoba Conservation)

Jim Petsnit (Manitoba Conservation)

Larry Strachan (Manitoba Conservation)

Trent Hreno (Manitoba Conservation)

Maurice Sydor (Environment Canada)

Terry Youman (Environment Canada)

Rolly Wickstrom (Environment Canada)

Barry Briscoe (Environment Canada)

David Jopling (Manitoba Intergovernmental Affairs)

Katherine Cumming (Parks Canada)

Greg Brooks (Natural Resources Canada)

Beverly Rouire (Manitoba Agriculture, Food and Rural Initiatives)

Dan McNaughton (Canadian Environmental Assessment Agency)

Kristine Farmer (Canadian Environmental Assessment Agency)

Gerry Tessier (Canadian Environmental Assessment Agency)

TAC Meeting - Round 4 September 8, 2004

Jim Popplow (Manitoba Health)

Sandra Owens (Health Canada)

Rick Graboercky (Health Canada)

Catherine Cook (Winnipeg Regional Health Authority)

William Libich (Winnipeg Regional Health Authority)

Steve Wopnford (Winnipeg Regional Health Authority)

Beth Thomson (Department of Fisheries and Oceans)

Ernie Ammitt (Manitoba Industry, Economic Development and Mines)

Chuck Jones (Manitoba Industry, Economic Development and Mines)

Alan Turner (Transport Canada)

Kelly Hunnie (Transport Canada)

Joseph Romeo (Manitoba Transportation and Government Services)

Brian Beyak (Manitoba Transportation and Government Services)

Larry Steins (Manitoba Transportation and Government Services)

Rick Handlon (Pitblado)

Bryan Schwartz (Pitblado)

Melanie Bueckert (Pitblado)

### Manitoba Floodway Expansion Authority

Doug McNeil

Jim Thomson

Doug Peterson

Brian Peter

Norm Meier

Gene Piasta

Ruth Eden

Tara Liske

Ronuk Modha

### **Environmental Assessment Study Team**

George Rempel

John Osler

Dave Morgan

Roger Rempel

Andrew McLaren

TAC Meeting - Round 4

September 8, 2004

Don Harron Brett McGurk Dave MacMillian (KGS)

### Question and Answer Period

### **Environment Canada**

Is there difficulty with the hydraulic capacity of the Inlet Structure?

Response – The 1997 flood revealed that there was head loss and reduction of discharge capacity of the Floodway Channel due to constrictions at the inlet. In order to address this, two segments (notches) were taken out of the Floodway Channel on the east embankment. To further improve the capacity at the inlet, a third notch will be added east of Highway 59. Cumulatively, the three notches will allow the inlet to handle 95% of the design flows. For additional information see Figure 4.3-2 and Section 4.3.3.4. in the EIS.

Will the ability of the Inlet Control Structure to accommodate greater flows provide added protection to individuals who reside on St. Mary's Road and Greenview Road?

Response - There will only be a minor improvement for the individuals who reside in these areas.

Is the premise that the road system becomes part of the dyking system where the West Dyke ends?

Response – The West Dyke will be lengthened approximately 12 miles and will follow the drainage divide. The provincial roads will form part of the dyking system where the West Dyke ends.

Will there be a buffer zone in front of the West Dyke?

Response - South facing portions of the West Dike will be armorered where necessary.

Will there be an increase in bank slope and deck elevations?

Response – All bridges and the deck elevations will be raised. The current channel side slopes are 6 to 1, except at the bridge structures where the side slopes are 9 to 1. The Expanded Floodway will have side slopes of 6 to 1 throughout.

Is it possible to reuse the existing bridge decks?

Response - CN has expressed an interest in using the girders for their operations when construction of the Project is complete. However, liability will continue to rest with the original user (MFEA) and the issue, therefore, needs to be further explored before a decision can be made on reuse. Where recycling is possible, the materials will be used.

It indicates in the EIS that TSS levels would be within the natural variability in the Red River during construction. Were annual averages or seasonal averages used to determine TSS levels?

Response – Annual averages were not used; variations within each relevant month were employed. We do not expect to see a measurable difference in TSS levels from removing vegetation in the Floodway Channel during excavation.

Will herbicides be used to assist in revegetating the Floodway Channel?

Response – Herbicides will have to be used when trying to revegetate the Floodway Channel with natural grasses. The most environmentally friendly herbicides will be employed.

There was not a lot of information in the EIS on maintenance of the Floodway Channel? Who is responsible for such maintenance?

Response – There is a small section in the EIS on maintenance in the Project Description (Section 4.14). Maintenance of the Floodway and the West Dyke is MFEA's responsibility.

Is further work going to be conducted on the Inlet Structure? Will stop logs need to be put in place?

Response - A dam safety analysis was conducted and it was determined that the Inlet Structure is structurally sound, but additional safety elements and redundancy need to be built into the structure. No stop logs will be put in place at the Inlet Structure.

Will the desilting program at the Inlet Structure be reinstated?

Response – This is part of maintenance with the Project, and MFEA would be responsible for such activities.

### Natural Resources Canada

In the erosion and sedimentation section, under construction Scheme A, why would there be zero risk of sediment loading in year one of construction?

Response – In construction Scheme A construction would start upstream and continued downstream and, therefore, existing vegetation would catch the sediment. In construction Scheme B, there would be more sediment loading because construction would commence downstream and continue upstream where no established vegetation would be able to catch the sediment.

### Canadian Environmental Assessment Agency

Why was there a reduction in the amount of land required for the Project (i.e., change from 1000 acres to 500 acres)?

Response - It was first thought that 1000 acres were needed to spoil the excavated materials. However, since the Floodway Channel will be largely widened and bridge height increased for those structures crossing the floodway, there was a reduction in the amount of excavation required. Therefore, the majority of the excavated material will be able to fit within the existing ROW.

Other than the vegetation fieldwork, is there any other information that will be included in the supplemental filing? When will the supplemental filing be available?

Response - In addition to the vegetation field study, other topics including documentation of Round 4 public involvement activities and the definition of emergency summer operation will be included in the supplemental filing. It is expected that the supplemental filing will be included in the information provided to the TAC in response to comments received after October 12, 2004. The intention is to Provide the TAC with one complete package of materials, as opposed individual packages of information as studies are completed.

# Action item: All Federal Responsible Authorities would like a list of what information will be included in the supplemental filing.

When the definition of summer emergency operation is formalized, will the effects of summer operation be included in the supplemental filing? We are concerned about the effects of summer operation on fish migration through the Floodway Channel.

Response - Summer operation is considered part of the existing environment and is not linked to the proposed expansion project, therefore, it did not need to be considered in effects assessment and will not be included in the supplemental filing.

Will the West Dyke height be increased?

Response - The West Dyke will be raised to increase the freeboard. The additional freeboard will provide additional protection from wave action damage.

### Health Canada

The presentation noted that there is ongoing work with Peguis and other First Nations – What is status on this issue?

Response — Three First Nations have been contacted, to date: Peguis, Brokenhead, and Roseau River. Brokenhead was contacted and had no issues with respect to the Project. However, they were interested in economic development opportunities associated with the Project. With respect to Roseau River, despite repeated attempts to contact the community since January 2004, no communication has been received. We are assuming that they do not have any interest in the Project and are not impacted by the Project. Peguis First Nation has demonstrated the most interest in the Project out of the three First Nations contacted. MFEA has initiated direct meetings with Peguis, the next opportunity being September 16, 2004, to improve understanding of its concerns with the Project. MFEA has also met with the Manitoba Métis Federation (MMF). Doug Peterson has been working with their Resource Manager to establish a process to meet with members of the MMF. The possible format could be two to three open houses in and around Winnipeg focused on interested Métis stakeholders. In addition to the above, a Key Person Interview Program with Peguis First Nation members was established to support the Socio-Economic component of the EIS.

Will there be further interviews with members of Peguis?

Response — In addition to the interview program that was completed prior to the submission of the EIS, two more interviews will be conducted in the near future with resource harvesters who were not available at the time.

Will the supplemental filing include the status on consultation with Aboriginals?

Response - The supplemental filing will include an update on the status of Aboriginal consultation.

Are there opportunities for Aboriginals to be involved in employment with Project?

Response - MMF and the Assembly of Manitoba Chiefs are actively involved in discussions pertaining to employment related to the Project. Peguis is currently developing a list of the skilled labourers in their community and will provide the list to MFEA. MFEA is committed to employment equity and providing opportunities for Aboriginals to become involved in employment associated with the Project.

The EIS concluded that the effects of the Project are insignificant and minor. Is it possible to mitigate the minor effects?

Response - Steps have already been taken in the Project design to reduce the potential impacts of the Project. For example, due to public concern about groundwater quality, the extent of channel deepening has been reduced. Also, in certain circumstances it is difficult to mitigate such effects. For example, dewatering at bridge piers is necessary so construction can take place safely; however, this could have a temporary effect on the water level - such an effect is unavoidable.

Is compensation available to those who experience Project-related flooding?

Response – The goal is to mitigate the effects of artificial flooding. However, if individuals experience Project-related flooding, they would be able to apply for compensation. In the event the Project must be

operated above natural water levels, compensation for upstream flooding will be awarded in accordance with the Red River Floodway Act. To the extent that flood mitigation was not fully effective during a flood event, MFEA is committed to ensuring that flood compensation will be provided to those adversely affected by incremental flooding caused by the Project.

### Transport Canada

Will raising the West Dyke impact the rail lines?

Response - MFEA is in the midst of providing information directly to Mr. Bob Err.

Will the Lac Du Bonnet rail line be disconnected prior to Project construction commencing?

Response - The Lac Du Bonnet rail line was removed a few years ago.

#### Infrastructure Canada

Slide 28 states that "...encouragement by MFEA and Manitoba to consider investment in rural flood protection, particularly north of the Winnipeg" – Why is focus placed on north of the Floodway Outlet?

Response — It became apparent through the public involvement process that residents north of the floodway felt that they were not receiving equitable flood protection. They commented that while residents south of the floodway inlet have received financial compensation and monies to flood proof their homes, residents north of the floodway have not received the same level of treatment.

When the definition of summer emergency operation is formalized, will the effects of summer operation be included in the supplemental filing?

Response - Summer operation is considered part of the existing environment and, therefore, it did not need to be considered in effects assessment and will not be included in the supplemental filing.

#### 1.3.2.2 Rural Municipalities

#### **Confirmation Letter**



Suite 604-283 Portage Avenue Winnipeg, Manitoba R38 285 tel: (204) 942-0654 fax: (204) 943-3922

September 7, 2004

#### SAMPLE LETTER

Dear <NAME>:

#### RE: ENVIRONMENTAL IMPACT STATEMENT SEMINAR - CONFIRMATION

This letter confirms that a representative(s) from the <MUNICIPALITY> will be attending the Rural Municipalities CAO Floodway Expansion Project Preliminary Engineering Studies and Environmental Impact Statement Seminar on Monday, September 13, 2004, from 1:00 p.m. to 4:30 p.m. The seminar will be held in Dugald, Manitoba, at the Dugald Community Club (543 Holland Street).

In addition to CAO's, if you feel that select councillors need to attend the session, we encourage you to invite them to the seminar. This seminar is part of the Round 4 Public Involvement for the proposed Floodway Expansion Project. The purpose of the seminar is to provide an overview of the engineering and environmental assessment status to date, and to provide a roadmap on the EIS to help facilitate where to find topic specific information in the EIS documents. It will also be an opportunity to discuss initial comments and/or concerns about the reports.

The EIS documents are located electronically at:

http://www.qov.mb.ca/conservation/envapprovals/registries/redriverfloodway/eis/toc.html, and a copy of the EIS Executive Summary will be mailed to your municipality office in the near future.

If you have any questions about the seminar, please contact Brett McGurk at (204) 942-0654. We look forward to seeing you at the seminar.

Yours truly,

INTERGROUP CONSULTANTS LTD.

But In Il

Brett McGurk, MNRM Research Analyst

#### <u>Draft Meeting Notes Letter</u>



Suite 604-283 Portage Avenue Winnipeg, Manitoba fax: (204) 943-3922

October 20, 2004

SAMPLE LETTER

Dear < NAME>:

#### RE: DRAFT MEETING NOTES FROM THE SEPTEMBER 13, 2004, SEMINAR IN DUGALD REGARDING THE PROPOSED RED RIVER FLOODWAY EXPANSION PROJECT

Please find enclosed for your review and comment draft meeting notes from the September 13, 2004, seminar in Dugald, Manitoba regarding the proposed Red River Floodway Expansion Project. Please provide any comments you might have by October 28, 2004. I can be reached at (204) 942-0654 or by e-mail at bmcaurk@intergroup.ca.

Once the meeting notes have been finalized, they will be posted on the Environmental Assessment Team's web site (www.floodwaveia.com) and included in the supplemental filing. The Environmental Assessment Team's web site contains information on the Project and is updated regularly.

If you have any questions or comments about the Project or the public involvement process, beyond any meeting note changes, please do not hesitate to call Denis De Pape or John Osler of InterGroup Consultants, Ltd. at (204) 942-0654.

Yours truly,

INTERGROUP CONSULTANTS LTD.

But In Il

Brett McGurk Research Analyst

Enclosure

#### Final Meeting Notes Letter



Suite 604-283 Portage Avenue Winnipeg, Manitoba R38 2B5 tel: (204) 942-0654 fax: (204) 943-3922 e-mail: intergroup@intergroup.ca

October 29, 2004

#### SAMPLE LETTER

Dear < NAME>:

#### RE: FINAL MEETING NOTES ON THE PROPOSED FLOODWAY EXPANSION PROJECT

Please find enclosed the finalized notes from the seminar held on September 13, 2004, in Dugald, Manitoba regarding the proposed Red River Floodway Expansion Project. The final version of the notes has been revised to reflect any comments that were received during the review process, and will be included in the supplemental filing and posted on the Environmental Assessment Team's web site (<a href="www.floodwayeia.com">www.floodwayeia.com</a>). The Environmental Assessment Team's web site contains information on the Project and is updated regularly.

If you have any questions or comments about the Project or the public involvement process, please do not hesitate to call Denis De Pape or John Osler of InterGroup Consultants, Ltd. at (204) 942-0654.

Yours truly,

INTERGROUP CONSULTANTS LTD.

But Will

Brett McGurk Research Analyst

Enclosure

**Invitation List** 

**MS JANET NYLEN** 

Rural Municipality of Springfield

MR. ROBERT POIRIER

Rural Municipality of St. Clements

MR. BOB MACCALLUM

City of Winnipeg

MR. YVES SABOURIN

Rural Municipality of Ritchot

**MS MIDGE ANDERSON** 

Town of Morris

MR. JOHN LIVINGSTONE

City of Selkirk

MR. JEROME MAUWS

Rural Municipality of East St. Paul

MR. DAN POERSCH

Rural Municipality of Tache

MR. SCOTT SPICER

Rural Municipality of St. Andrews

MR. TOM RAINE

Rural Municipality of Macdonald

MR. ERNIE BUHLER

Rural Municipality of Morris

MR. EARL STEVENSON

**Peguis First Nation** 

Sign in Sheet

### **RURAL MUNICIPALITIES & CITY OF WINNIPEG ENVIRONMENTAL IMPACT STATEMENT SEMINAR** REGARDING

#### THE PROPOSED FLOODWAY EXPANSION PROJECT

Monday, September 13, 2004 @ 1:00 p.m. Dugald Community Centre

Rural Municipality/Organization

Jeros July I pay 21

John Oslew

Du Stavrit

Both Mout

## RURAL MUNICIPALITIES & CITY OF WINNIPEG ENVIRONMENTAL IMPACT STATEMENT SEMINAR REGARDING

#### THE PROPOSED FLOODWAY EXPANSION PROJECT

Monday, September 13, 2004 @ 1:00 p.m. Dugald Community Centre

Name (Please Print)

Yves Sabouain

Valerie Kuther Send

DAN POERSCH

Oin Ross

I wan Look.

Due Pors

Dowy Petusa

Rural Municipality/Organization

RIM C TACKE

MEA

MTEX RMy Springfield

WEBA

#### Seminar Notes

#### Manitoba Floodway Expansion Project - Round 4 Council Representatives Seminar - EIA

#### Meeting Highlights

#### Council Representatives Seminar Dugald Community Club – Dugald, Manitoba September 13, 2004

#### In Attendance

#### Moderator

D. Stewart

#### For City of Selkirk

R. Borsa

#### For RM of Springfield

- D. Donaghy
- J. Holland

#### For RM of Ritchot

- B. Wiliman
- Y. Sabourin
- V. Rutherford

#### For RM of Macdonald

- D. Dobrowolski
- T. Raine
- D. Grabowsky

#### For Infrastructure Canada

K. Grady

#### For RM of Tache

D. Poersch

#### For Environmental Assessment Team

- J. Osler TetrES/InterGroup
- D. Morgan TetrES/InterGroup
- B. McGurk TetrES/InterGroup

Council Representatives Seminar – Round 4 September 13, 2004

1

#### For KGS Group

R. Carson

#### For Manitoba Floodway Expansion Authority

- D. McNeil Vice-President Hydraulics
- J. Thomson Vice-President Transportation
- D. Peterson Manager of Environmental Services
- T. Lyski Engineer in Training

#### Purpose of Seminar

The Seminar was requested by the Environmental Assessment Team and MFEA for the Floodway Expansion Project to:

- Review the status of the EIA
- Facilitate where to find topic specific information within the EIS documents
- · Discuss initial comments and/or concerns about the reports

The meeting was one of a series of sessions being held with various segments of the public in areas affected by the proposed Floodway Expansion Project as part of Round 4 public involvement.

#### Meeting Process

MFEA representatives presented information on:

- The need for the Project
- Floodway expansion benefits

Members of the Environmental Assessment Study Team then presented information about:

- Status of EIA
- Environmental Assessment approach
- · Public involvement process, including how the public has affected the Project
- Project description
- · Summary of Environmental Assessment findings
- · Where to find topic specific information within the documents
- Monitoring and follow-up
- Next steps in the process

Throughout and following the presentations, discussion took place in which:

- · Attendees asked questions and offered perspectives on what had been presented
- Where appropriate, representatives of the Environmental Assessment Team and Manitoba Floodway Expansion Authority answered questions and assisted attendees in finding information within the EIS documents.

The following are highlights of the seminar and are intended to capture the key points that were raised and presented. They are not presented in the sequence in which they were raised at the meeting, nor are they a detailed or verbatim transcription of what was said.

#### Questions, Key Perspectives and Issues Identified by Council Representatives

#### Rural Municipality of Ritchot

There is little information in the EIS documents with respect to whether the inlet lip berm will be lowered to allow water to enter into the floodway at a lower level. It is the perception within the RM of Ritchot that the inlet lip holds back approximately 8 feet of water prior to water entering into floodway.

Response - The inlet lip berm will not be changed as part of the Floodway Expansion Project. It was determined in a study conducted by KGS in 1995 for the City of Winnipeg, that removing the inlet berm would provide very little benefit to individuals who reside immediately upstream of the inlet.

## Action item: John Osler will provide Valerie Rutherford with additional information on the inlet lip.

With an expanded floodway, will residents in Ritchot be affected by backwater flooding via the Seine river diversion structure?

Response - This is concern shared by people residing in Tache, Springfield, and Ritchot will be discussed on Wednesday, September 15, 2004, at the Centre Jubinville in Lorette, Manitoba. It has been determined that residents in these areas are better off today than in 1997 with a repeat of the 1997 flood and will be better off with the Expanded Floodway than the current situation with respect to flooding.

It is unacceptable to base emergency summer operation of the floodway on a 5-day forecast. Furthermore, the summer operation needs to be included in the effects assessment.

Response - Summer operation is part of the existing environmental and, therefore, it was not assessed in the effects assessment.

With respect to Slide 51, it is important to comment that residents upstream of the inlet also experience erosion. The RM of Ritchot feels that the operation of the floodway during emergency summer operation exacerbates the level of erosion near the inlet.

Will the RM of Ritchot have representation on the committee responsible for operation of the floodway?

Response - MFEA is responsible for the design, construction and maintenance of the floodway; Manitoba Water Stewardship is the operator of the floodway and is also responsible for chairing the Floodway

Operation Advisory Committee. We advise you to contact Water Stewardship to further discuss your representation on the committee.

Will there be any mitigation conducted on the low flow channel if it impacts groundwater in the Grande Pointe area?

Response - A mitigation fund has been set up for any unanticipated effects as a result of the Project. However, current information indicates that modifications to the low flow channel should not affect groundwater quality or quantity.

#### Rural Municipality of Tache

The RM of Tache would like the opportunity to lengthen the review time for the EIS since they were not supplied with a copy.

Response - The RM of Tache will have to bring their concerns to Mr. Bruce Webb, Manitoba Conservation. It is important to note that the copies sent to the RMs were courtesy copies; MFEA was not required to distribute such copies as part of the environmental review process. Copies of the EIS are located in public registries throughout Manitoba for the public to access.

Action item: Doug Peterson will send a copy of the EIS to the RMs of Macdonald and Tache.

#### Rural Municipality of Macdonald

When will the final design of the West Dyke extension be completed?

Response - The final design of the West Dyke can be expected to begin in November 2004. Once the final design is complete, MFEA will hold a meeting with residents in the RM of Macdonald.

#### City of Selkirk

In the June 2004 meeting with Council, it was noted that the City of Selkirk would receive revised water elevation maps. When can Council expect to see the maps?

Action item: Randy Borsa and Doug McNeil will discuss after how to provide the City of Selkirk with the requested information.

People residing in Selkirk feel that floodway operation has an effect on ice jamming north of the floodway that causes subsequent backwater flooding. What did the EIS conclude on this matter?

Response - The information on ice jamming is located in Section 5.7 of the EIS. Due to concerns expressed at public involvement activities in Selkirk regarding the impact of the floodway on ice jamming, further studies were conducted. The conclusion was that the Project is not expected to have any effect on the frequency and/or severity of ice jamming at and downstream of Selkirk.

Selkirk was promised that they would be funded for dyking and a flood pumping station. What is the status on this issue?

Response - MFEA was not mandated to provide funding for the above projects.

#### Rural Municipality of Springfield

The municipality has not heard anything regarding Round 4 public involvement. When and where will the public involvement activities be taking place?

Response - MFEA representatives will be available at public information booths at the following locations:

- Saturday, September 18 St. Norbert Farmers' Market (3514 Pembina Highway), Winnipeg,
   Manitoba
- Saturday, September 25 Selkirk Town Plaza (366 Main Street), Selkirk, Manitoba
- Sunday, September 26 St. Vital Centre, Winnipeg, Manitoba

In addition to the above, public open houses will take place at the following locations:

- Monday, September 27 Lorette Parish Hall (1282 Dawson Road) 5:00 to 8:00 pm, Lorette,
   Manitoba
- Wednesday, September 29 Henderson Highway Legion Hall (3600 Devries) 5:00 to 8:00pm,
   East St. Paul, Manitoba
- Saturday, October 2 Engineering Building, University of Manitoba 9:00 to 4:00 pm.

It is important to note that the format for this round of open houses will be different than previous rounds. At the open houses there will be no formal question and answer session, but subject area specialists will be at relevant storyboards to answer questions. Separate meetings will also be taking place with stakeholders and discussions will continue with interested First Nations such as Peguis.

Is there any place on the Internet where one can obtain information on dates, times and locations of the public involvement activities?

Response - Both MFEA (<u>www.floodwayauthority.mb.ca</u>) and the EA Study Team (<u>www.floodwayeia.com</u>) have active websites where this information will be updated shortly.

To date, the RM of Springfield has not heard anything about its participant funding. What is the status on the funding?

Response - The Minister of Conservation will advise those who will receive funding. A decision is being made shortly on this matter.

Slide 24 is confusing because while the effects assessment did not include the existing environment, the cumulative effects assessment had to consider the existing environment (i.e., existing floodway). The RM is concerned about intrusion of floodway water into the aquifer caused by the existing floodway when it was first built.

Response — MFEA will mitigate against adverse effects caused by the Project. If it was determined that the Floodway Expansion increased the amount of water entering into the aquifer, that additional amount of water would need to be mitigated against. MFEA does not have the responsibility to rectify the effects of the existing floodway, such as the possible intrusion of floodway water into the aquifer.

In order for the RM to be granted additional land for residential purposes, further studies on groundwater quality and quantity need to be conducted. Where in the EIS can information on groundwater be located?

Response - Information on groundwater is located in Section 5.4 of the EIS.

The presentation indicates that a cutoff wall could be used to reduce the amount of water intrusion from the floodway into the aquifer. Why is there no commitment to construct a sub-surface cutoff wall?

Response – No commitment has been made to build the cutoff wall because if it is determined that widening the floodway channel will not create an entry point for floodway water to enter into the aquifer, than the subsurface cutoff wall would not be necessary.

It has been indicated that there will be no deepening of the floodway channel; however, the EIS shows areas of possible deepening starting at the inlet.

Response - In the EIS documents and at the public involvement events it was communicated that the ultimate goal would be to have no floodway channel deepening. However, a promise was not made that there would be no channel deepening. There will be some areas in the low flow channel where there will be channel deepening to ensure that there is a continuous slope of the low flow channel.

The RM of Springfield and Tache have concerns about possible recreational opportunities associated with the proposed Floodway Expansion Project. Specifically, the RMs are concerned about the provision of services such as fire and ambulance as a result of recreational activities taking place in the floodway.

Response - In March 2004, MFEA issued a call for expressions of interest to Manitobans to explore possible recreational opportunities associated with the Project. Submissions included hiking, jogging and biking trails, cultural and historic initiatives, and downhill & nordic ski facilities, to name a few. MFEA will be meeting with those organizations whose proposals were selected for further consideration. MFEA will consult with RMs potentially affected from any recreational opportunity before determining what activities would be permitted.

The EIS indicates that native grasses will be used to revegetate the floodway channel. The RM of Springfield is concerned about possible increase in fire frequency if grasses within the floodway channel are not cut on a frequent basis.

Response – The revegetation plan will be included in the supplemental filing. What is currently known is that the grasses within the floodway channel will be cut on a frequent basis so the hydraulic capacity of the floodway will not be compromised.

At previous rounds of public involvement for the Project open houses were the forum to discuss detailed aspects of the Project; however, during this round of public involvement open houses appear not to be the forum to discuss specific issues about the Project. Why was there a change to the open house format?

The purpose of Round 4 PIP is to facilitate where individuals can find information relevant to them in the EIS documents, and to explain how we arrived at our conclusions. Therefore it was felt that the open houses format with subject specialists available to answer specific questions was more appropriate. Furthermore, if anyone has any additional questions with respect to the documents, we encourage them to contact members of the Environmental Assessment Team.

#### 1.3.2.3 Stakeholders

#### **Confirmation Letter**



Suite 604-283 Portage Avenue Winnipeg, Manitoba

September 8, 2004

#### SAMPLE LETTER

Dear < NAME>:

#### RE: ENVIRONMENTAL IMPACT STATEMENT SEMINAR – CONFIRMATION

This letter confirms that a representative(s) from <ORGANIZATION> will be attending the Stakeholders and Funded CEC Participants Floodway Expansion Project Preliminary Engineering Studies and Environmental Impact Statement Seminar on Tuesday, September 14, 2004, from 1:00 p.m. to 4:30 p.m. The seminar will be held in Winnipeg, at the Winnipeg Winter Club (200 River Avenue).

This seminar is part of the Round 4 Public Involvement for the proposed Floodway Expansion Project. The purpose of the seminar is to provide an overview of the engineering and environmental assessment status to date, and to provide a roadmap on the EIS to help facilitate where to find topic specific information in the EIS documents. It will also be an opportunity to discuss initial comments and/or concerns about the reports.

The EIS documents are located electronically at:

http://www.gov.mb.ca/conservation/envapprovals/registries/redriverfloodway/eis/toc.html, and a copy of the EIS Executive Summary will be mailed to your organization in the near future.

If you have any questions about the seminar, please contact Brett McGurk at (204) 942-0654. We look forward to seeing you at the seminar.

Yours truly,

INTERGROUP CONSULTANTS LTD.

But In Il

Brett McGurk, MNRM Research Analyst

#### **Draft Meeting Notes Letter**



Suite 604-283 Portage Avenue Winnipog, Manitoba R38 265 tel: 604) 942-0654 fax: (206-943-3922 e-mail: intergroup/sistergroup.ca

October 20, 2004

#### SAMPLE LETTER

Dear < NAME>:

RE: DRAFT MEETING NOTES FROM THE SEPTEMBER 14, 2004, STAKEHOLDER SEMINAR IN WINNIPEG REGARDING THE PROPOSED RED RIVER FLOODWAY EXPANSION PROJECT

Please find enclosed for your review and comment draft meeting notes from the September 14, 2004, seminar in Winnipeg, Manitoba regarding the proposed Red River Floodway Expansion Project. Please provide any comments you might have by October 28, 2004. I can be reached at (204) 942-0654 or by email at <a href="mailto:bmcqurk@intergroup.ca">bmcqurk@intergroup.ca</a>.

Once the meeting notes have been finalized, they will be posted on the Environmental Assessment Team's web site (<a href="www.floodwayeia.com">www.floodwayeia.com</a>) and included in the supplemental filing. The Environmental Assessment Team's web site contains information on the Project and is updated regularly.

If you have any questions or comments about the Project or the public involvement process, beyond any meeting note changes, please do not hesitate to call Denis De Pape or John Osler of InterGroup Consultants, Ltd. at (204) 942-0654.

Yours truly,

INTERGROUP CONSULTANTS LTD.

But In Il

Brett McGurk Research Analyst

Enclosure

#### Final Meeting Notes Letter



Suite 604-283 Portage Avenue Winnipeg, Manitoba R3B 2B5 tel: (204) 942-0654 fax: (204) 943-3922 e-mail: intergroup@intergroup.ca

October 29, 2004

#### SAMPLE LETTER

Dear < NAME>:

#### RE: FINAL MEETING NOTES ON THE PROPOSED FLOODWAY EXPANSION PROJECT

Please find enclosed the finalized notes from the seminar held on September 14, 2004, in Winnipeg, Manitoba regarding the proposed Red River Floodway Expansion Project. The final version of the notes has been revised to reflect any comments that were received during the review process, and will be included in the supplemental filing and posted on the Environmental Assessment Team's web site (<a href="https://www.floodwayeia.com">www.floodwayeia.com</a>). The Environmental Assessment Team's web site contains information on the Project and is updated regularly.

If you have any questions or comments about the Project or the public involvement process, please do not hesitate to call Denis De Pape or John Osler of InterGroup Consultants, Ltd. at (204) 942-0654.

Yours truly,

INTERGROUP CONSULTANTS LTD.

But Will

Brett McGurk Research Analyst

Enclosure

**Invitation List** 

MR. JACK JONASSON

Coalition for Flood Protection North of the Floodway

MR. DON PEARSON

Selkirk and District Planning Board

MR. JIM STINSON

Selkirk, MB

MR. ANDY SZUKIEWICZ

Bird's Hill Park

**DR. ROB STEWART** 

North Ritchot Action Committee

MR. ROBERT DUERKSEN

768 Association Inc.

MR. FRANK WOYTOWICH

Red River Valley Group

MR. BOB STARR

Ritchot Concerned Citizen's Committee Inc.

MR. MARK MYROWICH

International Erosion Control Association

MR. DENNIS CUNNINGHAM

International Institute of Sustainable

Development

MR. DON ALEXANDER

Pembina Valley Conservation District

MR. HAROLD TAYLOR

Red River Basin Commission

MR. DON BELL MS BONNIE BELL

North Turnbull Drive Group

MR. JOHN SINCLAIR MR. MIKE OLCZYK

Natural Resources Institute University of Manitoba

MS ELIZABETH FLEMING

Provincial Council of Women of Manitoba

MR. DAVID DANYLUK

Save our Seine

MS GAILE WHELAN-ENNS

Manitoba Wildlands

MS LORNA HENDERICKSON

**Rivers West Coalition** 

MR. JAKE BUHLER

Cooks Creek Conservation District

#### Sign in Sheet

# STAKEHOLDERS AND FUNDED PARTICIPANTS ENVIRONMENTAL IMPACT STATEMENT SEMINAR REGARDING

#### THE PROPOSED FLOODWAY EXPANSION PROJECT

Tuesday, September 14, 2004 @ 1:00 p.m. Winnipeg Winter Club - Fireplace Room

Name (Please Print)

Brett McGort

Jim STINSON

Organization

Joseph Intobas

INFC.

## STAKEHOLDERS AND FUNDED PARTICIPANTS ENVIRONMENTAL IMPACT STATEMENT SEMINAR REGARDING

#### THE PROPOSED FLOODWAY EXPANSION PROJECT

Tuesday, September 14, 2004 @ 1:00 p.m. Winnipeg Winter Club - Fireplace Room

Name (Please Print)

MIKE OLCZYK

PLIZABETH FLEMING

Korn Sauses

MARK Myrowich

SANDOA MEKNIGHT

Rout Modlia

Brian Hart

Organization

RED RIVER BASIN COMMISSION

PCWM

Peut ,

IECA N.P.

PCWM.

KFEA

Manitoba Wildlands

#### Seminar Notes

#### Manitoba Floodway Expansion Project – Round 4 Stakeholders and Funded Participants Seminar - EIA

#### **Meeting Highlights**

#### Stakeholders and Funded Participants Seminar Winnipeg Winter Club – Winnipeg, Manitoba September 14, 2004

#### In Attendance

#### Moderator

D. Stewart

#### Resident of Selkirk

J. Stinson

#### For Cooks Creek Conservation District

J. Buhler

#### For Rivers West Coalition

L. Henderickson

#### For Birds Hill Park

A. Szukiewicz

#### For Infrastructure Canada

K. Grady

#### For Red River Basin Commission

M. Olczyk

#### For Provincial Council of Women of Manitoba

- E. Fleming
- L. Saunders
- S. McKnight

#### For International Erosion Control Association

M. Myrowich

#### For Manitoba Wildlands

B. Hart (arrived at 2:30 pm)

Stakeholders and Funded Participants Seminar – Round 4 September 14, 2004

1

#### For Environmental Assessment Team

- J. Osler TetrES/InterGroup
- D. Morgan TetrES/InterGroup
- B. McGurk TetrES/InterGroup

#### For KGS Group

R. Carson

#### For Manitoba Floodway Expansion Authority

- D. McNeil Vice-President Hydraulics
- J. Thomson Vice-President Transportation
- D. Peterson Manager of Environmental Services
- R. Modha Communications Manager
- D. Hurford Community and Government Relations

#### Purpose of Seminar

The seminar was requested by the Environmental Assessment Team and MFEA for the Floodway Expansion Project to:

- · Review the status of the EIA
- Facilitate where to find topic specific information within the EIS documents
- · Discuss initial comments and/or concerns about the reports

The meeting was one of a series of sessions being held with various segments of the public in areas affected by the proposed Floodway Expansion Project as part of Round 4 public involvement.

#### Meeting Process

MFEA representatives presented information on:

- The need for the Project
- · Floodway expansion benefits

Members of the Environmental Assessment Study Team then presented information about:

- Status of EIA
- Environmental Assessment approach
- · Public involvement process, including how the public has affected the Project
- Project description
- · Summary of Environmental Assessment findings
- Where to find topic specific information within the documents
- Monitoring and follow-up
- Next steps in the process

Stakeholders and Funded Participants Seminar – Round 4 September 14, 2004 Throughout and following the presentations, discussion took place in which:

- Attendees asked questions and offered perspectives on what had been presented
- Where appropriate, representatives of the Environmental Assessment Team and Manitoba Floodway Expansion Authority answered questions and assisted attendees in finding information within the EIS documents.

The following are highlights of the seminar and are intended to capture the key points that were raised and presented. They are not presented in the sequence in which they were raised at the meeting, nor are they a detailed or verbatim transcription of what was said.

#### Questions, Key Perspectives and Issues Identified by Council Representatives

#### Provincial Council of Women of Manitoba

The mayor of Winnipeg commented that there would be an effort to eliminate standing water in the city to reduce the amount of mosquito breeding habitat. Will this issue also be addressed by the project proponent through drainage?

Response – The drainage issue that MFEA looked at was in relation to drainage drop structures. A total of five drainage drop structures will be replaced, and improvements will be made within the ROW to accommodate increased design flows and future growth of local drainage systems.

Will the Project impact the City of Winnipeg aqueducts?

Response — The Branch aqueduct pipes will be realigned as a result of the Project. During construction one aqueduct will remain operational at all times. Further information on changes to the aqueduct can be located in Appendix D of the Engineering Reports.

#### Resident of Selkirk

What does slide 8 depict?

Response – Slide 8 shows the area flooded with a 700-year flood event with the existing floodway. With an expanded floodway, 99 per cent of the blue area (i.e., flooded area) would be eliminated.

Why in slide 34 does it note that all the original bridges will remain in service during construction, except for PTH 44? PTH 44 is an important transportation routes for the community, especially for emergency vehicles. It is important that the PTH 44 bridge remains in operation during construction.

Stakeholders and Funded Participants Seminar – Round 4 September 14, 2004 Response – No final decision has been made with respect to PTH 44 as of yet. If the new bridge could be located offline, than the original bridge would remain in service during construction. If the bridge needed to be located in its present location, than a detour or some alternate route would be necessary.

Will a decision on PTH 44 be made prior to the CEC hearing?

Response – The plan is to provide some indication about what will be happening with PTH 44 prior to the hearings.

I was informed that the EIS documents would be located at the public libraries throughout Manitoba. The Selkirk Public Library, for example, does not have the Engineering Reports. Why is a complete set of the documents not available at the Selkirk Public Library?

Response - Originally the plan was to have all documents in the Public registry throughout Manitoba; however, the large volume of documents did not allow for having complete sets of documents (i.e., EIS and engineering reports) at all locations. A decision was made to place only the EIS at the libraries, with the complete set of Engineering Reports at the public registry at 123 Main Street.

Action Item: MFEA will arrange for a CD-ROM containing the pre-design engineering reports or paper copies to be provided to the Selkirk Public Library.

Where in the documents are the known springs that could be a pathway to allow floodway water to enter into the aquifer.

Response - Appendix M of the Engineering Reports identifies the locations of the springs.

#### Birds Hill Park

Is it possible to move Duff Roblin Provincial Park to a more suitable location (e.g., Floodway Inlet or Floodway Outlet)? Birds Hill Park would like to develop working group with MFEA to discuss this issue.

Response — MFEA cannot unilaterally decide to move Duff Roblin Provincial Park; these discussions need to take place with the appropriate provincial departments. However, we encourage Birds Hill Park to discuss recreational opportunities within the floodway channel with Lorna Henderickson's organization, Rivers West.

#### International Erosion Control Association (IECA)

Why is the water color of the floodway different than the water quality of the Red River in Slide 33?

Response — There are a few possible reasons why the water color of the Red River and floodway are different:

Stakeholders and Funded Participants Seminar – Round 4 September 14, 2004

- The floodway water does not contain water from the Assiniboine River, which has different sediment and, therefore, causes the water colour to be different.
- The flow in the Floodway is low in the Floodway and is composed of a large percentage of inflow from local drainage structures, which release flow from local tributaries into the Floodway. These tributaries have only a small concentration of sediment and water will appear clearer due to this influence.

At the June 22, 2004, meeting members of the IECA commented that they would like to see the HEC 6 calculations. Where can the calculations be located within the EIS documents?

Response - The calculations are located within the Engineering Reports addressing channel design.

Where was the photograph in Slide 37 taken?

Response – The photograph is from a test excavation last summer near Grande Pointe. The objective was to try to determine how fast and effective excavation can take place with current machinery.

It was mentioned that \$6 million would be spent on erosion control at the floodway inlet and outlet. Would the money be used solely to protect the above structures from eroding?

Response - The \$6 million would be spent on erosion control for the channel during construction.

What methods will be used to protect the low flow channel during construction?

Response – Where necessary, there will be infilling with soil (type to be determined in final design), followed by geotextile overlay and then riprap.

Will there always be water within the low flow channel?

Response - There will be a base flow of about 3 cfs in the low flow channel.

The organization was disappointed that they did not get their question pertaining to the HEC 6 calculations answered fully at the session.

#### Response to Round 4 Questions:

Response to V. Rutherford:

#### From KGS - Acres - UMA

#### Entrance Plug at Floodway

The original design of the Floodway incorporated a weir at the channel entrance to serve several purposes:

- Minimize use of the Floodway during summer so as to also minimize the frequency of submergence
  of the channel vegetation that could lead to its eradication and resulting exposure of the channel bed
  to unpredictable erosion damage.
- Minimize the risk of entrance of large volumes of river ice into the Floodway during the spring prior to
  passage of the ice down-river through Winnipeg. The ice jamming potential at bridges or at the
  Floodway Outlet, where the channel narrows to about one sixth of the surface width of the Floodway
  Channel upstream, was feared as an uncertainty. It was recognized as a possible cause of channel
  blockage that could cause unpredictable rises in water level, and risk to the bridges.

The weir is about 200 m wide, has a crest elevation of approximately El 228.6 m (750 ft) and is about 2 m in height above the invert of the Floodway Channel downstream.

The same issues exist today as they did during the original planning in the 1960's. It is possible that some means of prevention of these problems could be devised at a cost to the project, if there were significant benefits to be achieved by eliminating the entrance weir. Figure 1 shows the rating curve of flow through the Floodway as a function of the water level at the Floodway entrance. It also demonstrates how the expanded Floodway would modify this, and further, how it would be changed if the entrance weir were removed in its entirety. This figure demonstrates two points:

- The improvement in flood passage without the entrance weir at upstream water levels that are approaching or exceed the top of the riverbanks at the Inlet would be virtually nil.
- The largest increase in flow that could be provided is approximately 120 m<sup>3</sup>/s (4,200 cfs), and would be at a water level of approximately 228.6 m (750 ft).

Combination of the modified Floodway rating curve (Figure 1 – no weir) with the known hydraulic characteristics of the Red River shows the following:

- With a water level at El 228.6 m (750 ft) and assuming the weir is in place, the river flow would typically be about 1100 m<sup>3</sup>/s (40,000 cfs), and would be at an incipient condition of overflowing the crest of the entrance weir.
- If a similar river flow were to occur and the weir did not exist, the drawdown effect of water entering
  the Floodway would be approximately 35 cm (14 inches) at the entrance to the Floodway, and would
  be a similar reduction in water level through most of Winnipeg.
- The reduction in water level would reduce to approximately 18 cm (7 inches) at St. Adolphe, and to 7 cm (3 inches) at Ste. Agathe. This is the largest improvement that could be expected.

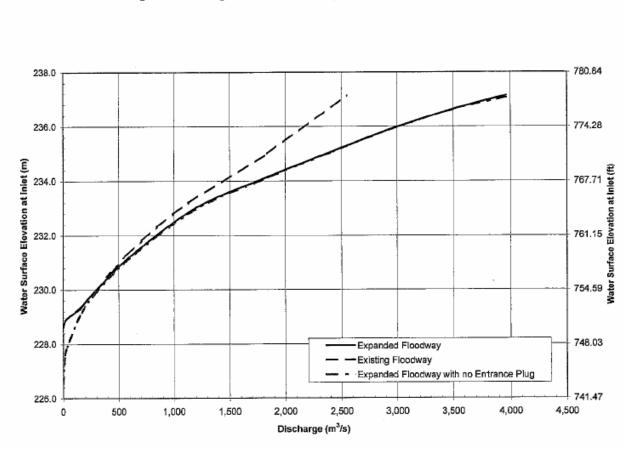


Figure 1 – Rating Curves of Floodway Channel at Floodway Entrance

- At flows that cause the river level to exceed El 230 m (754.5 ft), the elimination of the weir would have no measurable effect. This would be at river flows of about 1 600 m<sup>3</sup>/s (56,000 cfs), or greater.
- Similarly, at flows that would cause the river to reach only El 226.5 m (743 ft), the benefit would be zero, as no flow would enter the Floodway either with or without the entrance weir.

These reductions are all at a stage that is well below bank-full stage in the Red River, and the maximum reduction in water level of 35 cm (14 inches) would occur at a water level of about 4 m (12 ft) below the top of bank. Given the small water level reduction, and the fact that that reduction is achieved at a level that is well below bank-full stage upstream, it has no benefit and does not warrant the cost of removing the weir or replacing it with a costly structure to hold back ice while allowing flow into the floodway channel at less than 750 ASL. Just removing the plug will add exposure of the Floodway to the risks cited above.

#### <u>Seminar Notes Tracker – Round 4</u>

Status of Seminar Notes - Round Four

Date of Seminar	Seminar	Note taker	Internal Review			MFEA Review			Attendee Review - 1st draft			Post on	Final version	Post on	
			date sent	date rec.	changes made	date sent	date rec.	changes made	date sent for review	Notes Sent - contact person of each Org.	date rec comments including phone calls	changes made	intranet	sent to attendees	floodway EIA website
00 0 04	TAO 0	D	0 04	007		0	0.1.0		N1/A	TAG marshare	N/A	N/A		0	V
	TAC Seminar					Sep. 29		,	N/A	TAC members	IN/A			Sep. 29	Yes
13-Sep-04	RM Seminar	Brett - IG	Oct. 1	Oct. 8	yes	Oct. 13	Oct. 29	yes		City of Selkirk			yes	Nov. 8	Yes
									"	RM of Springfield		N/A		"	"
										RM of Ritchot		N/A		"	"
										RM of Macdonald		N/A		"	"
										RM of Tache		N/A		"	"
										Infrastructure Canada		N/A		"	"
14-Sep-04	Stakeholders	Brett - IG	Oct 13	Oct 18	yes	Oct. 13	Oct. 29	ves	Oct. 20	Resident of Selkirk		N/A	ves	Nov. 8	Yes
	Cerriiriai	Diett - 10	Oct. 15	OCI. 10	yes	OGI. 13	OGI. 23	yes		Cooks Creek Conservation District		N/A	"	"	"
										Rivers West Coalition		N/A	"	"	"
										Birds Hill Park		N/A	"	"	"
										Infrastructure Canada		N/A		"	"
										Red River Basin Commission		N/A	"	"	"
										International Erosion Control Association	Nov. 4	yes	"	"	"
										Manitoba Wildlands		N/A	"	"	"
										Provincial Council of Women of Manitoba		N/A		"	"

#### Action Items Tracker - Round 4

#### **Action Items from Seminars - Round Four**

Date of Seminar	Seminar	Note Taker	Action Item Request	Who is Responsible	Action Item Completed
08-Sep-04	TAC Seminar	Brett - IG	Federal Responsible Authorities would like a list of the topics that will be included in the supplemental filing	MFEA	Completed
13-Sep-04	RM Seminar	Brett - IG	John Osler will provide Valerie Rutherford with information on the inlet lip	EA Team	Completed
			Doug Peterson will send a copy of the EIS to the RMs of Macdonald and Tache	MFEA	Completed
			Randy Borsa and Doug McNeil will discuss how to provide the City of Selkirk with revised water elevation maps	MFEA	Completed
14-Sep-04	Stakeholders Seminar	Brett - IG	MFEA will arrange for a CD-ROM containing the pre-design engineering reports or paper copies to be provided to the Selkirk Public Library	MFEA	Completed

#### 1.3.2.4 Environmental Impact Statement Seminars

#### **Generic Presentation**

Proposed Red River Floodway
Expansion Project

Environmental Impact Statement Seminar Winnipeg Winter Club

September 14, 2004

Ex Company Company

www.floodwayeia.com

## Outline

- Meeting Objectives
- Background
  - Needs and Benefits of Project
- Environmental Review Process
- EIS Overview
  - Approach
  - Public Involvement
  - Assessments
  - Road Map and Linkage to Engineering Studies
- Next Steps..

Proposed Floodway Espansion Project

**Meeting Objectives** 

### Purpose -

- Provide an overview of the engineering and environmental assessment status to date
- Provide roadmap on the EIS
  - approach,
  - issues and
  - where to find information in the documentation
    - · Both EIS and links to the Engineering Studies
- Review next steps in environmental review process





## **Project Need**

- Existing Floodway opened in 1968 after catastrophic 1950 Flood damages
  - · To date, used more then twenty times
  - Avoided flood damages in excess of \$8 Billion
  - Avoided environmental impacts not estimated
- Floodway Expansion a major expansion of existing floodway protection system designed to divert flood waters around Winnipeg.



Proposed Floodway Espansion Project

www.floodwayeia.com

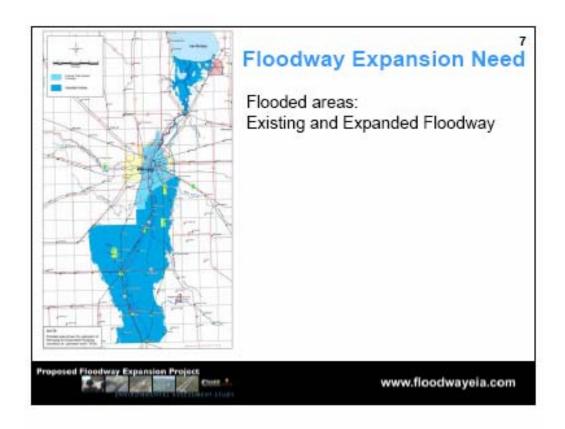
6

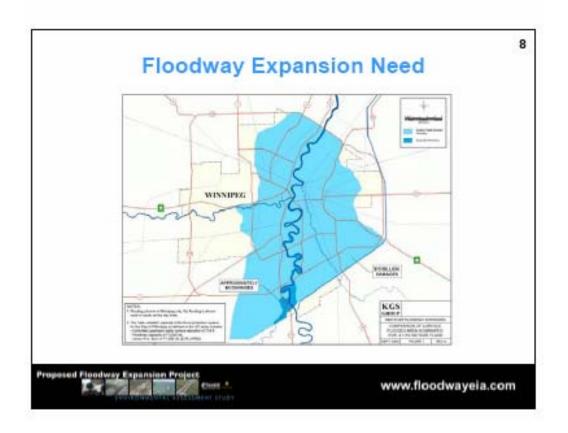
## Project Need..

- 1997 Flood almost exceeded existing Floodway capacity.
- Floodway Expansion will provide protection to a 1 in 700 year flood event
- Associated economic benefits to all Manitobans and Canadians from enhanced protection expected to yield net benefits of over \$900 million (2001 \$CDN).
- Design and environmental assessment has provided opportunities for contribution from public



Proposed Floodway Espansion Project









11

## Floodway Expansion Benefits

#### Flood Protection

- Project raises level of flood protection for approximately 500,000 residents of Winnipeg and significantly reduces potential damage to property.

  greater than \$10 Billion for 1 in 500 year event

  - as much as \$17 Billion for a 1 in 700 year event (1999 \$CDN)
- West Dyke raises level of protection for RM of Macdonald residents north of the Dyke.
- Protecting Winnipeg during a flood enables the hub of Manitoba's economy to continue to function. This benefits many Manitobans, including residents who live in the surrounding municipalities and work in Winnipeg.





www.floodwayeia.com

## 12 Floodway Expansion Benefits Construction Employment Will be the largest construction project in Southern Manitoba providing four years of construction employment employment to residents of Winnipeg and surrounding communities. Training and special measures to be adopted to facilitate employment of aboriginal people.





15

16

## Floodway Expansion Benefits

#### **Environmental Benefits**

 Floodway Expansion will help protect the environment downstream of Winnipeg during large flood events by minimizing likelihood of overland flooding and associated pollutant release within Winnipeg

#### Protection of Critical Infrastructure

- Protection of key health centres in Winnipeg
- Water treatment and supply facilities
- Emergency Response Coordination Centres



Proposed Floodway Expansion Project

www.floodwayeia.com

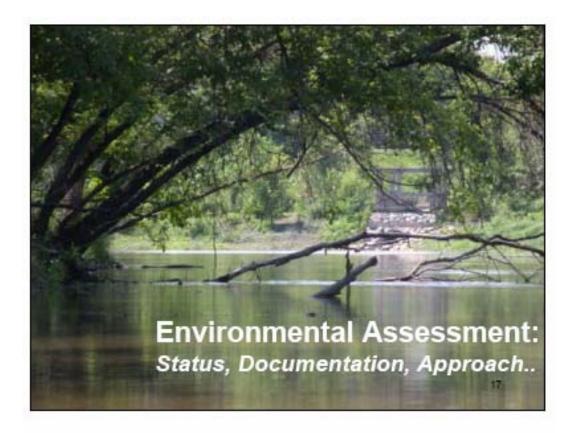
## Floodway Expansion Benefits..

#### Reuse of Excavated Earth

 opportunities will be made for reuse of earth excavated during construction



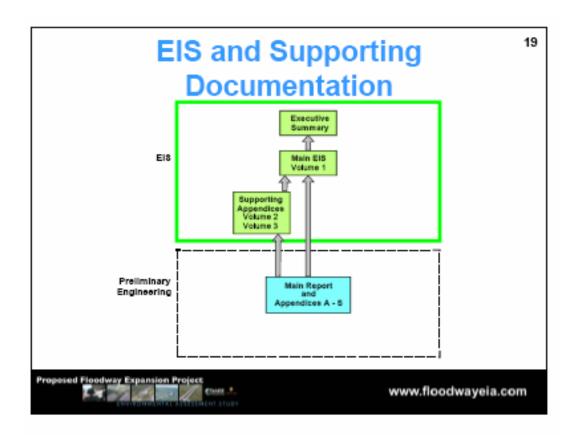
Proposed Floodway Expansion Project

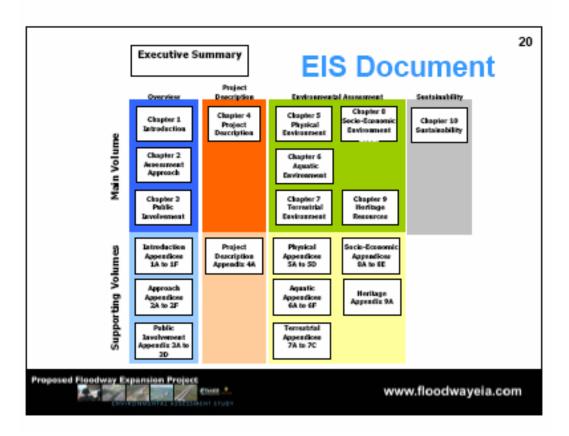


# **EIA Status**

- EIS submitted to regulators August 3, 2004
- · Regulatory Review process started
  - Public and TAC comments by October 12 ,2004
- · Some Supplemental filings
  - e.g. Vegetation Baseline Survey
- Round 4 Public Consultation
- Other MFEA-related activities
  - Definition of "Emergency" for summer operation
  - Compensation comparison
  - Recreational Development Process

Proposed Floodway Expansion Project





# **Regulatory Review Process**

- Before Project can be built, both federal and provincial regulatory requirements will need to be met
- July 28, 2003 Environment Act Proposal Form (EAPF) submitted
- August 2003 Draft Guidelines released
- February 5, 2004 Final Guidelines released after public comment
- Manitoba Minister of Conservation has determined that there will be public hearings by the Clean Environment Commission.
- Federal responsible authorities will prepare a Screening Report that will be made available for public review and comment before any final CEAA determination is made.





Proposed Floodway Expansion Project.

www.floodwayeia.com

22

# Approach to EIS Environmental Components

- For each of Chapters 5 through 9:
  - Approach and methodology: address scope issues and includes categories of assessment, sources of effects, overview of methods of approach;
  - Existing Environment: review of current and evolving future environment as affected by Existing Floodway.
  - Effects and Mitigation: Positive and adverse effects likely to results after consideration of proposed mitigation measures.
  - Residual Effects and Significance: nature and extent of residual effects after full implementation of proposed mitigation and rationale whether adverse residual effects are significant.
  - Monitoring and Follow-up: proposed monitoring and follow-up activities should Project proceed.

Proposed Floodway Expansion Project.

# **Assessment Approach**

Effects assessment focuses on effects of :

- Project Construction
- Project Operation-Inactive
- · Project Operation-Active
  - 1 in 100 years return flood period (similar to 1997 flood)
  - 1 in 120 years return flood period (larger than 1997 flood)
  - 1 in 225 years return flood period (approximate design capability of Existing Floodway)
  - 1 in 700 years return flood period (approximate design capability of Floodway Expansion)



www.floodwayeia.com

24

# **Cumulative Effects**

- Integral with all other elements of the EIS, without explicit distinction in the EIS. (Sect 2.2)
  - Included in consideration of existing environment, effects and mitigation
- Past and Current Projects and Activities (for example)
  - Existing Floodway
  - · Flood Response Management and Compensation
  - · Population growth and regional development
- Future Projects and Activities (for example)
  - · Summer Operation of Floodway Expansion
  - City of Winnipeg flood protection infrastructure improvements
  - Dredging

Proposed Floodway Expansion Project






# How Public has Affected the Project

Notable changes in project design and environmental assessment process include:

- Groundwater protection
- Mitigation fund
- PTH 15
- Land acquisition
- Recreation opportunities
- Springhill Ski Facility
- Re-use of excavated earth
- Involvement in design



Proposed Floodway Expansion Project







# Floodway Channel

- Expansion by deepening effectively eliminated.
  - Expansion by widening.
- Avoidance of deepening responds to concerns re: groundwater impacts
- Design goal is to ensure expanded Floodway Channel is no deeper than existing channel
- Overall excavation is reduced, less land requirements and less disposal piles



Proposed Floodway Expansion Project

www.floodwayeia.com

# **Inlet Control Structure**

- Inlet Structure tested and meets current design standards for design safety. Structure will withstand extreme floods
- Improvements include:
  - Enhanced erosion protection
  - Enhanced fire suppression systems
  - Installation of additional backup safety features



Proposed Floodway Espansion Project

www.floodwayeia.com

32

34

# **Outlet Structure Expansion**

- Increased width and other features to reduce velocities and dissipate energy in flows entering Red River
- Erosion protection improving existing rip rap and adding new rip rap along west bank of Red River
- Proposed new protection extends 1 kilometre beyond existing erosion protection



Proposed Floodway Espansion Project

www.floodwayeia.com

# **Channel Crossings**

- Highway Bridges
  - All 6 to be replaced. New spans raised and lengthened.
  - Original bridges remain in service during construction (except possibly PTH 44)
- Agricultural Drainage Drop Structures
  - 5 to be replaced
  - Improvements made within Floodway Right of Way to accommodate increased design flows and future growth of local drainage system



roposed Floodway Expansion Project

# West Dyke Extension and Enhancement

- West Dyke will be raised to increase freeboard
- Freeboard extended between 2 to 6 feet
  - Offers additional protection from wave action damage
- Dyke will be lengthened approximately 12 miles



Proposed Floodway Expansion Project

www.floodwayeia.com

# **Land Acquisition**

 Current amount needed for expanded Floodway Channel reduced from more than 1000 acres to under 500 acres



Proposed Floodway Expansion Project

www.floodwayeia.com

36

# **Construction Sequence**

- Construction to occur in at least four segments to minimize time spent in any given location
- Construction sequence will start at upstream end of Floodway Channel (near control structure) and progress downstream to Floodway Outlet



Proposed Floodway Expansion Project


www.floodwayeia.com

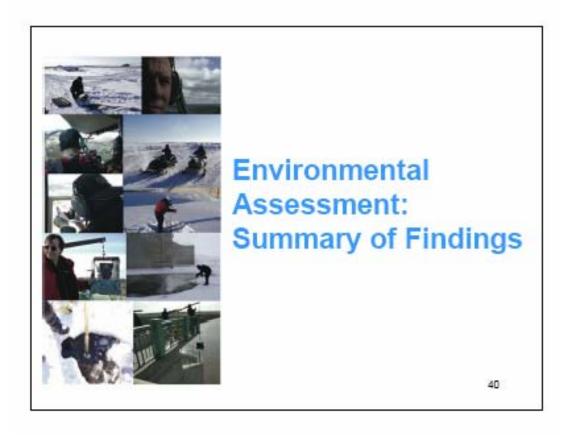
20

# **Ongoing Project Development**

- · Preliminary engineering design completed July 2004
- Ongoing work (surveying and EA Studies)
- Detailed design process (started July 2004)
- · Anticipated construction start (Summer, 2005)
- Anticipated construction completion (March, 2009)

Proposed Floodway Expansion Project



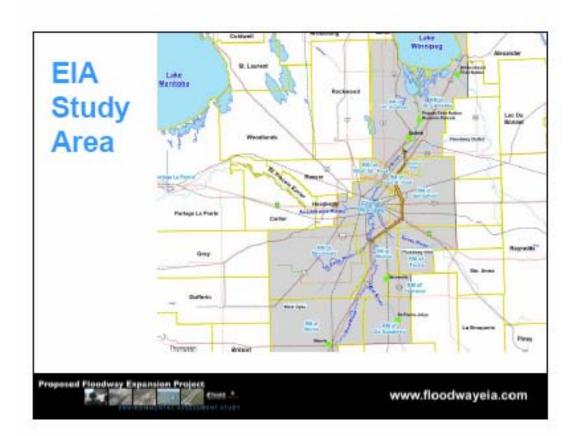


# Environmental Assessment Conclusion:

Project expected to create no significant residual adverse effects on biophysical environment or related socio-economic environment.


 Project design and/or mitigation activities will be implemented to avoid potential significant adverse effects

Proposed Floodway Expansion Project



# **Physical Environment**

- Water Regime
- Groundwater
- · Erosion and Sedimentation
- Drainage
- Ice Processes
- Climate, Air Quality and Noise
- Physiography, Geology and Soils





Proposed Floodway Espansion Project

www.floodwayeia.com

...

# Water Regime

# Issues Considered

- Existing operation in Spring and Summer
- •Effect of Project on Water Levels
  - Upstream (Morris)
  - Winnipeg
  - Downstream (to Netley)

# Location in EIS

Executive Summary Page 14-15

Main Volume

Sections 4.1,4.2, 5.3, 8.3, 8.4,8.5,8.6

Supporting Volumes

Appendix 5A,5B

Engineering Documents Main Report, Appendix B.L.H.

Proposed Floodway Expansion Project

# Water Regime Key Effects of Project:

- For floods less the 1 in 100 years no effect on Water levels other than about a 0.3 metre reduction in Winnipeq
- Major benefits in providing protection with Winnipeg for floods greater than 1 in 225 year event

Proposed Floodway Expansion Project

www.floodwayeia.com

46

# Water Regime.. Key Effects of Project:

- Upstream of the inlet control Structure water levels would be about 0.9 metres lower
- · Downstream effects are higher water levels for major floods
  - For floods between 1:100 and 1:225 years water levels would be 2 to 4 cm higher at Lockport
  - For a 1:700 year flood the water level would be 0.3 m higher at Lockport (with the banks) reducing to 0.13 m higher at Selkirk and 0.05 m at Breezy Point

Proposed Floodway Expansion Project

# Groundwater Levels

# Issues Considered

# Effects from:

- Dewatering at bridges
   aqueduct
- Channel widening and limited deepening
- Operation

## Location in EIS

# **Executive Summary**

Page 15-16

#### Main Volume

Sections 4.3, 5.4, 8.5, 8.6

# Supporting Volumes

Appendix 5C

# Engineering Documents

Appendix B,M,N,Q,R,S

Proposed Floodway Expansion Project

www.floodwayeia.com

10

# Groundwater Quality

# Issues Considered

- Contamination during construction
- Saline- freshwater interface
- Surface water intrusion during operation

# Location in EIS

# Executive Summary Page 15

\_

# Main Volume

Sections 4.3, 5.4, 8.5, 8.6

# Supporting Volumes

Appendix 5C

# Engineering Documents

Appendix B,M,N,P,Q,R,S

Proposed Floodway Expansion Project

# Ground Water Key Effects of the Project:

- Predominantly widening with selected area of 0.6 metres
  - Groundwater levels changes would not be noticeable outside the RoW
  - Potential for 0.6 m effect at Row at Bird Hills can be mitigated, if required, by a cut-off wall therefore should be no noticeable effect at RoW

Proposed Floodway Expansion Project

www.floodwayeia.com

50

# Ground Water.. Key Effects of the Project:

- EPPs will be used to protect GW during construction
- Existing zone of infiltration will widen however no additional vertical intrusion expected

Proposed Floodway Espansion Project

# **Erosion and Sedimentation**

## Issues Considered

 Erosion and Sedimentation effects from construction of Channel and Outlet

Spring floods and rainfall events

- Effects on Red River and Lake Winnipeg
- •Additional erosion control at Outlet and Inlet Control Structure

## Location in EIS

Executive Summary Page 16-17

Main Volume Sections 4.3, 4.5, 5.5

Engineering Documents Main Report (8.4) Appendix B,C,D,L,G,K,O



www.floodwayeia.com

52

# Erosion and Sedimentation Key Effects of Project:

- Extensive Erosion Control Plans for Construction of Outlet Structure and Floodway Channel will mitigate any potential effects of sediment from erosion on the Red River
  - Even without mitigation, simulation has shown sediment increase with the Red River would be within natural variation

Proposed Floodway Expansion Project

# Erosion and Sedimentation.. Key Effects of Project:

 Improved erosion control is being provide in the low flow channel and the upstream and downstream embankments of the Inlet Control Structure as well as 1 km downstream of the Outlet Control Structure

Proposed Floodway Expansion Project

www.floodwayeia.com

54

# **Drainage**

# Issues Considered

- Summary of replacement and improvement made to drainage structures within Floodway Right-of-way
- Modification of Drains through and Adjacent to West Dyke
- Modification to Seine River Syphon

# Location in EIS

Executive Summary Page 17

Main Volume Sections 4.9, 5.6, 8.5

Engineering Documents Main Report (6.8,6.9) Appendix D

Proposed Floodway Expansion Project

# **Ice Processes**

# Issues Considered

 History of ice jamming downstream of Floodway Outlet

 Effects of Existing Floodway and Project on travel times through Floodway and River

## Location in EIS

Executive Summary Page 17

Main Volume Sections 5.7

Engineering Documents Main Report (8.3) Appendix L

Proposed Floodway Expansion Project

www.floodwayeia.com

56

# Climate, Air and Noise

# Issues Considered

 Effects on Climate and Effects of Climate Change on Project

 Construction effects on Noise and Air Quality

## Location in EIS

Executive Summary Page 17-18

Main Volume Sections 5.8

Proposed Floodway Expansion Project

# Physiography, Geology & Soils

# Issues Considered

 Changes to physiography: foot print, spoil berms etc

 Effects on Gypsum Rosette collection.

# Location in EIS

Executive Summary Page 18

Main Volume Sections 4.3,5.9

Supporting Volumes Appendix 4A

Engineering Documents Main Report, Appendix B

Proposed Floodway Expansion Project

www.floodwayeia.com

# Aquatic & Terrestrial Environment

- Surface Water Quality
- Aquatic Habitat
- Lower Trophic Level and Aquatic Invertebrates
- Fish and Clam Populations
- · Terrestrial Vegetation
- Wildlife, Wildlife Habitat and Communities
- Species at Risk
- Manitoba Protected Area Initiative



Proposed Floodway Expansion Project

# **Surface Water Quality**

# Issues Considered

 Effects on Water Quality from herbicide and fertilizer use in revegetation of Floodway Channel

 Sediment covered in Physical Environment

 Effects on Methyl Mercury and contamination during construction considered

#### Location in EIS

Executive Summary Page 19

Main Volume Sections 4.3,6.3

Supporting Volumes Appendix 6A

Engineering Documents Appendix B

Proposed Floodway Expansion Project

www.floodwayeia.com

60

# Aquatic Habitat Lower Trophic Level and Aquatic Invertebrates Fish and Clam Populations

## Issues Considered

- \*Effects of Construction of Expanded floodway Channel and Outlet Control Structure
- Effects of re-grading of low flow channel
- Effects of additional Erosion Control in River and Floodway Channel

#### Location in EIS

Executive Summary Page 19-20

Main Volume Sections 4.3,4.5,6.4,6.5,6.6,6.7

Supporting Volumes Appendix 6B,6C,6D,6E,6F

Engineering Documents Appendix B,D

Proposed Floodway Expansion Project

Core Core Core Assessment Stock

# Aquatic Environment Key Effects of Project:

- Current over-wintering of fish, which results in fish kills in the Existing Floodway Channel will be discouraged by proposed low flow channel design
- Erosion control in some area of Red River may results in alteration of Fish Habitat
  - It is anticipated that DFO will require habitat compensation

Proposed Floodway Expansion Project

www.floodwayeia.com

62

# Terrestrial Vegetation Wildlife, Wild Life Habitat and Communities Species at Risk Manitoba Protected Area Initiative

# Issues Considered

- Effects of construction on Floodway Channel, West Dyke and Outlet Control Structure
- •Effects re-vegetation and maintenance of the Floodway Channel

#### Location in EIS

Executive Summary Page 21 Main Volume Sections 4.3,4.5,4.11 7.3,7.4,7.5,7.6

Supporting Volumes Appendix 7A,7B,7C

Engineering Documents Appendix B,D,F

Proposed Floodway Expansion Project

# Terrestrial Environment Key Effects of Project:

- Channel Construction will cause short term disruption, however the re-vegetation plan will result in a more diverse and flood-tolerant plant community that generally improves habitat in the long term
- Clearing of willows for construction and maintenance will occur from September to April
  - i.e outside breeding bird nesting season
- No species at risk or their habitat were encountered during site investigation in 2004 or from other information collected

Proposed Floodway Expansion Project

www.floodwayeia.com

G4

# Socio-Economic Environment

- Resource Use
- Economy
- Infrastructure and Services
- Personal, Family and Community Life
- Heritage Resources

Proposed Floodway Expansion Project

# Resource Use

## Issues Considered

- Commercial agricultural activity
- Residential land use
  - property values
- Aboriginal land and traditional resource use

# Location in EIS

#### Executive Summary

Page 22

#### Main Volume

Section 8.3

## Supporting Volumes

Appendix 8B

Proposed Floodway Expansion Project

www.floodwayeia.com

66

# Resource Use Key Effects of the Project

- Commercial agriculture and residential land use temporary disrupted during construction
  - traffic flow and construction inconvenience
  - suspension of having/cropping leases
- Higher downstream water levels (less than 0.3m) expected to have minor effect on commercial resource use
- No discernible effect on property values as a result of changes in flood risk expected.
- Water levels on lands currently held by Peguis First Nation during flood events expected to be small (approx. 0.1 metres) and rare and not result in discernable change in land or resource use.

Proposed Floodway Expansion Project

# **Economy**

## Issues Considered

- Employment and labour force
- Business and industry
- · Business participation
- Effect on provincial and national GDP and government revenues

# Location in EIS

## Executive Summary

Page 23

#### Main Volume

Section 8.4

#### Supporting Volumes

Appendix 8C

## **Engineering Documents**

Main Report (10.1,11)

Proposed Floodway Expansion Project

www.floodwayeia.com

68

# Infrastructure and Services

# Issues Considered

- Transportation and roads
- Water supply
- Utilities
- Emergency services
- Other community services
  - Health Centres

# Location in EIS

#### Executive Summary

Page 23

#### Main Volume

Sections 4.6, 5.4, 8.5

## Supporting Volumes

Appendix 5C, 8D

## Engineering Documents

 Main Report, Appendix A,B,M,N,Q,R,S

Proposed Floodway Expansion Project

# Infrastructure & Services

Key Effects of the Project

Transportation – increased traffic on alternative routes and increased travel times during construction are expected to be minor and positive residual effects during operation phase expected to be minor.

· Police, Fire and Emergency Services

Water supply - potential adverse effects due to construction dewatering are short term and not discernible following mitigation. Any potential effects due to channel deepening during operation phase will be mitigated.

Construction phase unlikely to interrupt utility services

Proposed Floodway Expansion Project

www.floodwayeia.com

70

# Personal Family & Community Life

## Issues Considered

- Population and demographics
- Recreation and travel
- Aesthetics
- Health status and issues
- Way of life
- Culture and spirituality
- Community cohesion and organization

# Location in EIS

#### **Executive Summary**

Page 24

#### Main Volume

 Sections 4.3,5.3,5.4, 8.3,8.5,8.6

## Supporting Volumes

Appendix 8E

## **Engineering Documents**

Main Report, Appendix A

Proposed Floodway Expansion Project

# Personal Family and Community Life Key Effects of the Project

- Increased flood protection for people living/working (and having links) to Winnipeg from effects of flooding
  - · Manitoba economy, services, way of life
- Adverse effects via biophysical pathways to remainder of Study Region expected to be limited to short-term effects (construction) and rare flood events (greater than 1997 event).
- Recreation activities along Floodway Channel may be disrupted for a short period of time during construction.
   During operations, positive residual may result from development of additional recreational opportunities.

Proposed Floodway Expansion Project

www.floodwayeia.com

72

# **Heritage Resources**

## Issues Considered

- · Construction activities
- Floodway Village heritage site

# Location in EIS

#### **Executive Summary**

Page 27

#### Main Volume

Chapter 9, Section 8.6

#### Supporting Volumes

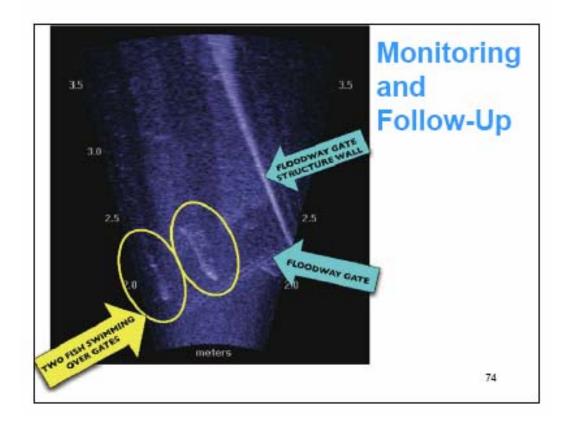
Appendix 9A

#### Engineering Documents

Appendix A,B,C,D,E

Proposed Floodway Expansion Project






# Monitoring and Follow-up

- An Environmental Protection Plan for each Project component will be developed before construction starts.
- This plan will outline a committed program of environmental protection and monitoring.
  - Provide additional information to refine Project plans prior to construction.
  - Ensure compliance with environmental protection measures.
  - Assess the effectiveness of mitigation and enhancement measures.
  - Provide timely information to assist in management of effects, particularly in cases where actual effects are uncertain.
  - Confirm actual effects, including any unexpected effects.

Proposed Floodway Expansion Project





#### 1.3.3 Newsletters

Newsletters were prepared by the Environmental Assessment Study Team and MFEA for Round 4 public involvement. The Environmental Assessment Study Team and MFEA's newsletters were available at the public involvement events held during Round 4 public involvement. Furthermore, MFEA's newsletter was mailed out to 29,600 residents throughout the Red River Valley. A list of postal codes and the number of newsletters mailed in various locations is as follows:

**Table 1.3-3 MFEA Newsletter Distribution** 

Town/Community	Postal Code	Newsletters Distributed
	ROG OCO	53
Aubigny RPO		
Brunkild PO	ROG 0E0	62
Dugald PO	ROE OKO	1,625
East Selkirk PO	ROE OMO	688
Emerson PO	ROA OLO	319
Lorette PO	ROA 0Y0	1,142
Macdonald PO	R0H 0S0	34
Morris PO	ROG 1KO	716
Niverville PO	ROA 1EO	772
Oakbank RPO	ROE 1J0	1,009
Peguis RPO	ROC 3J0	370
Roseau River PO	ROA 1PO	57
Sanford	ROG 2J0	280
Selkirk Stn Main	R1A 1T0	3,882
Selkirk Stn Main	R1A 1T0	2,675
St. Adolphe Stn Main	R5A 1A0	617
St. Jean Baptiste PO	ROG 2B0	182
St. Pierre Joylys PO	ROA 1VO	475
Ste. Agathe PO	ROG 1YO	118
Winnipeg LCD T	R2G 1L0	2,580
Winnipeg LCD Q	R3N 0G0	1,204
Winnipeg Stn St. Vital	R2M 0A0	8,154
Winnipeg Stn St. Vital	R2M 0A0	2,586
TOTAL		29,600

Environmental Assessment Status Update Newsletter (August 2004)

# Proposed Floodway Expansion Project ENVIRONMENTAL IMPACT ASSESSMENT STUDY

#### Introduction

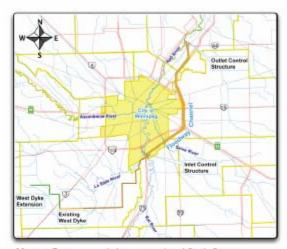
The Manitoba Floodway Expansion Authority (MFEA) has submitted documentation for the proposed Red River Floodway Expansion Project with federal and provincial regulators. This newsletter and other activities associated with ongoing public consultation and involvement are intended to help inform the public about this submission.

The Red River Floodway Expansion Project (the Floodway Expansion or the Project) involves a major expansion of the Existing Floodway protection system designed to divert flood waters around the City of Winnipeg. The Project will expand the existing flood diversion hydraulic capacity, generally by widening the Floodway Channel and modifying associated bridges and other infrastructure.

Funding for the Project's development is being provided by both Manitoba and Canada. The proposed Floodway Expansion Project will increase flood protection for people, mainly in the City of Winnipeg, against very infrequent catastrophic events. While the risk of these events occurring is low, their consequences are substantial. The Floodway Expansion will increase Winnipeg's reliable security against floods up to a magnitude of 1 in 700 years. An estimated 450,000 residents would otherwise be flooded during such events. This increased level of protection from the Floodway Expansion will provide economic benefits to all Manitobans and Canadians, whose value is



Above: The Floodway Channel in operation during Spring flooding in 2004.



Above: Environmental Assessment Local Study Region.

estimated to be over \$900 million (\$CDN-2001). The Environmental Impact Statement for the Floodway Expansion project was developed from January to July 2004 in accordance with the EIS Guidelines issued in February 2004 by provincial and federal regulators. During this time, three rounds of public consultation related to the Project and the EIS took place, including the most recent round in May and June to review and discuss the initial EIS findings.

The Floodway Expansion EIS was submitted in early August for public and regulatory review. Preliminary engineering design for the Project was also submitted to the public registry as reference material to the EIS. Before any construction activities can be undertaken, provincial and federal regulatory approvals are needed. The licensing process includes public and regulatory review of the EIS, supplementary filing of deficiencies identified in the review and Clean Environment Commission hearings.

Further information on the Project and the conclusions from the EIS are summarized in the Executive Summary and described in Volume 1 of the EIS. An overview of the submission documents, including preliminary engineering design, is provided in this newsletter.

August, 2004

For further information, please visit www.floodwayeia.com



# **Proposed Floodway Expansion Project**

**ENVIRONMENTAL IMPACT ASSESSMENT STUDY** 

August, 2004 Update

#### Environmental Impact Documents Available Now

The EIS report can be viewed at Manitoba Conservation's public registries at the following locations:

- Conservation and Environment Library, Main Floor, 123 Main St., Winnipeg
- St. James-Assiniboia Public Library, 1910 Portage Ave.,
   Winnipeg
- Legislative Library, 200 Vaughan St., Winnipeg
- Manitoba Eco-Network, 2nd Floor, 70 Albert St., Winnipeg
- Selkirk and St. Andrews Regional Library, 303 Main St., Selkirk
- •Jake Epp Public Library, 255 Elmdale St., Steinbach

As well, the EIS report has been distributed to the Rural Municipalities of Selkirk, East St. Paul, Springfield, Ritchot and St. Clements.

A complete set of preliminary engineering design reports can be viewed at the Conservation and Environment Library, Main Floor, 123 Main St., Winnipeg.

The entire EIS submission can be seen on Manitoba Conservations' public registry website at: www.gov.mb.ca/conservation/envapprovals/registries.

The preliminary engineering design reports can be seen on the MFEA website (www.floodwayauthority.mb.ca).









## Environmental Assessment and Engineering Documentation

On August 3, 2004, MFEA submitted to Manitoba Conservation the Proposed Floodway Expansion Project Environmental Impact Statement. This report describes the anticipated effects of the Project on the physical and biological environment, as well as on people and identifies methods to reduce adverse effects and improve positive effects. In addition to considering existing projects like the Existing Floodway, cumulative effects also considered potential effects of the Project in combination with other existing and planned projects. An Executive Summary of the EIS was included in the report. This Executive Summary highlights results of the Environmental Impact Assessment for the Proposed Red River Floodway Expansion Project. Further detail is available in the Environmental Impact Statement (EIS) for the Project and supporting appendices:

- Volume 1 Proposed Red River Floodway Expansion Project Environmental Impact Statement
- Volume 2 Technical Appendices
- Volume 3 Public Consultation and Involvement Appendix

Continued next page\_

August, 2004 Update

For further information, please visit: www.floodwayela.com



# Proposed Floodway Expansion Project

ENVIRONMENTAL IMPACT ASSESSMENT STUDY

August, 2004 Update

#### Filing of Environmental and Engineering Documents

On August 3, 2004, MFEA submitted the Proposed Floodway Expansion Project Environmental Impact Assessment to Manitoba Conservation. Along with the EIS, MFEA submitted the preliminary engineering design report to Manitoba Conservation for distribution to the Main Public Registry at 123 Main Street. This report contains the documentation of the work undertaken to date on the engineering design of the Project and supported the assessment of potential environmental effects contained in the EIS. The engineering documentation consists of the main report volume that highlights the findings and preliminary designs for each of the Project components and detailed descriptions of the work undertaken contained in the appendices volumes.

An overview of the reports submitted to Manitoba Conservation is provided in the graphic below.

#### Environmental Assessment Documents

#### **EXECUTIVE SUMMARY**

# Environmental Impact Statement

Assessment Approach
Public Involvement
Project Description
Physical Environment
Aquatic Environment
Terrestrial Environment
Socio-Economic Environment
Heritage Resources
Sustalnability

#### SUPPORTING DOCUMENTS

Assessment Practitioners Guides Public Involvement Process Documentation Channel Excavation Drawings Red River Peak Flows Water Level Elevations- Pre and Post Expansion Groundwater and Well Investigations Baseline Air Quality Data Surface Water Quality Data Potential Fertilizer / Herbicide Loadings Aquatic Species Lists Aquatic Habitat Effects on Aquatic Communities Terrestrial Species Lists Plant Field Studies Reports Wildlife Field Studies Key Person Interview Guides Resource Usage Economy Infrastructure and Services Personal and Community Life Heritage Resources Impact Assessment

#### Preliminary Engineering Documents

#### **EXECUTIVE SUMMARY**

#### **Preliminary Engineering Report**

Overview of Floodway Expansion
Project Definition
Basis of Preliminary Design
Floodway Expansion Components
Dam Safety Considerations
Preliminary Engineering Input to
Environmental Process
Recreational Developments
Cost Estimation
Recommendations

#### SUPPORTING DOCUMENTS

Bridges and Transportation Pre-Design. Floodway Channel Pre-Design Inlet Control Structure Pre-Design Outlet, Local Drainage Structures and Syphons Pre-Design Utilities Crossings Pre-Design West Dyke Surveys, Field Investigations and Pre-Design Site Investigations for Floodway Channel Investigations of Enlargement of East Embankment Gaps Site Investigations for Floodway Bridges Test Excavations Environmental Baseline Studies Groundwater Investigations Regional Groundwater Modelling Compilation of Floodway Site Investigations Surface Water Intrusion Modelling Potential Groundwater Impacts for Channel Groundwater Investigations of Floodway Area Groundwater Modelling of Floodway Area

August, 2004 Update

For further information, please visit: www.floodwayeia.com



# Proposed Floodway Expansion Project

ENVIRONMENTAL IMPACT ASSESSMENT STUDY

August, 2004 Update

#### The Next Steps in the Process..

The next steps in the Floodway Expansion Project include:

- •The Manitoba Government has placed the EIS submission on the public registry for an initial 60 day public review period. Persons who wish to provide comments on the EIS should contact Manitoba Conservation in writing no later than October 12, 2004. Comments can be submitted in writing to Mr. Bruce Webb at Manitoba Conservation, Suite 160, 123 Main St. Winnipeg Manitoba R3C 1A5 (tel: (204) 945-7021); or by email at <a href="mailto-bwebb@gov.mb.ca">bwebb@gov.mb.ca</a>.
- The Manitoba Floodway Expansion Authority (MFEA) will hold a fourth round of consultations in September with municipal officials, aboriginal organizations, regulators, and other key stakeholders and the public.
- Following consideration of all submissions, Manitoba Conservation will provide comments, questions and deficiencies to MFEA. MFEA will file necessary supplemental information requested by Manitoba Conservation.
- •Following submission of this additional information, the Clean Environment Commission will hold public hearings. The timing and format for the CEC public process is expected to be known in the coming months. Terms of reference for this hearing have been provided to the CEC by the Minister of Conservation (see CEC website at www.cecmanitoba.ca).
- After the Hearings, the CEC will provide a report to the Minister of Conservation. The federal Screening Report will also be provided for public comment during this interval. Both Ministers will then make licensing determinations.
- Licensing authorizations are anticipated in the late Spring of 2005. Pending environmental approval, construction is targeted to begin in the Summer of 2005.







#### How To Contact Us..

Further information about the proposed Floodway Expansion Project can be found at the following websites:

- Environmental Impact Assessment website: www.floodwayeia.com
- Manitoba Floodway Expansion Authority website: www.floodwayauthority.mb.ca
- Manitoba Conservation public registry website:

www.gov.mb.ca/conservation/envapprovals/registries/redriverfloodway

For further information about the Environmental Impact Assessment, and to provide concerns related to the Environmental Impact Assessment or Project, please contact John Osler of the Environmental Assessment Study Team at 204-942-0654.

August, 2004 Update

For further information, please visit: www.floodwayeia.com



Manitoba Floodway Expansion Authority Newsletter (Fall 2004)

French Version (also published)

# Manitoba Floodway Expansion Authority

More capacity. More opportunities. - FALL 2004

# Message from CEO - "We are Listening..."

n 1997, the Red River Floodway came within inches of its limit during the Flood of the Century. The Red River Floodway Expansion project will increase the capacity of the floodway and improve flood protection.

Over the past 8 months, the Manitoba Floodway Expansion Authority has been listening to Manitobans about this important project. Throughout our public consultation process, we have asked for your ideas, invited your questions and encouraged your participation.

Since January, 2004, the authority has sponsored 13 open houses and has consulted extensively with local municipal governments.

We have invited grassroots organizations to provide input on a wide variety of issues, from groundwater quality and drainage to recreation and economic opportunities. The result is an improved project design that is sensitive to local concerns and protects the environment. As the project proceeds, we will continue to consult with you and provide the most up-to-date information available about this historic project, including another round of public consultation this fall. To assist us, we have established a website at www.floodwayauthority.mb.ca and a toll-free line for rural residents at 1-866-355-6355.

This newsletter provides you with a list of the most frequently asked questions we have received from the public. We hope that these questions and answers will provide a greater understanding of the project.

Thank you for your ongoing interest and input into one of the most important infrastructure projects in Manitoba's history.

Ernic Gilrov

# IMPROVEMENTS TO FLOODWAY PROJECT ANNOUNCED

Groundwater Protected, Drainage Improved, Land Acquisition Requirements
Reduced, and Bridges to be Replaced

Since the beginning of the public consultation process, the authority has heard a number of concerns from residents regarding a variety of issues including groundwater protection, drainage, land acquisition and transportation.

To address these concerns, the authority has announced significant improvements to the project:

- Protecting Our Groundwater The authority has scaled back plans to deepen the floodway channel from up to six feet to no more than two feet.
- Improving Drainage Capacity The authority will maintain or increase drainage capacity for all rural drainage structures on the floodway and associated drainage channels within the floodway right of way.
- Reducing Land Acquisition Requirements The authority has scaled back plans to acquire land for channel widening from 1,000 additional acres (405 hectares) to a maximum of 500 acres (202 hectares).
- Improving Transportation Links A four lane crossing is being planned for PTH 15 to meet increased traffic flows in the future. The following six highway bridges that cross the floodway will also be replaced with upgraded structures as part of the expansion:
- . St. Mary's Road, PR 200
- PTH 59 south
- . Trans Canada Highway East
- PTH 15
- PTH 59 north
- PTH 44

Manitoba Floodway Expansion Authority 200-155 Cariton Street Winnipeg MB R3C 3H8 204-945-4900 Toll-free: 1-866-356-6355 www.floodwayauthority.mb.ca


# Frequently **Asked Questions**

### 1. Why are we expanding the floodway?

The floodway is an important part of Manitoba's economic infrastructure. It was built between 1962 and 1968 at a cost of \$63 million. Since that time, the floodway has saved Manitobans more than \$8 billion in flood losses, not to mention the environmental and social devastation that would have occurred.

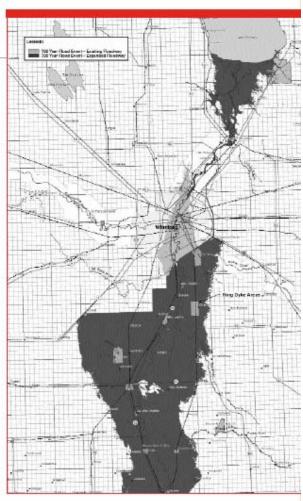
In 1997, the Red River Floodway came within inches of its limit during the Flood of the Century. In the aftermath, residents rightfully called for an increased level of flood protection.

Although significant, the 1997 flood was dwarfed by the flood of 1826, which was 40 per cent larger -Manitoba's largest recorded flood. It is estimated that a repeat of that 1826 flood today would cause \$5 billion in damage and an even larger 1 in 700 year flood would cause in excess of \$10 billion in damages to the Manitoba economy. The new, expanded floodway will provide protection against a 1 in 700 year flood and would protect 450,000 Manitoba residents who otherwise would be flooded during a 700 year flood.



2. After the floodway is expanded, how high would the water be at my house if the 1997 flood rates were repeated?

An expanded floodway would significantly increase the level of flood protection for Winnipeg and a number of communities in southern Manitoba. The vast majority of residents of the Red River Basin would see lower water levels and increased flood protection with a repeat of the 1997 flood. Water levels south of Ste. Agathe would not be affected by the floodway expansion. North of Winnipeg, on a stretch of the Red



Without an expanded floodway, many areas within Winnipeg and approximately 450,000 residents would be flooded in the event of a 700 year flood event

River from Lockport to Breezy Point, peak water levels would increase on average of 150 millimetres (six inches) but would not cause any additional flooding. Residents in this area would continue to be better protected during a 1 in 700 year flood because water levels would still be considerably lower than without the major flood protection works.

### 3. How will this project affect me?

The expansion project will improve the quality of life for all Manitobans and will have a long-lasting benefit for the province. It will provide increased flood security, create thousands of direct and indirect jobs, protect the environment and provide residents with an opportunity to help shape the future of their communities. For young people, the construction of the expanded floodway will provide employment and training opportunites, not to mention improve flood protection of their future home, business or place of work.

In particular, this project will affect you, your friends or family, if you or they:

- · live or work close to the Red River or floodway
- · work in the construction or engineering industry
- · own a business that has been or could be disrupted by a major flood
- · are trying to attract investment or establish a business in Manitoba
- · use the floodway for recreation purposes

### 4. What does the floodway expansion project include?

Work on the floodway expansion project includes:

- · pre-design and engineering work
- · channel widening
- · reconstructed outlet control structure north of
- · improvements to current inlet structure south of Winnipeg
- upgrading a dozen bridge crossings
- · expansion of the west dike south of Winnipeg

Since 2003, Canada and Manitoba have announced \$240 million to begin work on the project. The federal government has recognized the Red River Floodway as a national infrastructure priority.

#### 5. Have flood protection alternatives to the floodway expansion been considered, in particular pumping stations along the Red River and water retention south of Winnipeg?


Yes. The International Joint Commission studied a number of different options for flood protection in the Red River Basin, including water retention south of Winnipeg and flood pumping stations. After reviewing all the facts and options, the expansion of the current floodway was chosen by the federal and provincial governments as the most cost-effective and viable flood protection option.

#### 6. What benefits can rural Manitobans expect from this project?

The expanded floodway will protect against a 1 in 700 year flood which, if occurred today, would result in excess of \$10 billion in damages to Manitoba's economy. Furthermore, in the event of another Flood of the Century, many rural communities would have increased levels of flood protection to complement the \$110 million invested in rural flood protection measures by Canada and Manitoba since the 1997 Flood of the Century.

The authority is committed to ensuring that the floodway expansion project addresses local concerns. For example, in addition to improving flood protection, the authority is committed to the following rural priorities:

- · ensuring rural residents have a voice as the project proceeds
- protecting groundwater supplies
- · mitigating riverbank erosion
- · improving drainage along the floodway right of way
- reducing land acquisition
- providing local employment and training opportunities resulting from construction
- improving local transportation infrastructure, such as
- providing opportunities for the reuse of excavated earth
- providing local recreation and economic development



Rail & highway bridge upgrades



### 7. How will floodway expansion protect the environment in the event of a major flood?

Without the expansion, it is estimated that an 1826 level flood would result in the overland flooding of one-third of Winnipeg, including basement flooding resulting from sewer backup. In addition, hospitals, police stations, fire stations, water pumping stations, sewage treatment plants, Winnipeg's central business district and other commercial, manufacturing, and industrial operations within the city limits would be damaged. As a result, pollutants would be discharged causing significant pollution and environmental damage. Eventually, these pollutants would find their way into the Red River and Lake Winnipeg.

An expanded floodway will ensure that the public is protected from this threat.

### 8. What is the environmental licensing process for the project?

The principles of environmental stewardship and sustainable development are top priorities for the authority. Public involvement is a critical component of the environmental assessment process for the proposed floodway expansion. The authority has initiated an independent environmental review. For more information, please visit www.floodwaycia.com. Before construction can proceed on the project, several environmental requirements must be met including:

- preparing an independent environmental impact assessment (submitted August, 2004);
- receiving a license under the provincial Environment
- receiving federal environmental authorization;

Under the Canada-Manitoba Agreement on Environmental Assessment Co-operation, Canada and Manitoba have agreed that both governments will participate in a co-operative review of the proposed project. This process will include the Manitoba Clean Environment Commission public hearings.

Wherever possible, the authority is committed to working toward engineering solutions to any environmental concerns.



Public Open House meeting in Selkirk.

### 9. How will deepening the floodway affect groundwater supply and quality?

The public consultation process demonstrated that local residents, municipalities and agriculture producers were very concerned about any negative affects that deepening the channel may have on their groundwater supplies.

As a result, initial plans to deepen the floodway channel by up to two metres (six feet) have been dramatically scaled back. The authority will now deepen the floodway by no more than 0.6 metres (two feet), if at all. The goal is to ensure the expanded floodway is no deeper than the existing channel.

The decision to scale back plans to deepen the channel will secure local groundwater supplies. The authority will also establish a environmental mitigation fund to mitigate any isolated groundwater effects that may arise.

### 10. Will the Red River handle increased water flows and velocities near the floodway outlet north of Winnipeg?

Yes. Hydraulic studies have confirmed that the Red River channel can handle the flow from the expanded floodway plus the existing flow in the Red River.



Project improvements will help reduce erosion in the vicinity of the floodway outlet.

A new, wider outlet structure which incorporates leading-edge technology to reduce water velocities and dissipate waves re-entering the Red River during major floods will be constructed at the current location. In addition, side walls will be constructed in the outlet channel to prevent erosion. On the west bank of the Red River immediately north of the floodway outlet, approximately 1 kilometre (0.6 miles) of riprap or other erosion control will be applied to mitigate any additional erosion during floodway operation.



### 11. What is being planned for the highway and railway bridges that cross the floodway channel?

The following six highway bridge crossings will be replaced and upgraded as part of the floodway expansion project:

- · St. Mary's Road, PR 200
- · PTH 59 south
- · Trans Canada Highway East
- PTH 15
- · PTH 59 north
- PTH 44

Replacement of these bridges will ensure that the structures will be above the water level in the event of a 1 in 700 year flood.

The authority is committed to ensuring minimal traffic disruptions during bridge construction at all locations. Existing bridges will remain operational at five bridge crossings on St. Mary's Road, PTH 59 south, Trans Canada Highway #1 (East), PTH 15 and PTH 59 north. Plans to ensure minimal disruption are underway for PTH 44.

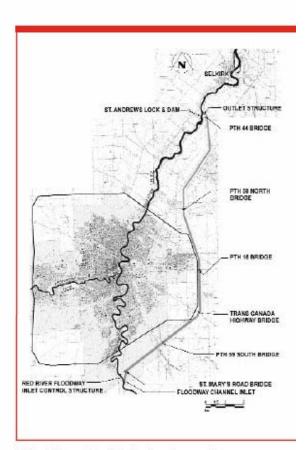
In addition, planning for the PTH 15 bridge will incorporate a design for a four-lane crossing to meet increased traffic flows in the future.

The authority is currently working with railway operators on the phased construction of the various railway bridges that cross the floodway channel.

#### 12. Will the floodway authority need to buy land to complete the floodway expansion?

The authority's goal is to minimize the need to acquire land to complete the project. Initial design estimates suggested that 1,000 additional acres (405 hectares) of land would be required to complete channel widening. That estimate has been dramatically reduced to a maximum of 500 acres (202 hectares). The authority will make efforts to reduce land requirements even further in the months ahead.

The authority anticipates acquiring additional land for the expansion of the west dike south of Winnipeg. The amount of land required will be determined once the design is finalized. The authority will continue to work closely with municipal governments, local residents and agricultural producers on this matter. As well, there will likely be some minor land requirements for the bridge replacements and associated rail and roadway improvements.



Twelve bridge crossings, including the replacement & upgrade of six highway bridges, will occur as part of the expansion project.

### 13. By raising the west dike, do you plan to raise water levels south of Winnipeg during a major flood event?

No. The west dike is being raised up to 2 metres (6.5 feet) to provide increased flood protection in the event of wind or rain during a flood event. This safety zone is referred to as "freeboard." Water levels south of the city, during a major flood, will be maintained according to the current operating rules of the floodway.

#### 14. What will be the impact on existing drainage structures connected to the floodway?

In response to input received from municipal governments and agricultural producers during the public consultation process, the authority will ensure current drainage capacity is maintained or increased for all structures on the floodway and associated channels within the floodway right of way. Replacements and improvements include drop structures at the Centreline Drain, North Bibeau Drain, Cooks Creek Diversion, Springfield Road Drain, Skholny Drain, Ashfield Drain, Country Villa Estates Drain and the Kildare trunk-Transcona sewer outlet drop structure.

"I am pleased with the consultative process that MFEA has undertaken to keep us informed of this project,"

George Sokal, Chairman of the Cooks Creek Conservation District.

In addition to these initiatives, the authority plans to construct a new gated culvert through the west dike, southwest of Labarriere Park, to improve drainage in the region to the La Salle River.

A new gate chamber will also be constructed on the Seine River overflow pipes to allow the pipes to be closed to prevent backwater flooding from the floodway to the community of Grande Pointe.

#### 15. What does the Master Floodway Agreement mean to workers and taxpayers?

To maximize local employment opportunities, the authority will establish a master floodway agreement to provide cost certainty for texpayers, ensure no strike/no lockout provisions, establish local hiring provisions, include effective job training measures and ensure that the project is completed on schedule.

Workers on the floodway project will not be required to join a union, and all union and non-union contractors will be eligible to bid on floodway work.

To ensure the construction industry's participation, the authority is consulting with representatives from the industry to provide expertise and guidance as the process moves forward.

#### 16. How will the floodway expansion project increase recreational and economic development opportunities?

The authority has a mandate to maximize recreation and economic opportunities associated with the floodway expansion project. In March, the authority invited Manitobans to submit their ideas. The authority received approximately 50 suggestions including hiking, biking and jogging trails, snowmobile and ski trails, horseback riding, tourism promotion, cultural, historic and environmental initiatives.

As a result of the public feedback, the authority will produce an Opportunity Report that summarizes the various ideas the authority received from local residents and stakeholder groups regarding recreation and economic opportunities. This report will identify next steps and will be available to the public, municipal governments, independent environmental review team, and federal and provincial governments.

Through the public consultation and expression of interest process, the authority also received a number of proposals and suggestions about the future use of earth excavated during construction. In light of this interest, the authority is considering initiating a separate process for public access to the excavated material. No excavated earth will be available until construction begins.

### 17. Will dredging the Red River north of Winnipeg have any positive impact on flood protection?

No. Studies have shown that the cost of dredging sections of the Red River would provide no benefit to water levels north of the outlet during a flood event. However, in response to public interest, the authority has raised the issue with the federal government regarding future plans to dredge in the area.

# 18. Does the floodway cause ice jams north of

No. The formation of ice jams pre-date the floodway they are a historic reality in the area near Selkirk. This year, many residents in the Selkirk area were flooded because of ice jamming. Unfortunately, this would have occurred regardless of the floodway operation. However, in response to public concerns, the authority has commissioned a study on the ice jam issue which should be completed this summer.

### Manitoba Floodway Expansion Authority

200-155 Carlton Street Winnipeg MB R3C 3H8 204-945-4900 Toll-free: 1-866-356-6355 www.floodwayauthority.mb.ca





# Public Open Houses

# Learn about the Floodway Expansion's Environmental Impact Statement (EIS)

Since January 2004, the Manitoba Floodway Expansion Authority (MFEA) has been listening to Manitobans about the proposed Red River Floodway expansion project. Your input has helped shape and improve the floodway project. Last month, MFEA submitted an Environmental Impact Statement (EIS) to Manitoba Conservation for review. A fourth round of public consultation has been scheduled so you can learn more about the project's EIA.

MFEA representatives will be available at public information booths at the following locations:

St. Norbert	Saturday, September 18	Farmers Market 3514 Pembina Highway
Selkirk	Saturday, September 25	Selkirk Town Plaza 366 Main Street
Winnipeg	Sunday, September 26	St. Vital Centre

# In addition, Public Open Houses will take place at the following locations:

Lorette	Monday, September 27 5:00 - 8:00 p.m.	Lorette Parish Hall 1282 Dawson Road
East St. Paul	Wednesday, September 29 5:00 – 8:00 p.m.	Henderson Highway Legion Hall 3600 Devries
Winnipeg	Saturday, October 2 9:00 a.m 4:00 p.m.	Engineering Building University of Manitoba

For more information, please visit our website at www.floodwayauthority.mb.ca or contact us at:

Manitoba Floodway Expansion Authority 200 – 155 Carlton Street

Winnipeg, MB R3C 3H8 Toll free: 1-800-356-6355

Winnipeg: 945-4900

### 1.3.4 Open Houses

To promote Public Open Houses in Lorette and East St. Paul, portable signage was used to inform the public about the events. These signs were set up approximately one week prior to the open houses in locations with high public visibility. For the Public Open House at the University of Manitoba, boulevard signs were posted on the campus on the day of the event to direct the public to the location of the open house.

Table 1.3-4
Public Open House Sessions

Date and Time	Location	Number of People in Attendance ("Signed-in")
September 27, 2004 5:00 p.m. to 8:00 p.m.	Lorette Parish Hall 1282 Dawson Road Lorette, Manitoba	47
September 29, 2004 5:00 p.m. to 8:00 p.m.	Henderson Highway Legion Hall 3600 Devries East St. Paul, Manitoba	70
October 2, 2004 9:00 AM to 4:00 PM	Engineering Building Hydraulics Laboratory (Outlet Model)* University of Manitoba 15 Gillson Street Winnipeg, Manitoba	49

<sup>\*</sup>The Public Open House at the University of Manitoba included a display, and demonstration of the Outlet Control Structure Model. The purpose of the Model was to refine the preliminary engineering designs.

The issues raised at the aforementioned Public Open House sessions are as follows:

### Groundwater

- Surface water may seep into groundwater wells.
- Groundwater levels may drop near Oasis Road.
- A mitigation program needs to be developed for the potential impact on groundwater wells, located north of 59N bridge, at the turn in the Floodway.

### Land

Anticipated fill will be placed on the existing berms to increase crest elevations.

### Nuisance

- Construction of the 59N bridge may cause noise.
- The use of motorcycles and snowmobiles, along and in the Floodway may cause noise.

### • Seine River Siphon

Low flow in the Floodway may have an effect on siphon operations.

### Recreation

- Retaining water in the Floodway may create recreational opportunities.
- A greenway, such as the example in Grand Forks, North Dakota, may be beneficial for the Floodway.

### Drainage

 The capacity of existing drainage property structures may not be adequate to handle a flood greater in volume than a 1 in 100-year flood event.

### Transportation

- The expansion may require the realignment of road(s) located east of the Floodway Inlet Control Structure.
- The cutoff design of Oasis Road is not finalized.

### Erosion

Erosion on the West Bank away from the outlet control may increase with the expansion.

### Open House Process

A formal "Question & Answer" period was not part of the Round 4 Open House sessions.

### Hydraulics

- The use of the Red River Flood Gates to control summer flooding may have an impact on market gardeners.
- Flood protection enhancement plans for Winnipeg are not being addressed.

### Emergency Preparedness

 An emergency access plan for the Floodway needs to be developed for construction activities and post-construction operations of the Expanded Floodway.

### 1.3.4.1 Public Open House – Questions

Some people around Lorette say that high water from the Seine River this year was because the syphon caused the water to back up.

Response: High water in and around Lorette is not due to the syphon, there is an overflow at the syphon and upstream east of the new PTH 59 alignment.

Does the expansion require the syphon to be moved?

Response: No, the construction will avoid disturbing the syphon.

Does the Grande Pointe diversion have an effect on flooding in Lorette?

Response: No, the diversion does not have effects as far as Lorette.

Can you explain the fishery issue with the low flow channel?

Response: The low flow channel has eroded in places and resulted in "ponds" where fish that enter the channel try to over winter. The survival rate of these fish is not great. So the low flow channel provides habitat, albeit poor habitat. The plan is to fill in and protect the eroded spots and prevent water from accumulating. This is considered a harmful alteration, disturbance, and destruction of fish habitat. We will be compensating by providing habitat improvements elsewhere.

What is the purpose of the low flow channel?

Response: To carry incidental waters away without harming the vegetation on the main channel bed and causing erosion problems.

Are new gates going to be added to the inlet control structure?

Response: No, there will be fire suppression and other minor safety upgrades and additional erosion protection. A dam safety analysis was completed and no changes were required.

Ile des Chenes has never flooded. The storyboard showing basin flooding for a 1:700 year flood event indicates shows otherwise.

Response: That has never been recorded. If it did then IIe des Chenes is predicted to be flooded the same as with the existing or expanded floodway.

Why was the Ste. Agathe dam option not considered?

Response: There were various dam options along the Red and tributaries considered. The floodway expansion was chosen and that is the project being assessed.

Why not build the floodway northwest to Lake Manitoba that is the way water naturally flows?

Response: The Assinboine River flows from the West into the Red River. Such a floodway would have a greater distance, over 50 miles and have a greater amount of excavation. That would be a more costly project.

The board shows that the floodway and west dyke are holding water back and flooding the areas south of Winnipeg. You should pay to flood us.

Response: The floodway and west dyke redirect water around Winnipeg but does not back water up except under major floods. In these cases when water is raised above the state of nature the compensation legislation has been passed in the legislature that does pay the affected parties for damages.

The trash racks cause blockage and flooding.

Response: Blockages of the trash rack does back up water that then overflows into the floodway. We are looking at different systems to help prevent that.

Will the overflow structures change those structures?

Response: No, there are not plans to change those.

The overflow culverts at the Seine River syphon will allow waters from the floodway flow back into Grande Pointe. Are there controls planned for these?

Response: Don't know off hand, leave your name and we will get back to you. He indicated that he left his name and question at the front desk.

Traps on culverts on Prairie Grove drain would help; will continue to work with the MFEA to get whatever help they can (RM of Springfield). Appreciate that they are able to work with MFEA and that discussions are getting somewhere.

How will it affect my well?

Response: Details of a specific location are not available tonight; further information to be provided.

Is there a well log for my well?

Response: Manitoba Water Stewardship maintains data of well logs as submitted by drillers. Referred to Groundwater Section of Manitoba Water Stewardship for followup.

What is being done to protect Selkirk?

Response: That is not part of this project, but Selkirk has engaged Wardrop Engineering to study their situation.

An individual has been told that approval of a community well was being held due to concerns about the floodway.

Response (from Steve Topping): No the application for a new subdivision is being held pending a hydrogeological study on groundwater capacity.

The outlet structure is holding water back and preventing floodwaters from leaving the floodway. It should be removed.

Response: The outlet is being designed to convey the full capacity of the channel in a controlled manner.

The river needs to be dredged to allow proper flow into the lake.

Response: The need for dredging was investigated and found not to be related to the floodway or river flow.

RM of Macdonald would be looking for information on ice jams, bank stability, dredging, groundwater, and compensation.

Response: These items have been included in the EIS and if there were additional questions, they could submit them for a response either directly or through the Approvals Branch. An offer was made to provide a hard copy of storyboards.

Increasing capacity of outlet structure is good but it should be removed. The channel could be deepened to get the water out faster.

Response: The outlet structure allows for energy from elevation drop between channel and river to be released and erosion prevented. Others were concerned about erosion. Deepening the channel to reduce head could cause groundwater concerns.

### 1.3.4.2 Public Open House - Lorette Parish Hall

Sign in Sheet

# Proposed Floodway Expansion Project Open House Lorette, Manitoba September 27, 2004

Name (Please PRINT)	Address (including postal code)	Email Address (optional)
Monique Dalton	BOX I Cop 30 RRI Dufresne, MB ROA OJ 2935 McGREGOR FARM RD	· -
Bob Bodnaruk	2935 Mc GREGOR FARM RD SPRINGFIELD MG RZE 168	bbode mts.net
STEVE BORISKEWICH	BOX165 DUGALD.	
Bob Gallagher	BDX 45 RRZ Levette	bgallagh amts. net
DEMS AUDETTE	BOX 20 GRP. 50 RR. 2 LORETT	CAUDETTE @MIS. MET
R. Rumancik	Box 334 Lorette MB	romancik@ mts. net
Corinne . John Makaffy	157 Corum Park Forette	
Sylvia Beausg-Peña	584 River D. South	
ERIN BRISCOE	54 BRIARCLIFF BAY WIG	`
RON P. FER LAND	674RIVER DR.	
adele ROHULY CH	598 RIVER DR, LOV	ETTE ROADYO.
MAB GUENETTE	12 Chamberland St	
Constant Cook	675 River Dr. Lorette	,
Sett Beaucos	234CAASON Derch	Lonesty
allon Portion	Lorette, man	,
Wagner	Loute MB	
Hith _	Box64PPZ Loveffe.	junhardyo bethania ca

# Proposed Floodway Expansion Project Open House Lorette, Manitoba September 27, 2004

Name (Please PRINT)	Address (including postal code)	Email Address (optional)
Koop BOB	BOZANDMACK ROADER	355 44.84
She Chroella	Doy (60 Landmark	355 -4100
JOHN LISKA	BOX 92 ILE DES	CHENES
KON CEMITERS	517 Loutto	878 4644
DON GIESBRECHT	ICDANGUE LORETTE	878-3962
RAY D'AJIGNON	3400 ST MARY'S	256-3764
albert Le Say	3444 St Mayrd	255-4936
Engang Aysilinis	l. // ^	2539349
Chu & Jaker	Bofish RRSWES	
	CAP 20, 80× 23 , Lovell	255-7796
Lome Lorter	Box11 Grado Torello	2574686
CILBERT HACAUCT.	BOX 474 LORETTE	GHAC O GWL.CA
W Merd	BOY 606 RE 100	gd .
Cemera-White	Box 23 Corette	culities ents, not
E. HYWARREN	GRANDE POINTE	253-6991
Les Unhis	636 Dawson R.	8182717
Lione Dupus	Ile Des Chéres	878 2870
CEB FOX Decent	Lorette	\$ Obferents.ne

Floodway Expansion Lovette Open House SJGN - IN	0211-A-09-32 27-September 2004
NAME	POSTAL CODE
SOHN HOLLAND	ROF OKO
PAUL LEMAY	ROA OYO
JOSER MOSOR	ROA OFO
LEVA MAJOR	ROA STS
VERW BERGER	ROA 040
Don Sund	KOA GYO
Kan Luck.	ROE OKO
DAVID POPKE	ROA OND
Vicki Demarcke	ROA OXO

### 1.3.4.3 Public Open House – Henderson Highway Legion

Sign in Sheet

# Proposed Floodway Expansion Project Open House East St. Paul, MB September 29, 2004

Name (Please PRINT)	Address (including postal code)	Email Address (optional)
	(180x 3810A	(optionar)
Tion Conserver.	EaseShPaul RZEIH3	,
Andrew Brack	217 Chinesoye	
It Look	RZC ZXT	
RONG KRATE	3640 ANDROWS Rd.	
F. Detel.	260 BONNER.	
Dick Walle	2756 He seron Hory	
Clare Scholer	51 Scherfor Place	
DARVEN SOVAL	BOX 2 GREPS 45 RRS RXX22	
WAYNE Krowchuk	3817 Rebeck Pd	
RON CHATIFUELD	3598 Hisroundon Nacing	
Ken + Susan Edie	P.O.BOX39 Dugald,	mB.
Jan Boll	Ce.C.D- 777-2223	•
Denem Conel	BOY27, GRP741, RR3	
Sinda	3284 Hall Rg	
Mayuxida	3284 Gall Kd.	
2. Morres Oswaed	19 Woodstone Dr.	
Ed. Lengner	257 Bonu Que.	
, /		

# Proposed Floodway Expansion Project Open House East St. Paul, MB September 29, 2004

Name (Please PRINT)	Address (including postal code)	Email Address (optional)	
BRIAN WAGG	BODORCONI DRIVE ENTST NAUL RAEOHO		
John Joneson	193 Vince Lead De Winning Ravya	Jonessme gov.mb.ca	
BOB KING	291 EAKLEHZRE DR	0	
Barney, Bectymero	ush 212 Streaminge.		
2. Bennett.	279 Hawatha ane West ST Paul . RYAIA	3.	
8. Manny Does	5/ Martin Are W. Wag MB R21 0B3		
To B Clake.	3655 RSS FARM RD E. ST PAUL BREIE	,	
Dave Danaghy	RMS Spin Sield	ddonaghy@rm ofcpung.	See //
FRAIG FRIEREN	35 SHELAGH (R. RZG)	6 epriesen erin	ess. net
SANDRA HOERALD O GO	vari 6905 Hender	SON	
Paty Walter &	in 6885 Hen	desson.	
ar Horder	W. St. Paul .		10
A. ANDRUSCHAK	47 SILVERFOX PO	a_andruseful	Mail
lo. Meserie	1897 Sperring Que.		
R. EASON	1400 CLYDENCE		

Name (Please PRINT)	Address (including postal code)	Email Address (optional)
WILL 5 LOTA	LOT 2 BOBROWAL	۷
ANDY LAMOTHE	605 HOKA ST .	

# Proposed Floodway Expansion Project Open House East St. Paul, MB September 29, 2004

Name (Please PRINT)	Address (including postal code)	Email Address (optional)	
HARVEY DAM	IN BOX IT CYBRIT	2 jdonné mort R3C2E6	Ce
PETER SURVE	2 87 Buddaydk	_	
Kor Schuler	M.LASpring field		
Bang	BOX 11712 RRSWA		
SUE LESTUIK	317 HIAWATHA WSP	2	
Jarlene Sarders	2159 Mc bleger R Seekiik	D.	
David Seel	Seiluk		
M. HAWRYSHS	2/95 GARVEN	MHAWRYSHBMT	S. N 守
Dudly NORROW  RL JOHNSON	370 PKAPELIES DE RYAS	/	
HEWRY SCHMID	11	RZEOL8 RZGOBQJ	
John L. Salal	Boy 126 RRS WAG	SPRINGFIELD	
N MARGERISON	1711 60 WRELLAMS.		

SIGN	-IN 295EP2004
NAME	POSTAL CODE
Andy Balver Bob Regula	RAF 157 RAC 019
algy Denis McVaria	R2F 0 J 5 R2G 0 Z 9 R4A 1 A 2.
Donia Gady au	RZE 187
J. Gebyles	R2E-102 R212102
Bor Fisher Swinge Wale	R2G2J4 R2G0B9 R2E0L8
Mary Gasher PACE, CORMACK	RZEOLI
Laurie Hunt Shallon Afched	RYAIAI ROC-240 R3T-3PS

### 1.3.4.4 Public Open House - University of Manitoba

### **Invitation**

### Manitoba

Floodway Expansion Authority

Room 200, 155 Carlton Street Winnipeg, MB R3C 3H8 Phone: (204) 945-4900 Fax: (204) 948-2462

# **PUBLIC REMINDER**

WHAT: Floodway Public Open House and

Floodway Outlet Control Structure Model Demonstration

WHEN: Saturday, October 2,

9:00 am to 4:00 pm

WHERE: Engineering Building, University of Manitoba

Note: Demonstrations of the Floodway Outlet Control Structure

Model have been scheduled for 10:00 am, 12:00 pm and

2:00 pm.

For more information, please contact:

Becky McEachern

Manitoba Floodway Expansion Authority (204) 945-4900 or 1(866) 356-6355

Media Contact:

Ronuk Modha,

Manitoba Floodway Expansion Authority

(204) 945-4178, (204) 945-4900 or 1-866-356-6355

Sign in Sheet

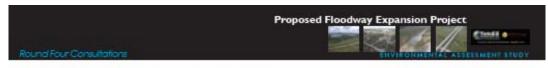
Floodway Open House - U of M SIGN-IN	02 OCT 2011
NAME	POSTAL CODE
JANYOSLER	R3P OHS
Wasta E'Eun Lajlai	RZM 2L4
MARTIN SUDFELD, P.ENG.	RZG 1K4
Tack Jonasson	R3C 2E7
Bob Bodnaruk	R2E 168
Albert + Glenda LaSage	RZN YEZ
Linwood DeLong	R36 246
GARY MARTEL GARY BECKSTEAD	R3P 0T8
	T2J 146
Stan & Sty Shyspani	R3T 364
UAMIE KOZHE	R3LOH4
CRISPIN ANG	R3C 4U8
Blin PATTYN	722 453.
shiging Ye	R3T 2x6
TON HEINRICHS	タスペ ステム
DON ROBERTS	Rac 222
Nes. MUDRY	R3NOZT
Garothy Roberts	Rac 222
Byeldeinrich	Rac 222
E- Zhang	123M NR.C
Dunrobin Generive of Barold Taylor	1236 1142
Julia Mards- Tomalin	R97 153
MATT WOLDSHYN	RBN ZAI

Floodway OpEN House -> U OF . SJBN-3	
NAME	POSTAL CODE
P+M HAVIXBECK Seott Spicer Barry MacRode a. Najarevich	R2N4B4 R26048 R2N3VS R3W/N9
KEW BUBERDORF SHARON V	RAN 4E9 RAN 4E9
Serry M. Does	B2K154 120-159. WAS R2LOB3
Pratik Modla Abdel halim Holiamed	WPG 22 KIJERSIDE DR. Wpg - Evergreen Place
Sharoo Modha ELLEEN KIRTON JEFF KIRTON	Winniped R2H ITZ WPG. R3LOE9. WPG R3R3L2
A. Tekaus R. Tekaus Want: Yu Bat Stefands	St. Andrews RIAZYS St. Andrews RIAZYS R37 SZZ RSH 144
U	

### 1.3.4.5 Open House Storyboards

<u>Storyboards – Environmental Assessment Study Team</u>





### **Environmental Assessment Status**

- Environmental Impact Statement (EIS) submitted to Regulators August 3, 2004
- Regulatory Review Process underway.
- Public and Regulatory comments by October 12, 2004
- · Some supplemental filings (e.g. additional vegetation surveys)
- Round 4 Public Consultation


### Regulatory Review

- Before project can be built, both Federal and Provincial Regulatory requirements need to be met
- Clean Environment Commission Hearings will be held in early 2005, and funding approved for Participant Assistance
- Federal authorities will prepare a Screening Report for public review and comment before any determination under the Canadian Environmental Assessment Act is made.





resenting Findings; he Fortroomental Impact Statement





### Environmental Assessment Approach

The Effects Assessment focused on effects of:

- · Project Construction
- · Project Operation Floodway not in service
- Project Operation Floodway in service
  - -1 in 100 year Flood Event (similar to 1997 Flood)
  - -1 in 200 year Flood Event (larger than 1997 Flood)
  - I in 225 year Flood Event (approximate design capacity of existing Floodway)
  - I in 700 year Flood Event (approximate design capacity of expanded floodway)



Presenting Findings: The Environmental Impact Statement



### **Public Involvement Process**

- · Round One (January, February 2004)
- Project Introduction and Issue Identification
- · Round Two (April)
- Information on key topics, including: recreation & economic opportunities, floodway operating rules, compensation, mitigation, summer operation and water levels
- · Round Three (May / June)
- Initial EIA findings
- · Round Four (September)
- EIS Documentation, Summary of Findings, and Next Steps Forward.



-

Presenting Findings: The Environmental Impact Statement

www.floodwayeia.com



### How Public Affected Project

- Notable changes in project design and environmental assessment process were implemented in response to public input to the project, including:
- Groundwater protection
- Mitigation fund
- PTH 15 bridge enhancements
- Reduced land acquisition requirements
- Local drainage improvements
- Recreational Opportunities
- Springhill Ski Facility considerations
- Re-use of excavated earth
- Involvement in design



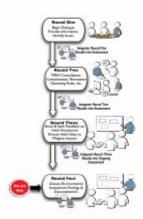
Presenting Findings: The Environmental Impact Statement



### Other Responses to Public Interest

- Additional analysis and studies, including surface water intrusion into groundwater and effects on ice jams downstream of the Floodway (in EIS)
- Encouragement by MFEA of Canada and Manitoba to consider investment in rural flood protection, particularly north of Winnipeg (not in EIS)
- Development of a 3-D virtual reality floodway simulation (not in EIS)





resenting findings: he Environmental impact Statement

www.floodwayeia.com



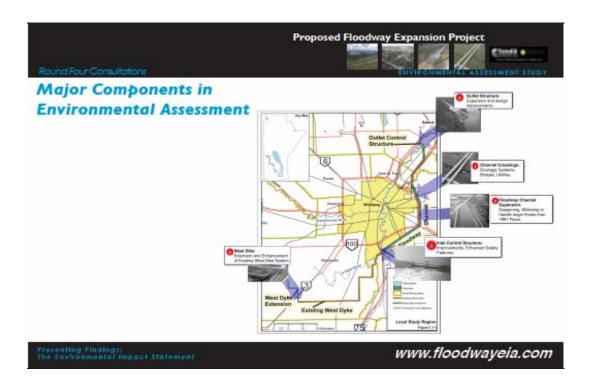
### Ice Processes

- History of ice jamming at Selkirk and downstream pre-date existing floodway construction
- Project calculated to increase travel times for water in the Floodway by 1 to 2 hours
- No negative impact on ice jamming
  - Would theoretically reduce water levels at a given time at Selkirk
  - Floodway Expansion has theoretical benefit too minor to change frequency of ice jams





Fresenting Findings: The Environmental Impact Statement





# Floodway Channel Expansion

- Expansion by deepening virtually eliminated expansion by widening
- Avoidance of deepening responds to concerns re: groundwater impacts
- Design goal is to ensure expanded Floodway Channel is no deeper than existing channel
- Overall excavation is reduced, less land requirements and less disposal piles



During the 1997 Rood, the existing Floodway Channel was operated at 95% of its safe discharge capacity. A similar flood with high rains would present capacity problems for the existing channel design.

Presenting Findings: The Environmental Impact Statement



# 2 Inlet Control Structure Improvements

- Inlet Structure assessed and meets current design standards for design safety
- · Existing structure will withstand extreme floods
- Improvements include:
  - Enhanced erosion protection
  - Enhanced fire suppression systems
  - Installation of additional backup safety features



Floodway Gate Control Structure shown (top) under normal water levels, and (right) during 1997 Flood operations.

Presenting Findings: The Environmental impact Statement www.floodwayeia.com



# **Project Description Components:**

# Outlet Structure Expansion

- Increased width and other features to reduce velocities and dissipate energy in flows entering Red River
- Erosion protection improving existing riprap and adding new erosion protection along west bank of Red River
- Proposed new protection extends 1 kilometre beyond existing erosion protection

Top Right: Floodway Channel Outlet shown during normal water levels. Bottom Right: Floodway Channel Outlet during Spring 2004 Flood Operation



Presenting Findings: The Environmental Impact Statement



# Channel Crossings

- Highway Bridges
  - 6 to be replaced. New spans raised and lengthened.
    - One bridge to be improved (PTH 59S Northbound)
  - Original bridges remain in service during construction (except possibly PTH 44)
  - 6 railway bridge crossings
- Agricultural Drainage Drop Structures
  - 5 to be replaced, I to be rehabilitated
  - Improvements made within Floodway Right of Way to accommodate increased design flows and future growth of local drainage system



The Floodway Channel is crossed by bridges (top), roads, hydro transmission lines, drainage structures and other crossings. Most of these crossings require modification.

Presenting Finalogs: The Environmental Impact Statement www.floodwayeia.com



# **Project Description Components:**



- West Dyke will be raised to increase freeboard
- · Freeboard raised between 2 to 6 feet
  - Offers additional protection from wave action damage
- Dyke will be lengthened approximately 12 miles





In 1997, the West Dyke was expanded on an emergency basis. This dyke prevented floodwaters from sweeping west of the floodway and entering Winnipeg from a western flank. Enhancements to this dyke would provide additional freeboard and wave protection for this structure.

Fresenting Findings: The Environmental Impact Statement



# Other Aspects of the Project Land Acquisition

 Current amount needed for expanded Floodway Channel reduced from more than 1000 acres to under 500 acres

### **Construction Sequence**

- Construction to occur in at least four segments to minimize time spent in any given location
- Construction sequence planned to start at upstream end of Floodway Channel (near control structure) and progress downstream to Floodway Outlet





Presenting Findings: The Environmental Impact Statement

www.floodwayeia.com



# Environmental Assessment Conclusion and Summary of Findings

Project expected to create no significant residual adverse effects on biophysical environment or related socio-economic environment.

 Project design and/or mitigation activities will be implemented to avoid potential significant adverse effects.



Presenting Findings: The Environmental Impact Statement



### Water Regime Key Effects

- For floods equal to or less than 1 in 90 years, no effect on water levels other than about a 0.3 metre reduction in Winnipeg
- · For floods greater than a 1 in 225 year event:
  - Major benefits in providing protection with Winnipeg
  - Upstream of the Inlet Control Structure water levels would be about 0.9 metres lower
- · Downstream effects are higher water levels for major floods
  - For floods between 1:100 and 1:225 years water levels would be 2 to 4 cm higher at Lockport
  - For a 1:700 year flood the water level would be 0.3 m higher at Lockport (within the banks) reducing to 0.13 m higher at Selkirk and 0.05 m at Breezy Point



Presenting Findings: The Environmental Impact Statement

www.floodwayeia.com



# **Groundwater Key Effects**

- Channel excavation through predominantly widening.
   Deepening only of selected areas to maximum of 0.6 metres:
  - Groundwater level changes would not be noticeable outside the Right of Way (RoW)
  - Potential for 0.6 m effect on groundwater levels at RoW at Bird Hills can be mitigated, if required, by a cut-off wall. Therefore, should be no noticeable effect at RoW
- Environmental Protection Plans will be used to protect groundwater during construction.
- Existing zone of infiltration will widen however no additional vertical intrusion expected.



Presenting Findings: The Environmental Impact Statement



### **Erosion, Sedimentation Key Effects**

- Extensive Erosion Control Plans for Construction of Outlet Structure and Floodway Channel will mitigate any potential effects of sediment from erosion on the Red River
- Even without mitigation, simulation has shown sediment increase with the Red River would be within natural variation
- Improved erosion control is being provided in the low flow channel and the upstream and downstream embankments of the Inlet Control Structure as well as I km downstream of the Outlet Control Structure



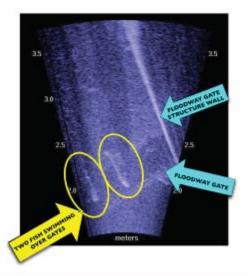
Presenting Findings: The Environmental Impact Statement

www.floodwayeia.com



# **Aquatic Environment Key Effects**

- Current over wintering of fish, which results in fish kills in the Existing Floodway Channel will be discouraged by proposed low flow channel design
- Erosion control in some areas of Red River may result in alteration of fish habitat
  - It is anticipated that DFO will require habitat compensation



Presenting Findings: The Environmental Impact Statement



### **Terrestrial Environment Key Effects**

- Channel Construction will cause short term disruption, however the re-vegetation plan will result in a more diverse and flood-tolerant plant community that generally improves habitat in the long term
- Clearing of willows for construction and maintenance will occur from September to April (i.e. outside breeding bird nesting season)
- No Species At Risk or their habitat were encountered during site investigation in 2004 or from other information collected





Presenting Findings: The Environmental Impact Statement

www.floodwayeia.com



# Resource Use Key Effects

- Commercial agriculture and residential land use temporary disrupted during construction
  - Traffic flow and construction inconvenience
  - Suspension of haying/cropping leases
- Higher downstream water levels (less than 0.3m) during floods expected to have minor effect on commercial resource use
- No discernible effect on property values as a result of changes in flood risk expected.



Presenting Findings: The Environmental Impact Statement



## Infrastructure & Services Key Effects

- Transportation: increased traffic on alternative routes and increased travel times during construction are expected to be minor. Positive residual effects during the operation phase are expected to be minor.
  - Police, Fire and Emergency Services
- Water supply potential adverse effects due to construction dewatering are short term and not discernible following mitigation. Any potential effects due to channel deepening during the operation phase will be mitigated.
- Construction phase unlikely to interrupt utility services,



Presenting Findings: The Environmental Impact Statement www.floodwayeia.com




# Family and Community Life Key Effects

- Increased flood protection for people living/working in (and having links to) Winnipeg, from effects of flooding on Manitoba economy, services, and way of life.
- Adverse effects via biophysical pathways to remainder of Study Region expected to be limited to short-term effects (construction) and rare flood events (greater than 1997 event).
- Recreation activities along Floodway Channel may be disrupted for a short period of time during construction. During operations, positive residual may result from development of additional recreational opportunities.



Presenting Findings: The Environmental Impact Statement






# Monitoring and Follow-Up

- An Environmental Protection Plan for each Project component will be developed before construction starts.
- This plan will outline a committed program of environmental protection and monitoring.
  - Provide additional information to refine Project plans prior to construction.
  - Ensure compliance with environmental protection measures.
  - Assess the effectiveness of mitigation and enhancement measures.
  - Provide timely information to assist in management of effects, particularly in cases where actual effects are uncertain.
  - Confirm actual effects, including any unexpected effects.

Presenting Findings: The Environmental Impact Statement



## Storyboards – MFEA

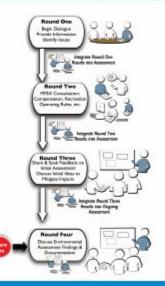


## Project Proponent: Manitoba Floodway Expansion Authority



#### The Purpose of this Open House

- This Open House is part of the Public Involvement Program for the Environmental Impact Assessment of the Proposed Red River Floodway Expansion Project. Its purposes are to:
  - I) Provide details on the Environmental Assessment Documentation, Regulatory Process, and Status
  - Summarise details regarding Preliminary
     Design Project Description
  - 3) Summarise findings contained in the Environmental Impact Statement



Presenting Findings: The Environmental Impact Statement

www.floodwayauthority.mb.ca

#### Project Proponent:

#### Manitoba Floodway Expansion Authority

## The Existing Floodway and Proposed Floodway Expansion

- The existing Floodway is almost as wide as the Red River itself.
- It allows the Red River flow to split into two just south of Winnipeg.
- When the Red River starts to overflow its banks, the control structure gates are raised to direct flow into the Floodway Channel and restrict it from flowing through the City of Winnipeg.
- There are 5 main components of the Proposed Floodway Expansion.





5 Main Components of Floodway Expansion

www.floodwayauthority.mb.ca

senting Findings: Environmental Impact Statement

#### Project Proponent:

#### Manitoba Floodway Expansion Authority

## PEOPOIED FLOODWAY ESPANSION PROJECT

#### Project Need

- Existing Floodway opened in 1968 after catastrophic 1950 Flood damages;
  - To date, Floodway used more than 20 times
  - Floodway avoided flood damages in excess of \$8 Billion
  - Avoided environmental impacts not estimated
- A response to a recommendation by the International Joint Commission for the implementation of increased flood protection for Winnipeg
- Floodway Expansion will provide protection to a 1 in 700 year flood event





Fresenting Findings: The Environmental Impact Statement

www.floodwayauthority.mb.ca

#### Project Proponent:

#### Manitoba Floodway Expansion Authority



### Floodway Expansion Benefits

- Floodway Expansion generates sizeable benefits in:
  - Flood protection
  - Construction employment
  - Recreational opportunities, and;
  - Infrastructure improvements









resenting Finalngs: he Environmental Impact Statement

#### Project Proponent:

#### Manitoba Floodway Expansion Authority

#### Floodway Expansion Benefits..

- · Flood Protection:
  - Project raises level of flood protection for approximately 500,000 residents of Winnipeg and significantly reduces potential damage to property
    - Greater than \$10 Billion for 1 in 500 year event
    - As much as \$17 Billion for a 1 in 700 year event
  - West Dyke raises level of protection for RM of Macdonald residents north of dyke.
  - Protecting Winnipeg during a flood enables the hub of Manitoba's economy to continue to function. This benefits residents who live in surrounding municipalities who work in Winnipeg.







Presenting Findings: The Environmental impact Statement

www.floodwayauthority.mb.ca

#### Project Proponent:

#### Manitoba Floodway Expansion Authority

### Floodway Expansion Benefits..

- · Environmental Benefits
  - Floodway Expansion will help protect the environment downstream of Winnipeg during large flood events by minimizing likelihood of overland flooding and associated pollutant release within Winnipeg
- · Protection of Critical Infrastructure
  - Protection of key health centres in Winnipeg
  - Water treatment and supply facilities
  - Emergency Response Coordination Centres
- · Reuse of Excavated Earth
  - Opportunities will be made for reuse of earth excavated during construction







resenting Finding): he Environmental Impact Statement

#### Project Proponent:

#### Manitoba Floodway Expansion Authority



#### Rural Project Benefits

- Employment and Training Opportunities for rural residents
- Improvements to Highway bridge crossings: Trans-Canada Highway, St. Mary's Road, PTH 15, PTH 59 South, PTH 59 North, and PTH 44
- · Maintenance of groundwater supply and quality
- ·Maintain or improve local drainage capacity
- Riverbank stabilization north of floodway outlet
- Modest increase in flood protection levels, particularly in event of 1997-scale flooding



Fresenting Findings: The Environmental Impact Statement

www.floodwayauthority.mb.ca

#### Project Proponent:

#### Manitoba Floodway Expansion Authority

### Floodway Expansion Benefits..

- Construction Employment
  - Will be the largest construction project in Southern Manitoba
    - Providing four years of construction employment
    - Employment to residents of Winnipeg and surrounding communities
    - Training and special measures to be adopted to facilitate employment of aboriginal people and benefit future Manitoba construction projects







Presenting Findings: The Environmental Impact Statement

#### Project Proponent: Manitoba Floodway Expansion Authority

## PROPER PLOCEMAL EXPANSION FEDERAL

#### Floodway Expansion Benefits..

- Recreational Opportunities
  - Process in place to enhance recreational opportunities on Floodway Right of Way
  - Residents of Winnipeg and surrounding communities could benefit from accessing these new opportunities
  - Springhill Ski Facility will remain open during construction and operation of Floodway

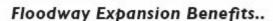


Presenting Findings: The Environmental Impact Statement

www.floodwayauthority.mb.ca

#### Project Proponent:

#### Manitoba Floodway Expansion Authority



- · Infrastructure Improvements:
  - 6 highway bridges crossing floodway
  - 6 railway bridge crossings, and;
  - 5 local drainage drop structures in the floodway
  - Expanded outlet structure and erosion control measures north of Lockport
- Opportunities for local residents to help shape and build the future of their communities





resenting Findings: he Environmental impact Statement

# Project Proponent: Manitoba Floodway Expansion Authority



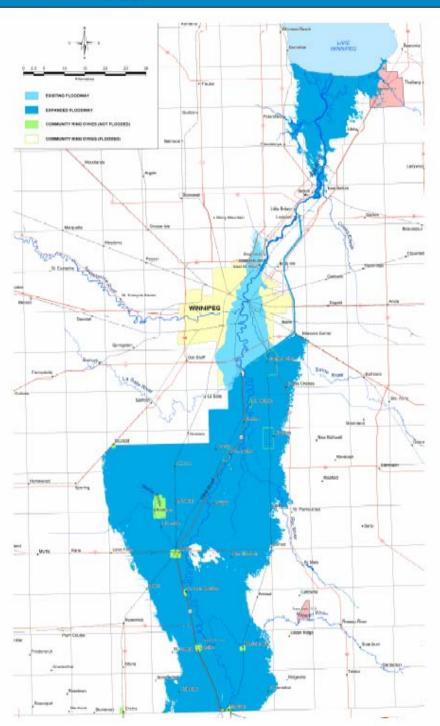
#### 700 year flood <u>without</u> expanded Floodway



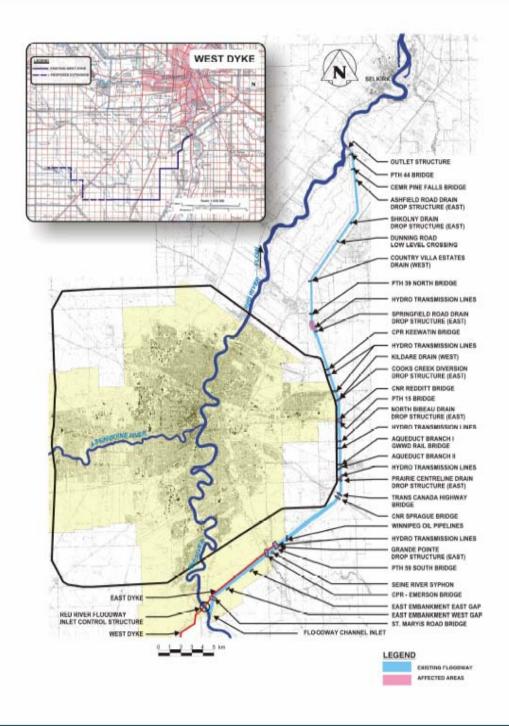
#### 700 year flood <u>with</u> expanded Floodway



## Manitoba Floodway Expansion Authority



## Manitoba Floodway Expansion Authority



#### 1.3.5 Public Information Booths

As part of the Manitoba Floodway Expansion Authority's (MFEA) commitment to facilitate an inclusive, innovative and informative public consultation process, MFEA established Public Information Booths as part of the Round 4 consultation. This initiative was undertaken to provide information directly to the public, including many who would not have had an opportunity previously, to learn about the project.

During the month of September, Public Information Booths were established at the following locations:

Table 1.3-5
Public Information Booths

Date	Time	Location
Saturday, September 18, 2004	9:00 a.m. to 3:00 p.m.	St. Norbert Farmers Market
Saturday, September 25, 2004	9:00 a.m. to 4:00 p.m.	Selkirk Towne Plaza
Sunday, September 26, 2004	12:00 noon to 5:00 p.m.	St. Vital Centre

These booths consisted of a multimedia display that highlighted the 1950 and 1997 floods, information on the needs and benefits of the project, and details on the project design. In addition, photo albums were available for viewing that focused on past flood events. The communication material that was distributed at the booths included:

- MFEA newsletters (Spring 2004 and Fall 2004),
- Environmental Assessment Study Team Round 4Newsletter, and
- Question and Answer Fact Sheet on the project.

Technical personnel from MFEA, with specific knowledge on hydraulics and transportation, as well as the communications staff, were on hand to answer public questions pertaining to the project. Furthermore, individuals could register for a viewing of the Floodway Outlet Control Structure at the Public Information Booth.

As with the Public Open Houses, the booths were advertised in the following ways:

- News Release issued September 10, 2004,
- Print Ads in the Winnipeg Free Press, Winnipeg Sun, the Selkirk Journal, the Steinbach Carillon, the Red River Valley Eco and La Liberté,
- 29,600 advertisements were distributed accompanying the MFEA newsletter in September,
- MFEA website, and
- Signage promoting the Public Open Houses.



## DID YOU KNOW...

- That, without an expanded floodway, an additional 450,000 Manitoba residents would be at risk of flooding in the event of a 1 in 700 year flood.
- That the International Joint Commission (IJC) concluded that the potential damages in the City of Winnipeg from a 1 in 700 year flood would be in excess of \$10 million.
- That the largest flood in the recorded history of Manitoba took place in 1826 and was 40% larger than the 1997 flood.
- Since the 1997 flood, Canada and Manitoba have invested more that \$130 million for flood protection measures - including \$110 million for rural communities including Grande Pointe, Niverville, St. Pierre-Jolys, Gretna, Lowe Farm, Rosenort, Aubigny, Riverside, Emerson, Rosenfeld, Ste. Agathe, Roseau River, Letellier, Morris, St. Adolphe and Brunkild.
- That the Red River Floodway was constructed between 1962 and 1968 at a cost of \$63 million and has saved the province more than \$8 billion in flood losses since its completion in 1968.
- That the expanded floodway will protect residents against a flood larger than the 1997 "Flood of the Century" including an 1826 level flood.
- That the expanded floodway will provide more then double the water capacity of the current channel from 1,700 cubic metres (60,000 cubic feet) of water per second to 4,000 cubic metres (140,000 cubic feet per second) - that's the same size as the Pan Am Olympic pool!
- That the Red River Floodway expansion project will generate thousands of direct and indirect employment opportunities as well as provide recreational and economic development opportunities for local organizations, businesses, communities and the province.

anada Manitoba 🗫

#### 1.3.5.1 Public Feedback

An average of 75 individuals approached the Public Information Booth at each location. Generally, the public feedback that was received was favourable. Most members of the public indicated a general interest in the project and welcomed the opportunity to learn about the project. Individuals especially liked the ability to ask questions on a one-on-one basis with the technical experts on the Project.

The largest attraction of the booth was the historical pictures of the 1950 flood and the 1997 flood. Members of the public enjoyed these pictures because, in many instances, they could relate to them or recognized the specific locations that had been impacted by previous flooding (e.g., University of Manitoba, The Forks, etc.). In addition, the public also appreciated the flooded area comparisons of the Red River Valley and the City of Winnipeg with and without the expanded floodway. These maps helped to reinforce the need for the project and the benefits that would result in regard to flood protection and environmental benefits.

MFEA's establishment of a public information booth in the Selkirk Town Plaza and St. Vital Centre also proved to be beneficial. It provided an opportunity for young people to approach the booth to ask questions about the project. In contrast, at most previous Public Open House meetings, the number of young people was limited.

At the Selkirk Town Plaza location, most members of the public recognized the need for the project but also raised issues unrelated to the expansion itself. In particular, ice jamming continued to be a concern for residents north of Selkirk. Another issue raised was the need for dredging portions of the Red River north of Selkirk. Residents also had questions regarding potential traffic disruptions as a result of the bridge replacement on PTH 44. A number of residents also raised concerns regarding water quality and welcomed the information that the floodway project would benefit the environment and protect water quality in the event of a major flood.

At the St. Vital Centre Public Information Booth, most questions pertained to the project design and construction. There were also a number of questions on the recreation and economic development opportunities that may arise from the project. In particular, questions were raised about plans for the St. Mary's Road Bridge.

The public feedback at the St. Norbert Farmers Market was generally positive. Most of the people at the market came from various neighbourhoods in Winnipeg or from the region south of Winnipeg. People tended to ask questions about the project and its impact on residents south of Winnipeg, especially with respect to water levels. Some people also inquired about the compensation legislation recently passed in the Manitoba Legislature. Other questions that were raised included those on the options for recreation and economic development opportunities, access to earth, plans for transportation improvements and plans for the St. Mary's Road Bridge.

Overall, most members of the public recognized the need to expand the floodway and for the project to progress. However, some concerns remained regarding issues largely unrelated to the floodway project.

#### 1.3.6 Stakeholder Meetings

As part of MFEA's commitment to ongoing public consultation on the project, the following meeting and consultation opportunities were undertaken since August, 2004.

Table 1.3-6
MFEA Stakeholder Consultation Meetings

Date	Location	
Tuesday, July 27, 2004	Presentation to the Rotary Club of St. Boniface/St. Vital	
Thursday, September 2, 2004	Presentation to the Red River Basin Commission	
Monday, September 13, 2004	Presentation to Recreation Stakeholders	
Monday, September 13, 2004	Presentation to the Manitoba Federal Liberal Caucus	
Wednesday, September 15, 2004	Drainage Meeting with municipal representatives and residents of RM	
	of Springfield and RM of Taché	
Thursday, September 16, 2004	Consultation with representatives from Peguis First Nation	
Wednesday, September 22, 2004	Presentation to the Manitoba Chapter of the Canadian Water	
	Resources Association	
Thursday, September 30, 2004	MFEA Luncheon/Red River Basin Commission – Keynote Address	
Tuesday, October 19, 2004	Viewing of the Floodway Outlet Control Structure Model for	
	representatives from the Town of Selkirk and the Rural Municipalities	
	of St. Andrews, St. Clements, West St. Paul, East St. Paul and	
	Springfield.	
Tuesday, October 19, 2004	Viewing of the Floodway Outlet Control Structure Model for	
	representatives from the Department of Fisheries and Oceans,	
	Canadian Environmental Assessment Agency and Infrastructure	
	Canada	

#### Tuesday, July 27, 2004

#### Presentation to the Rotary Club of St. Boniface/St. Vital

This presentation was made by Doug McNeil and included the following topics: Red River basin description, history of flooding, existing major flood control works, the 1997 flood and the floodway expansion components. Approximately 18 Rotary members attended. It was held at the Niakwa Golf Club, 620 Niakwa Road.

#### Thursday, September 2, 2004

#### **Presentation to the Red River Basin Commission**

**Stakeholder Group:** Red River Basin Commission

**Date of Presentation:** September 2, 2004

Winnipeg City Hall

**Attendees:** MFEA Representatives

EA Study Team

Red River Basin Commission Membership

Municipal Stakeholders

Total Attendees: 35

#### **Key Discussion Points:**

- MFEA presented an update on the project's progress and highlighted a number of key features, including:
  - additional efforts to protect groundwater
  - improvements to floodway drainage structures
  - reductions in land acquisition requirements
  - highway bridge improvements
  - commitment to ongoing public consultation process including additional public open houses and information booths
  - updated project timelines related to the review of the Environmental Impact Statement
- In response, Red Basin Commission members asked a number of guestions, including:
  - What plans do we have to incorporate recreation opportunities into the project?
  - How does MFEA plan to ensure rural communities benefit from the floodway expansion project?
  - What is the status of the compensation plan unveiled by Manitoba earlier in the year?
  - How can we be sure that there will be no negative impact on groundwater supplies?
  - What is the project's expected impact on riverbank erosion?
  - How soon do you expect to begin construction?

#### MFEA Response:

MFEA confirmed their plans to incorporate recreation opportunities into the project and referenced the call for expressions of interest that was issued earlier in the year. MFEA highlighted ongoing discussions with recreation stakeholders about the idea of a four-season greenway trail and possible improvements to the current ski-hill. MFEA stated their decision not to proceed with any recreation ideas that required water in the floodway.

With regard to rural communities around Winnipeg, MFEA highlighted their sensitivity to the needs of rural residents. In particular, MFEA highlighted their efforts to redesign the project to protect groundwater and improve drainage capacity – two key elements for rural economies. In addition, MFEA highlighted the benefits of new and improved bridges for rural residents and employment opportunities associated with the project's construction. Recreation opportunities and some improved flood protection were also sited as positive impacts for rural economies.

MFEA noted that the vast majority of their public involvement program had been geared to rural concerns and indicated their plan to maintain an ongoing dialogue with rural residents beyond the environmental review process.

With regard to groundwater supplies, MFEA said they were confident the decision to scale back plans to deepen the current floodway would protect the current groundwater conditions. That said, MFEA commented that they anticipate there may be some short-term, isolated groundwater effects – particularly related to bridge construction. To that end, MFEA has established a mitigation fund of approximately \$10 million to address these if they occurred.

MFEA stated their support for Manitoba's new compensation law and highlighted improvements that had been made as a result of the public consultation process. The law was passed by the Legislature in June and is awaiting Royal Proclamation.

Riverbank erosion has been identified as a top priority – particularly north of the floodway outlet structure. MFEA plans to make specific investments to protect the riverbanks north of the outlet structure. More specifically, rip-rap and other erosion control measures may be applied for more than 1km north of the outlet.

MFEA is also looking at making some investments to combat erosion around the inlet structure. Riverbank erosion within the City of Winnipeg is beyond MFEA's mandate. Furthermore, MFEA suggested that the plan to not operate the floodway in the summer during construction will give engineers an opportunity to study the impacts of summer operation as it relates to riverbank erosion.

With regard to the project schedule, MFEA stated that the cooperative environmental review process was proceeding according to plan and that federal and provincial officials were working well together. It is expected that construction will commence in summer 2005.

#### Monday, September 13, 2004

#### **Presentation to Recreation Stakeholders**

**Stakeholder Group:** Rivers West Floodway Trail Coalition

**Date of Presentation:** September 13, 2004

Grand Forks, North Dakota

Attendees: Lorna Hendrickson, Rivers West

MFEA Representative Municipal Councilors

Members of the Rivers West – Floodway Trail Coalition

Total Attendees: 45

#### **Key Discussion Points:**

• MFEA presented an update on the project's progress and highlighted a number of key features, including:

- Current status of environmental review process and project timelines
- additional efforts to protect groundwater and improve drainage structures
- reductions in land acquisition requirements
- highway bridge improvements
- commitment to ongoing public consultation process including additional public open houses and information booths
- MFEA plans to facilitate recreation opportunities in association with the project and efforts that have been undertaken since the March 2004 call for expressions of interest
- In response, participants asked a number of questions, including:
  - How does MFEA plan to coordinate their efforts to ensure recreation stakeholders are included in the project's design process?
  - Has MFEA earmarked any money to fund recreation ideas associated with the floodway expansion?
  - Does MFEA see any similarities between the greenway plans being developed in Grand Forks and in Winnipeg?
  - Have we ever considered moving the current location of Duff Roblin Park to the inlet control structure site?
  - Are there any plans to operate the floodway regularly in the summer months?
  - Is there an opportunity to reuse the excavated earth to build up Springhill Winter Park or construct another ski-hill?

#### MFEA Response:

MFEA recognized the need to involve recreation stakeholders in the project's pre-design phase and reaffirmed a willingness to ensure that project engineers worked closely with the coalition on the greenway's design. MFEA indicated their intent to formalize a working group of stakeholders and consider the establishment of recreation officer within MFEA to help manage the initiative.

That said, MFEA re-stated the basic point that the purpose of the project was to provide flood protection for Winnipeg and any recreation plans would be considered secondary to that main goal.

With regard to funds for recreation, MFEA stated that no final decisions had been made to allocate money for recreation development as the project was still in a pre-design phase.

The presentation to recreation stakeholders was made during a bus trip to Grand Forks to view the integration of recreation and flood protection measures there. MFEA highlighted a number of similarities between the two situations, particularly as it related to public consultation and the need to integrate recreation planning during the project's design and construction – not after.

That said, MFEA highlighted some differences between the two projects, particularly the fact that the Grand Forks project was being undertaken in an urban setting (downtown Grand Forks) as opposed to a rural setting in Manitoba (outskirts of Winnipeg) and that no land would need to be purchased by MFEA to facilitate any recreation activities. In Grand Forks, many urban properties had to be expropriated to facilitate increased flood protection and recreation development – increasing the project's cost.

MFEA stated that there are no current plans to move Duff Roblin Park. MFEA confirmed that there had been some discussions with Springhill Winter Park regarding the expansion of their facility. These discussions were in an early stage and MFEA was waiting to hear back from the ski-hill operators regarding their plans.

With regard to summer operation, MFEA stated that the operation of the floodway would remain the responsibility of the Manitoba Water Stewardship Department. MFEA has recommended that there be no summer operation of the floodway during construction unless there is an emergency. Future plans to operate the floodway in the summer would be the subject of a separate environmental review process.

#### Monday, September 13, 2004

#### **Presentation to the Manitoba Federal Liberal Caucus**

**Stakeholder Group:** Manitoba Federal Liberal Caucus

**Date of Presentation:** September 13, 2004

Office of Raymond Simard, MP

**Attendees:** Ernie Gilroy – MFEA CEO

Raymond Simard, Manitoba Caucus Chair

Anita Neville, MP Hon. Reg Alcock, MP Senator Sharon Carstairs

#### **Key Discussion Points:**

- MFEA presented an update on the project's progress and highlighted a number of key features, including:
  - additional efforts to protect groundwater
  - improvements to floodway drainage structures
  - reductions in land acquisition requirements
  - highway bridge improvements
  - commitment to ongoing public consultation process including additional public open houses and information booths
  - updated project timelines related to the review of the Environmental Impact Statement
  - status of project funding
  - additional partnership opportunities including recreation activities
- In response, Caucus members:
  - Reaffirmed their support for the project and the need to begin construction as soon as possible
  - Renewed their interest in ensuring Canada's contribution to the project was regularly recognized and highlighted
  - Inquired about the status of federal environmental review process
  - Encouraged MFEA to continue to be inclusive throughout the public consultation process

#### MFEA Response:

MFEA reassured the Caucus that every opportunity was being taken to highlight Canada's contribution to the project. Additional opportunities would be presented in the coming months as the project moves forward. MFEA made a commitment to work with Caucus to ensure these opportunities were properly coordinated.

MFEA stated that the cooperative environmental review process was proceeding according to plan and that federal and provincial officials were working well together. MFEA said they would keep the Caucus updated on the project's timelines and reaffirmed that things appear to be on track for a summer 2005 construction start.

MFEA confirmed plans to continue with an extensive public involvement process even beyond the environmental licensing process. MFEA presented a more detailed schedule of plans for the current 4<sup>th</sup> Round of Public Consultation – which included more open houses, public information booths and direct meetings with relevant stakeholders.

#### Wednesday, September 15, 2004

## Meeting on Drainage with municipal representatives and residents of RMs of Ritchot, Springfield and Taché

A public meeting was held to review the Floodway embankment openings and their hydraulic impacts, and specifically the drainage drop structure on the east side of PTH#59 at Prairie Grove Road. The purpose was to deal with the issues and questions raised with respect to flood levels in the floodway as compared to flood levels above the prairie. The meeting was attended by municipal elected officials and residents of the RMs of Springfield, Tache and Ritchot.

#### Thursday, September 16, 2004

#### **EIS** consultation with representatives from Peguis First Nation

Peguis First Nation Offices 300-286 Smith Ave., Winnipeg, MB

#### Attendees:

Peguis First Nation:

Debbie Burka, Earl Stevenson, Louis Sinclair

#### MFEA:

Ernie Gilroy, Doug McNeil, Jim Thomson, Gus Fiorino, Ronuk Modha, Doug Peterson

#### Others:

Keith Grady, Infrastructure Canada

The purpose of the meeting was to provide the Peguis representatives with an understanding of the project and environmental effect as provided in the EIS filed on August 3, 2004.

Ernie Gilroy provided opening remarks and status of MFEA commitments from June 28, 2004 meeting with Peguis First Nation.

Earl Stevenson and Councilor Louis Sinclair provide initial comments.

Doug Peterson led a discussion of the EIS filed on August 3, 2004. The September 8<sup>th</sup> presentation to TAC was used as a guide. The focus of the discussion was on environmental effects of the project and potential impacts on Peguis First Nation.

Debbie Burka and Jim Thomson discussed the employment opportunities for First Nations related to the project.

Earl Stevenson was asked to provide specific comments on potential effects on Peguis First Nation once he had an opportunity to full review the EIS.

#### Wednesday, September 22, 2004

#### EIS presentation to the Manitoba chapter of the Canadian Water Resources Association

This presentation was made by Doug Peterson and included the following topics: Background, Need and Benefits of Project, Environmental Review Process, Environmental Impact Statement Overview, Approach of the EIS, Public Involvement, Assessments and Next Steps. Approximately 50 people attended. It was held at the Holiday Inn South, 1330 Pembina Highway.

#### Thursday, September 30, 2004

#### **Keynote Address at Red River Basin Commission / MFEA Luncheon**

On Thursday, September 30, 2004 the Red River Basin Commission, in collaboration with the Manitoba Floodway Expansion Authority, sponsored a luncheon to wrap up the 4<sup>th</sup> Round of Public Consultation on the Floodway Expansion Project. The highlight of the luncheon was a keynote address by Ernie Gilroy, CEO of MFEA.

All of the stakeholders with whom MFEA has consulted with over the past ten months were invited to the luncheon. All together approximately 120 individuals attended the luncheon to hear Mr. Gilroy speak.

The theme of the speech was "Thank You", and Mr. Gilroy took a significant amount of time thanking all of those groups and individuals that have participated in the public consultation process.

After the conclusion of the speech and during lunch, Mr. Gilroy answered questions on the project at each of the tables and discussed the project with guests. Mr. Gilroy also answered a number of questions raised by guests in front of the entire audience.

At the beginning of the luncheon, MFEA also displayed a PowerPoint presentation regarding the history of the flooding in the Red River Valley, the history of the floodway, the benefits of an expanded floodway and general project overview.

During the luncheon, MFEA also displayed a video of a documentary that was taken during the 1950s after the disastrous 1950 flood in Winnipeg. Significant interest was expressed in the video by the public, and the video helped to reinforce the importance of flood protection measures to protect the residents of Winnipeg.

Manitoba Floodway Expansion Authority





## YOU ARE INVITED!

The Red River Basin Commission in conjunction with the Manitoba Floodway Expansion Authority is hosting a wrap-up luncheon to mark the conclusion of MFEA's Round 4 Public Consultation Process.

On:

Thursday, September 30, 2004 11:30 AM

Keynote Address by Ernie Gilroy, CEO (MFEA)
At the:

Clarion Hotel & Suites (Polo Park) 1445 Portage Avenue Winnipeg, Manitoba

Seating space is Limited Free parking in hotel parkade

RSVP: (204) 945-2819 before Wednesday, September 22, 2004 at 4 PM

### KEYNOTE ADDRESS

## THE MANITOBA FLOODWAY EXPANSION AUTHORITY / THE RED RIVER BASION COMMISSION LUNCHEON

Ernie Gilroy, CEO of the Manitoba Floodway Expansion Authority

Thursday, September 30

Clarion Hotel & Suites (Polo Park) 1445 Portage Avenue Winnipeg, Manitoba

#### INTRODUCTION

- Thank you very much. It is a pleasure to be here today.
- I want to thank Mr. Harold Taylor and the Red River Basin Commission for all the good work they are doing for the people and environment of this region.
- You are a success story for Canada/US relations and the Authority looks forward to working with you in the future.
- As most of you know, we are here today to wrap up the fourth round of a public consultation process that began last January.
- Since that time, the Authority has been listening to Manitobans about the expansion of the Red River Floodway.
- The floodway is a proud part of our history in Manitoba. And, it is a critical element to our future success. Its expansion is one of the largest infrastructure projects we have ever seen in Manitoba.
- Early on we recognized the importance of listening to Manitobans and keeping them informed about the project every step of the way.
- That's why we made a conscious decision to present our plans to the public in the early stages of development. We paid particular attention to rural concerns and environmental principles.

- We chose not to file our final Environmental Impact Statement until after we had gone out to the public. We organized four separate rounds of public consultation – each round was unique and each one more detailed and precise than the previous.
- We have had over 250 hours of stakeholder meetings, 45,000 hits on the web site, sent out more than 4000 progress reports and made more than 40 presentations to rural municipalities. More than 1200 people attended 13 open houses in Oakbank, Dugald, Selkirk, East Selkirk, St. Norbert, Morris and Winnipeg.
- We had two open houses this week alone Monday in Lorette and last night in East St. Paul. On Saturday we will be hosting another at the Engineering Building at the University of Manitoba.
- While there, you can view a demonstration of the Floodway Outlet model we developed for residents north of Winnipeg.
- Earlier this month we set up booths at the St. Norbert Farmers Market, the Selkirk Mall and at St. Vital Centre. It was a great way to talk to people one-to-one about our plans.
- These activities emphasize our commitment to meaningful public consultation. Furthermore, it has helped make our project better.

### Why Expand the Floodway

 I don't have to tell the people in this room why we need to expand the floodway. Anyone who lived through the 1997 Flood of the Century knows the answer.

- We came within inches of a major catastrophe that year.
- Had the floodway failed, tens of thousands of residents and businesses would have experienced billions of dollars in economic losses and untold environmental damage.
- In its aftermath, Manitobans rightfully called for more flood protection. <u>And, governments acted.</u>
- Canada and Manitoba invested over \$110 million in rural communities to strengthen flood protection. Today, Ritchot, Niverville, Morris, Ste. Agathe and other communities are better protected.
- Disaster assistance dollars were dispersed. And, the International Joint Commission made recommendations to make sure we never come that close again.
- The 1997 Flood was the wake up call for a new generation of Manitobans – the same way the 1950 flood was for our parents and grandparents.
- "We can't afford another wake-up call".
- Recent events have reinforced the need to act. Unpredictable weather patterns are playing havoc throughout the world.
- We remember the forest fires in the Okanagan last year.
   Florida and the Caribbean have been battered by flooding and four hurricanes in a month.

- We have experienced drastic weather patterns here at home too – from drought conditions in northern Manitoba last year to very wet summer this year. Many are concerned today about what a full water table will mean for potential flooding next spring.
- All of this points to the need to be prepared. We don't have a lot of time before it might be too late.
- But when it comes to Red River flooding, we have a bit of an advantage. When know the big flood is coming - and we know exactly where the water will go. Our challenge is to do something about it.
- The Floodway expansion project is a major step in preparing for the inevitable and protecting our children and our grand children for years to come.

### What I should be talking about!

- I had originally thought I would talk to you today about the details of the project.
- I was going to tell you about how it will protect Winnipeg and the surrounding area from water flows almost twice the size of 1997.
- I was going to go on at length about the \$12 billion in damage the floodway will save our provincial economy during the big one - not to mention all the great new bridges we are building for you, the jobs we are creating, the opportunities for aboriginal peoples and drainage improvements for farmers.

- And, I was going to get into the 450,000 residents and businesses that will be protected from the 1 in 700 year flood we are building for – including this hotel.
- I will save that all for another time. I think I can sum it up with this though.
- The hard fact is that a 700 year flood with current floodway would be a disaster like we have never seen before in Manitoba.
- My house and many of yours would be in danger. We would likely be forced from our homes.
- There would be no downtown business district. The nation's transportation system would be disrupted and you can forget about trying to get to the airport during this catastrophic event.

#### THANK YOU

- So instead of reinforcing the need for the project, what I want to do today is take this opportunity to thank you.
- As the CEO of the Authority, I want to thank all the residents that have taken time out of their day-to-day lives to give us your ideas.
- You have helped shape the future of your communities for generations to come.
- Being CEO of a new Crown Agency is not always easy.
   There are some ups and downs there always are with big projects like this.

- But if I ever find that issues are starting to get too complex, I will occasionally look back to the record of the early 1960s when Manitoba Premier Duff Roblin was considering the construction of the original floodway.
- We look back now and say 'thankfully he had the foresight to build the floodway'. But back then, some critics thought the floodway was an unwise investment.
- They thought that \$63 million for a ditch was too much.
   Some didn't think it would work.
- Today we recognize the decision as visionary. The decision to build the floodway is a defining moment in the history of our province.
- Duff's \$63 million floodway has saved the taxpayers of Manitoba and Canada close to \$10 billion since 1968. It has prevented untold environmental damage. Not a bad investment!
- Today we have another visionary Premier on Broadway. In keeping with the thank you theme, I would like to thank the Premier Gary Doer, Steve Ashton, Minister of Water Stewardship, his government and all MLAs for their leadership in seeing this project through.
- And it is not just Manitoba. We would not be talking about increased flood security without the leadership and funding of the Government of Canada.

- We are lucky in Manitoba to be served by so many distinguished and important members of Parliament over the years.
- Manitoba has a long tradition of strong federal representation in Ottawa and this tradition lives on today with Reg Alcock, Raymond Simard and Anita Neville – all of whom recognize the importance of the floodway project and protecting Winnipeg from a 700 year flood.
- The Government of Canada can be proud of their participation in this project and I applaud their recognition of the floodway expansion as a national infrastructure priority.
- I know our MPs are getting ready for the House session next week and could not be here today, but I know many of their staff is. We thank you for your leadership and hard work.
- I want to thank the many other federal and provincial officials that have been working with us over the past year and a half. Like the floodway, you operate in silence – but your efforts do not go unnoticed.
- While the federal and provincial governments deliver the cash for big projects like this, it is municipal governments that often deal with the day to day consequences. We call them – the details.
- From my years of experience in municipal government, I know that details represent real issues in people's lives.
- I want to thank the municipal officials in the City of Winnipeg for lending us their knowledge and expertise.

- I want to thank Susan Thompson, Glen Murray and former Councilors for their efforts since 1997.
- And, we look forward to working closely with Mayor Katz and the current Council as we move forward. We want to make sure Sam's ball park stays nice and dry during the next big one!
- I see many municipal councilors here today. I want to thank
  the rural municipalities Morris, Macdonald, Selkirk,
  Ritchot, Taché, Springfield, St. Clements, East St. Paul, St.
  Andrews and West St. Paul, all of whom actively
  participated in our public consultation.
- This project is better because of you. In fact, one of the reasons we wanted you to be here today was to break some news to you. And, we wanted you to be sitting down.
- The news is: WE ARE NOT GOING AWAY.
- We will be back to you on a regular basis even after the environmental licensing process is complete and construction begins. "Our public consultation process has no expiry date."
- As a Winnipegger who was raised OUTSIDE the perimeter, I
  want to thank rural residents who occasionally over the
  years have been flooded to save Winnipeg.
- We heard about this sacrifice during your speeches in Howden. We talked one-to-one with you about it Ste. Agathe. And other flooding concerns were raised during meetings in East Selkirk.

- The fact is, rural residents recognize the need to save Winnipeg from Red River floods. What we Winnipeggers need to do in return is recognize what our neighbours are doing for us.
- I am very pleased that the Legislature has passed historic flood compensation legislation for rural residents. This plan learns the lessons of 1997. It provides certainty before a flood hits – not confusion and confrontation after the fact.
- And, as a former insurance guy, I can tell you it is better than any flood insurance package you can find on the market today!
- There are so many other people and groups to thank. I will
  never get to them all because I am very aware of the fact that
  I am the only thing standing between you and your lunch but I do want to briefly mention three more groups.
- First, I want to thank all of the technical staff, engineers, environmental consultants that have assisted us in the process of designing the expanded floodway. Manitoba is home to some of the best and brightest in Canada and this team is no exception. I am very proud of you.
- Second, I want to thank the many stakeholder and special interest groups we met with over the last 10 months – even our critics. We have talked about everything from groundwater & ski hills to erosion control & labour.
- We have listened and done our best to inform. We have not been all things to all people, but we have made many of the improvements you suggested. We are all better off for your participation.

- And finally, I want to thank all the individuals that attended our public meetings.
- I think of the retired farmer who told me how his groundwater supply was cut in half when the first floodway was built. He wanted to make sure it wouldn't happen again.
- When he read about our decision to widen the floodway instead of deepen it he called to thank us for listening. We told him we were just doing our job.
- I think of Springfield residents who presented us with a
  petition to design the Highway 15 Bridge to Dugald as a four
  lane structure. It was one of our first public meetings. They
  were worried about highway safety. Last month, we
  delivered. The PTH 15 Bridge will be designed as a four
  lane structure. (recognize Minister Lemieux)
- I think of the residents in MacDonald that are literally volunteering their time to help us design the west dike. (recognize Councillor Dobrowolski)
- And I think of Lorna Hendrickson who is here today and a coalition of interested Manitobans who had a vision about using the floodway for recreation purposes. It is an innovative idea in the spirit of the floodway itself.

#### HISTORY OF FLOODS

You know, when people find out I work the floodway, they
usually offer their story from 1997. We all have pretty fresh
memories of that time.


- I will always remember the hard work and dedication of the military personnel and people from across Canada that came to help us. They worked side by side with Manitobans in a full scale effort to protect our homes and communities.
- They reinforced another point. The 1997 flood was not just a Manitoba event. Canadians from coast to coast remember it too.
- But I think the people that appreciate the floodway the most are the people who were here for the 1950 flood.
- I remember a friend telling me about how he watched the primary dyke in Winnipeg collapse under a "dirty brown wall of water". The devastation he described on the streets where we live today was hard to believe, but the images of the time are harsh reminders of nature's force.
- Today, we plan share with you a very real treasure. Recently, our staff came across a tape of the 1950 flood.
- Ironically, a local resident was cleaning out their basement and preparing for flood water in 1997. While he was doing that, he came across a VHS tape.
- He gave a copy to one of our engineers, who at the time was working for the City of Winnipeg. Only last week, we came across the tape again and may be able to share a bit of a silent movie with you over lunch.
- The 1950 flood was a lot smaller than 1997 but caused much more damage. There was no floodway in 1950.

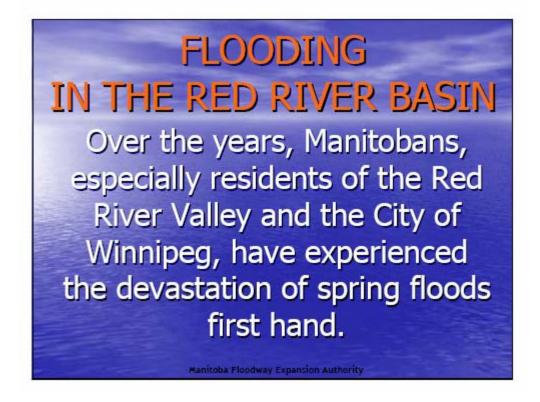
- And as big as 1997 was it is not close to the record. The 1826 flood was 40% larger!
- The 1826 flood will happen again and the current floodway could not handle it.
- We would have to flood parts of Winnipeg or the dam would break. Thousands of homes and businesses would be sacrificed. The economic hit would be between \$5-10 billion. The environmental damage would be untold.
- The new floodway will protect us from an 1826 flood and more.


#### CONCLUSION - MOVING FORWARD


- · And that brings us back to today.
- Ten months from today, we will be in the ground —
  constructing the new floodway. Like the first one, it will be
  an engineering marvel a "Made in Manitoba" innovation.
- I want to reassure you that we know we are in a race against the clock. I see it as my job to get this new floodway built before the next big flood hits – and I hope it never does.
- In fact, I think it is safe to say that you are looking at the only person in Canada spending over \$600 million on something I hope to never use!
- The Red River is synonymous with our history in Manitoba.
   First Nations, Metis and generations of immigrants have prospered from its abundance.


- But history tells us that what the river gives us it can also take away. Floods are a serious business. And sometimes, they can be a deadly business.
- Floods ruin businesses, destroy property and devastate the environment.
- But history also shows that no matter how many billions are lost, the human spirit of innovation, compassion and perseverance will prevail.
- As the slogan for the 1997 Flood says "The Red Fought Hard but we Fought Harder"
- That is what we are doing with the floodway. Thanks to people in this room - and the thousands of others that are helping us along the way - we are putting our knowledge to work so our children never have to tell their kids how they lost their home to the Red River
- So one day, when this new floodway spares that next generation – you can all be proud.
- Thank you for coming today and I look forward to working with you all in the years ahead.







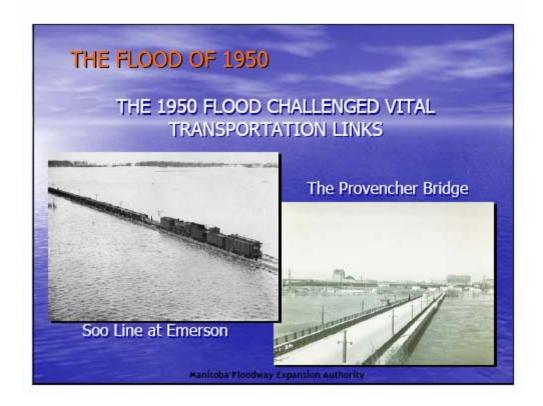


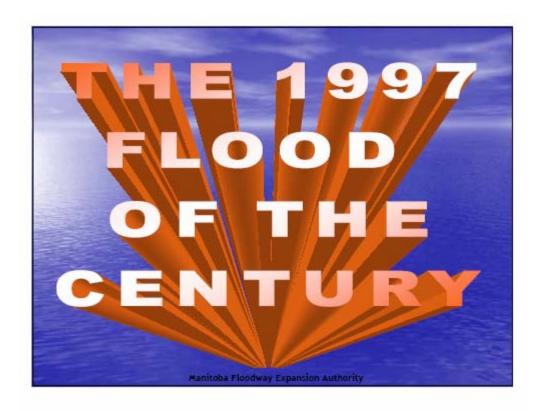


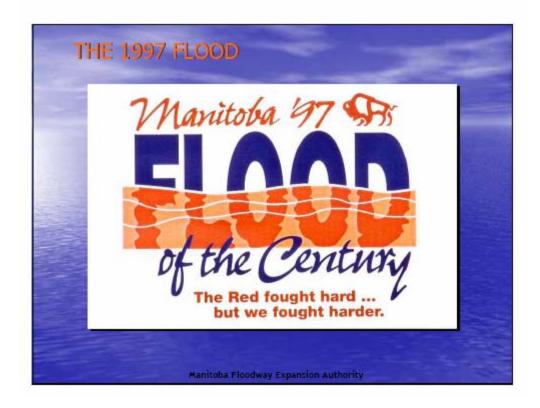

















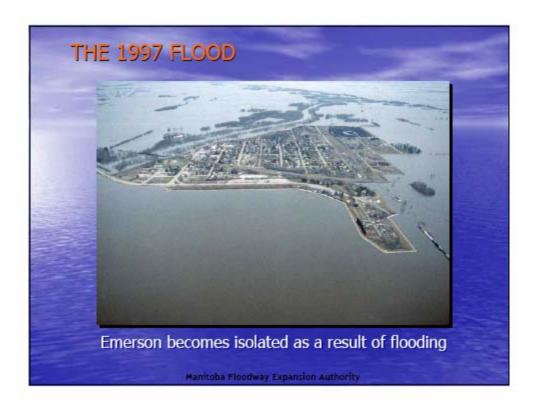















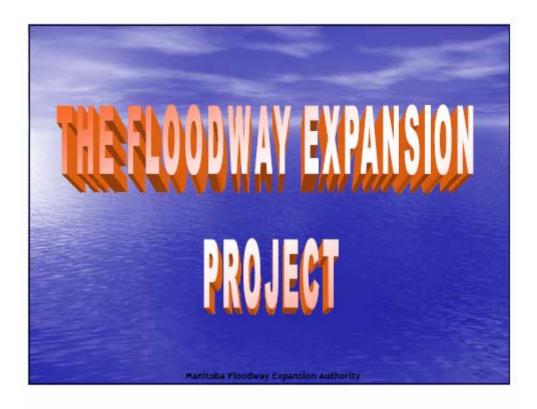
### INTERNATIONAL JOINT COMMISSION

- In the aftermath of the 1997 Flood of the Century, the International Joint Commission (IJC) reviewed flood protection.
- The IJC recommended that to ensure public safety, the city, province and Canadian governments focus immediate action on designing and implementing measures to protect Winnipeg.

Manitoba Floodway Expansion Authority

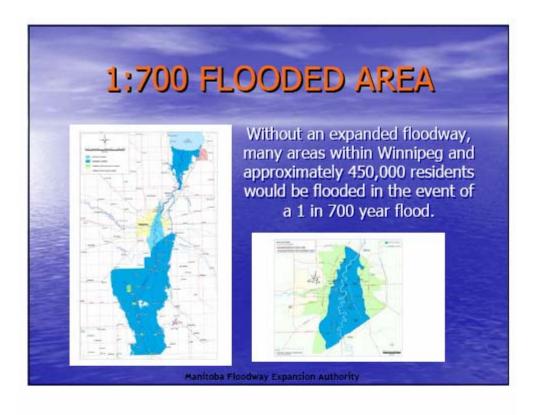
## INTERNATIONAL JOINT COMMISSION

- Although significant, the Flood of the Century was dwarfed by the flood of 1826
   – which was 40% larger and Manitoba's largest recorded flood.
- It is estimated that a repeat of an 1826 level flood would result in \$5 billion in damages.



# THE EXPANDED FLOODWAY WILL...


- Provide protection against a 1 in 700 year flood.
- Protect an additional 450,000 residents who otherwise would be flooded during a 700 year flood.
- Protect against in excess of \$12 billion in damages from a 700 year flood.
- Protect against significant environmental devastation that would occur in the event of a 700 year flood.





## INCREASED CAPACITY

The project will increase the amount of water diverted around Winnipeg during major floods by increasing the capacity of the floodway from 1,700 cubic metres (60,000 cubic feet) of water per second to 4,000 cubic metres (140,000 cubic feet per second), this would fill the Pan Am Olympic size pool!




## CONSTRUCTION SEQUENCE


- Construction to occur in at least four segments to minimize time spent in any given location.
- Construction sequence will start at upstream end of Floodway Channel (near control structure) and progress downstream to Floodway Outlet.

















## **PUBLIC CONSULTATION**

- Since January 2004, MFEA has been listening to Manitobans about the project.
- Since that time, 13 open houses have been held and extensive consultations have taken place.
- Over 250 hours of stakeholder meetings in eight months.
- The consultations have helped to shape and improve the project.

## PROTECTING GROUNDWATER


To address concerns raised by local residents, municipalities and agricultural producers, MFEA has scaled back plans to deepen the floodway channel from up to six feet to no more than two feet.

Manitoba Floodway Expansion Authority

## IMPROVING TRANSPORTATION LINKS

Bridge modifications:

- 6 highway and 6 railway
- PTH 15 bridge to be designed to 4-lane structure
- Combination of replacement and retro-fit



Manitoba Floodway Expansion Authority







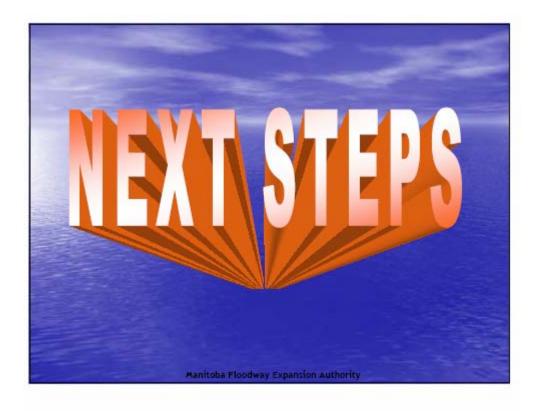


# ENVIRONMENTAL REVIEW PROCESS

- Before construction can begin, the project is required to receive environmental approvals from Manitoba and Canada.
- As part of the environmental review process, MFEA has initiated an independent environmental review that consists of the following requirements:
  - Preparing an independent environmental impact assessment (submitted in August, 2004).
  - Receiving a license under the provincial Environment Act.
  - Receiving Federal environmental authorization.

# ENVIRONMENTAL REVIEW PROCESS

- Under the Canada-Manitoba Agreement on Environmental Assessment Co-operation, Canada and Manitoba have agreed that both governments will participate in a co-operative review of the project.
- This process will include the Manitoba Clean Environment Commission hearings.





#### Tuesday, October 19, 2004

## Demonstration of the Floodway Outlet Control Structure Model for officials from the Department of Fisheries and Oceans

University of Mantioba Hydraulics Testing and Research Facility Rm 240, Engineering Building

#### Attendees:

Representatives of the Department of Fisheries and Oceans, Canadian Environmental Assessment Agency and Infrastructure Canada.

#### MFEA:

Doug McNeil, Doug Peterson, Brian Peter

The purpose of this meeting was to provide an opportunity for representatives from this department to view a demonstration of the Floodway Outlet Control Structure model.

#### Tuesday, October 19, 2004

Demonstration of the Floodway Outlet Control Structure Model for representatives from the Town of Selkirk and the Rural Municipalities of St. Andrews, St. Clements, West St. Paul, East St. Paul, and Springfield

University of Manitoba Hydraulics Testing and Research Facility, RM 240, Engineering Building

#### Attendees:

Representatives from the Town of Selkirk and the RMs of St. Andrews, Springfield, West St. Paul and St. Clements.

#### MFEA:

Doug McNeil, David Hurford, and Ronuk Modha

#### Others:

Professor Jay Doering, Head of Civil Engineering, University of Manitoba

The purpose of the meeting was to provide an opportunity to view a demonstration of the Floodway Outlet Control Structure model. Other stakeholders invited to the demonstration were the rural municipalities of St. Clements, West and East St. Paul and Springfield.

Prof. Jay Doering welcomed everybody to the Hydraulics Research and Testing Facillity, provided a summary of the purpose and benefits of the model and proceeded to the demonstrate the model in operation.

#### 1.3.7 Website

#### **EA Study Team**

Information on updating EA information, including Public Open House dates and meeting notes, was completed during August and September as part of Round 4 Consultation activities.

#### **MFEA**

On Friday, September 10, 2004, a list of all the Public Open Houses and the locations of the Public Information Booths was posted on MFEA's website. The website was updated as new information became available on the Project.

#### 1.3.8 Aboriginal Consultation

#### Peguis First Nation

A copy of the EIS was provided to Peguis on August 6, 2004. MFEA requested a meeting with Peguis representatives to provide details on the project and the EIS. A meeting was held on September 16, 2004, at the offices of the Peguis Treaty Land Entitlement Coordinator. Attendees included:

#### **Peguis First Nation:**

Debbie Burka, Earl Stevenson, Councillor Sinclair

#### MFEA:

Ernie Gilroy, Doug McNeil, Jim Thomson, Gus Fiorino, Ronuk Modha, Doug Peterson

#### Others:

Keith Grady, Infrastructure Canada

The purpose of the meeting was to provide Peguis representatives with an understanding of the project and associated environmental effects, as provided in the EIS filed on August 3, 2004. Ernie Gilroy provided opening remarks and status of MFEA commitments from the June 28, 2004, meeting with Peguis First Nation.

Earl Stevenson and Councillor Sinclair provided initial comments. Doug Peterson then led a discussion on the EIS. The September 8<sup>th</sup>, 2004, presentation to the Technical Advisory Committee was used to guide the discussion. The focus of the discussion was on environmental effects of the project and potential impacts on Peguis First Nation. Earl Stevenson was asked to provide specific comments on potential effects on Peguis First Nation once he had an opportunity to review the EIS. Peguis provided initial comments to the Director, Environmental Approvals, on October 12, 2004. Doug Peterson contacted Earl

Stevenson via telephone on October 29, 2004, inquiring when Peguis would be able to discuss details on the potential effects on Peguis First Nation. Mr. Stevenson indicated that further information would be available for submission to the CEC on November 26, 2004.

Debbie Burka and Jim Thomson then discussed the employment opportunities for First Nations related to the project.

#### Manitoba Métis Federation

MFEA continues to work jointly with MMF to develop a Métis Involvement Program, the focus of which is to help understand the effects of the proposed Floodway Expansion project on the Manitoba Métis Community in the project region.