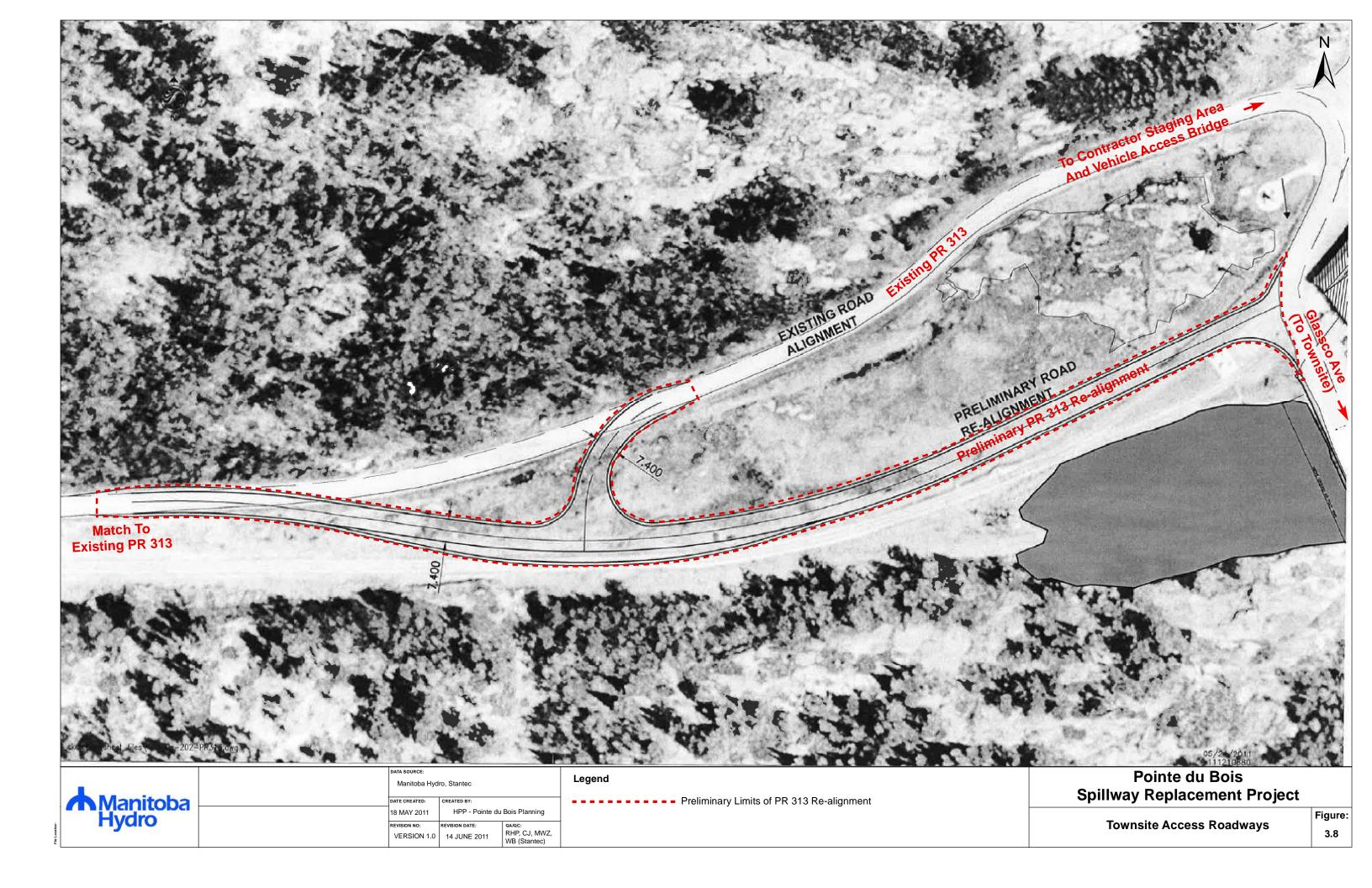
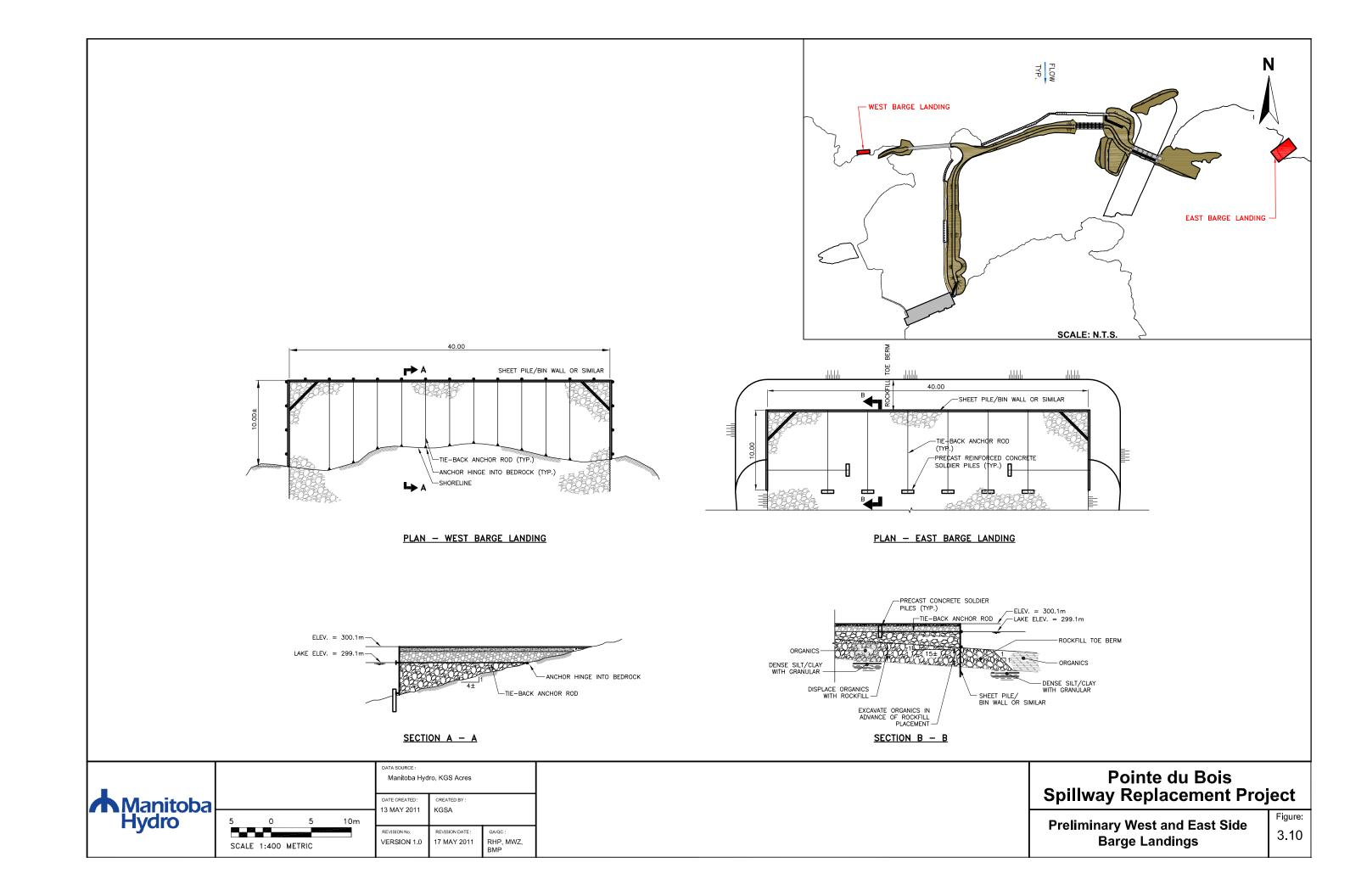


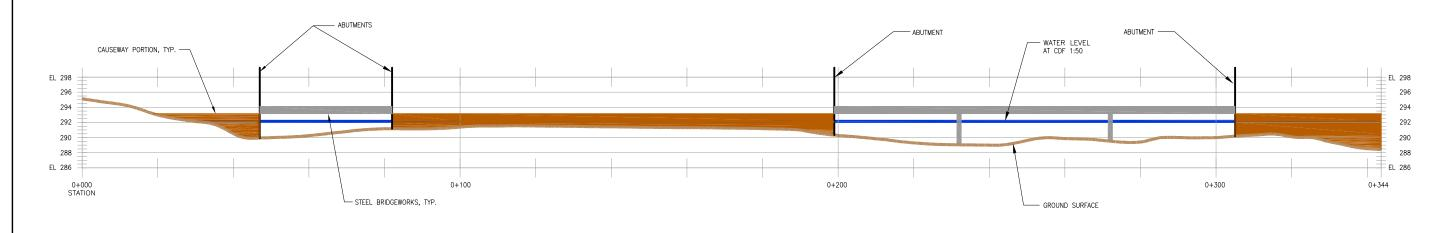
Figure: 3.9

Construction Access Options











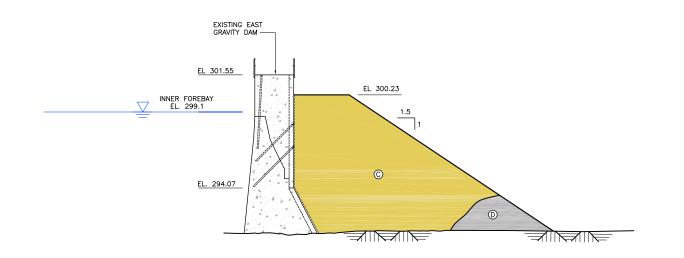
					Manitoba Hydro, KGS Acres		
					DATE CREATED:	CREATED BY:	
)	0	10	20	30m	13 MAY 2011	KGSA	
SCALE	1:1000	METRIC			REVISION No. VERSION 1.0	REVISION DATE: 17 MAY 2011	awac: RHP, MWZ, BMP

DATA SOURCE :

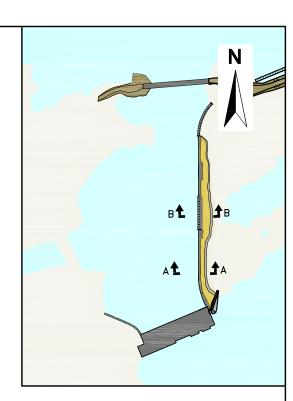
Pointe du Bois Spillway Replacement Project

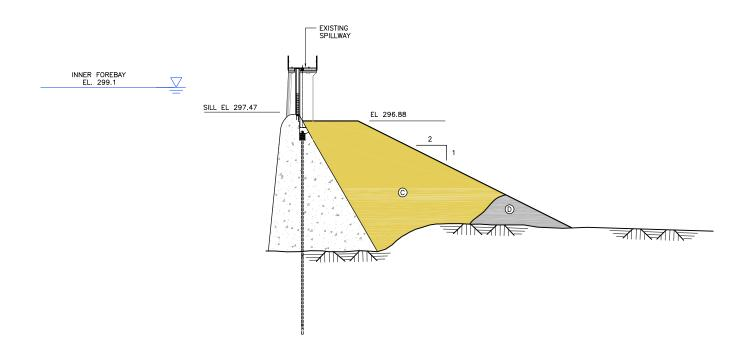
Lower Spillway Shelf Road Access

Figure: 3.11

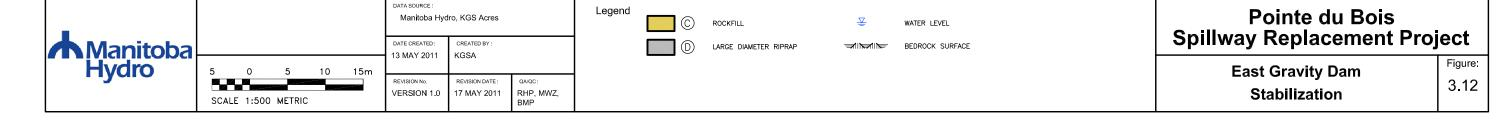


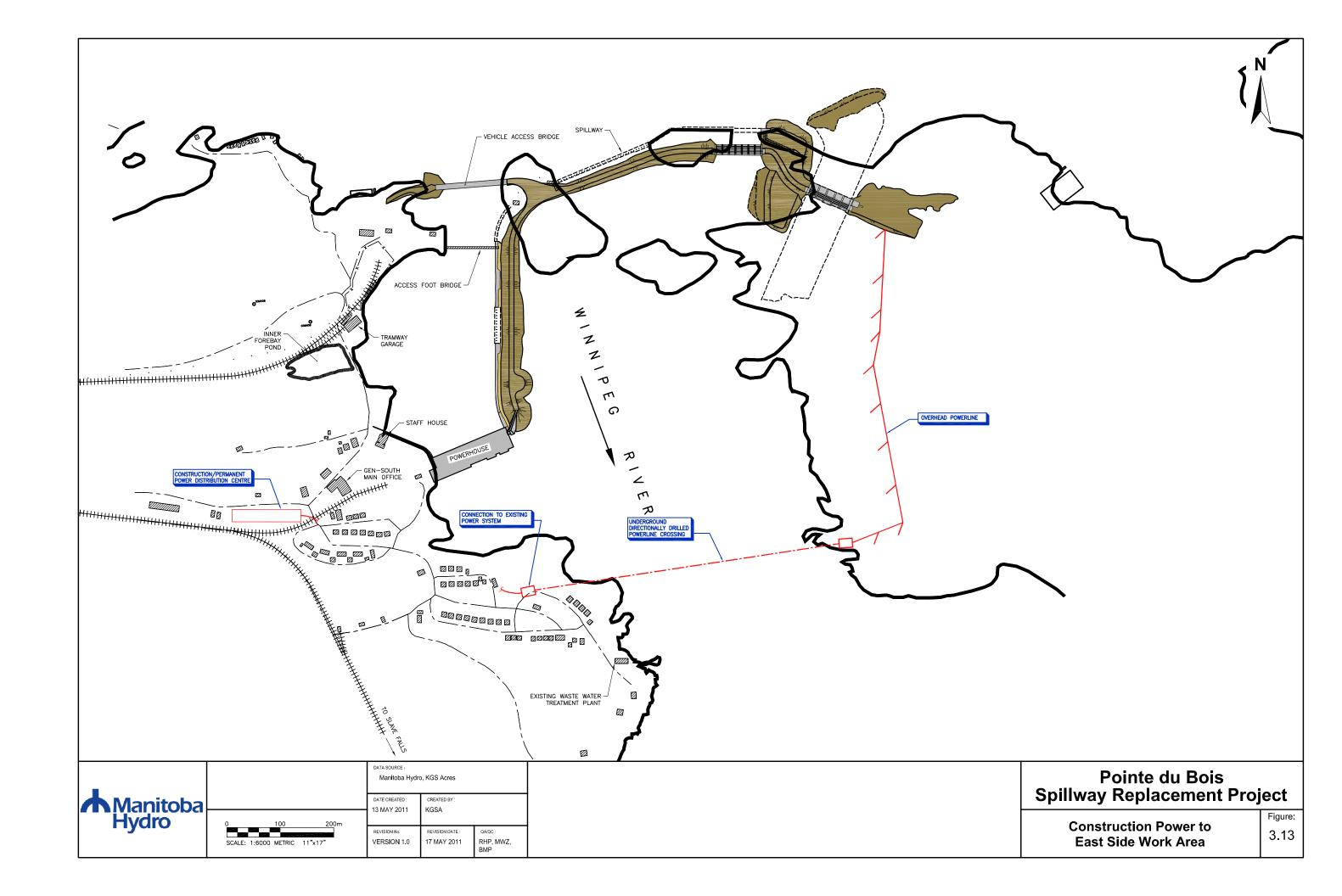


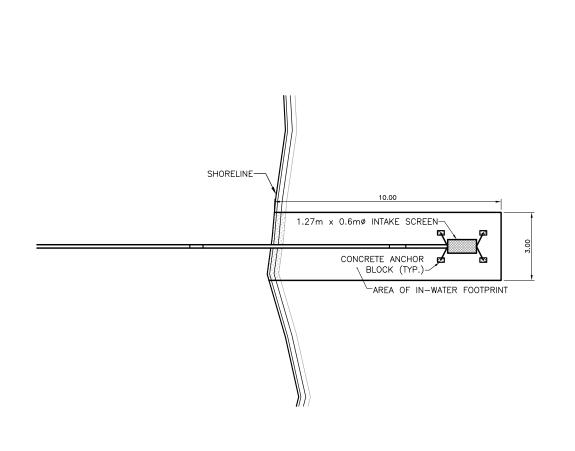


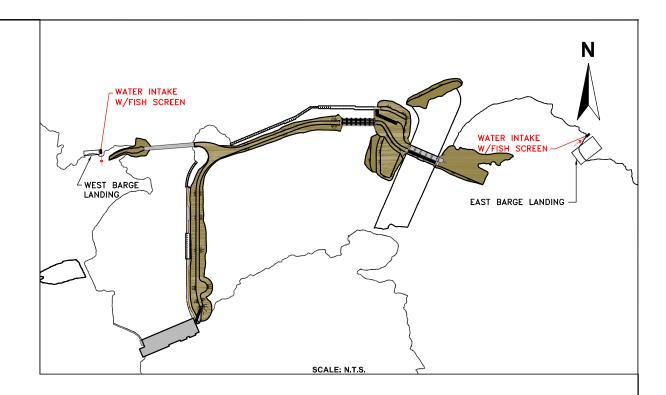


B-B EAST GRAVITY DAM SPILLWAY - TEMPORARY ROCKFILL SUPPORT AT SPILLWAY SECTION

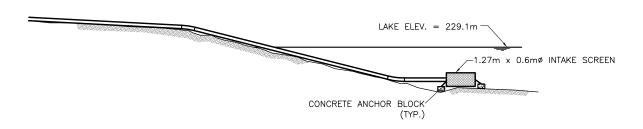








PLAN - WATER INTAKE WITH FISH SCREEN



ELEVATION - WATER INTAKE WITH FISH SCREEN

Manitoba Hydro	
----------------	--

	Manitoba Hydro, KGS Acres		
	DATE CREATED:	CREATED BY:	
2.5 0 2.5m	13 WAT 2011	NOOA	
SCALE 1:150 METRIC	REVISION No. VERSION 1.0	REVISION DATE: 17 MAY 2011	QA/QC: RHP, MWZ, BMP

DATA SOURCE:

Р	ointe du B	Bois	
Spillway	Replacem	ent Project	

East and West Water Intakes and Details Figure: 3.14

