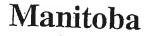
APPENDIX A OPERATING PERMIT

WASTE DISPOSAL GROUND OPERATING PERMIT





Department of Environment

Permit No.: 1 - 015

In accordance with the Waste Disposal Grounds Regulation, made under The Environment Act, The City Of Winnipeg is hereby permitted to operate a Class 1 waste disposal ground facility, to be known as The Brady Road Landfill Site situated, as described in Appendix 1, - in the City of Winnipeg, Province of Manitoba.

THIS OPERATING PERMIT is subject to being AMENDED, SUSPENDED or REVOKED under Section 6 of the Waste Disposal Grounds Regulation.

DEFINITIONS:

In this Operating Permit:

"access road" means a road that leads from a Provincial Trunk Highway, Provincial Road, or municipal road to the waste disposal ground;

"appreciable impulse character" means sound which has a significant amount of impulsive or impact nature, such as hammering, explosions, clanking, or banging. Impulsive or impact sounds are sounds of short duration, usually less than one second, characterized by an abrupt onset followed by a rapid decay;

"A-weighted sound level" means the sound level measured in dBA units with a sound level meter set on the A-weighting network, being a filter designed to approximate the relative sensitivity of the normal human ear to different frequencies of sound;

"cover material" means soil compacted to a thickness of at least 15 cm or other material approved by the Director;

"dB" (decibel) means a dimensionless measure of sound level or sound pressure level, where:"

sound Level = 20 log 10	sound pressure (actual)
	sound pressure (reference)

[&]quot;approved" means approved in writing;

[&]quot;approved treatment facility" means a treatment facility approved by the Director;

"Discontinuing use" means the temporary cessation of the use of an active area for a period of at least 30 days or the permanent cessation of use of an active area;

"hydraulic conductivity" means the velocity of flow of water through the soil;

"leachate" means liquid that has percolated through solid waste, or other permeable matter, and contains soluble, dissolved or suspended materials;

"Leg (energy equivalent level)" means the A-weighted sound level (as decibels {dBA}) of a constant or steady sound, for a stated period, which has an amount of acoustic energy equivalent to that contained in the sound being measured;

" $L_{eq}(1)$ " means the L_{eq} for a one-hour period;

"opacity" means the degree to which emissions reduce the transmission of light and obscure the view of an object in the background;

"particulate matter" means any finely divided liquid or solid matter other than water droplets;

"particulate residue" means that part or portion of an atmospheric emission which is deposited onto a surface;

"predominant discrete tone" means sound (for example a whine or hum) having a one-third octave band sound level which, when measured in a one-third octave band, exceeds the arithmetic average of the sound levels of the two adjacent one-third octave bands on either side of such one-third octave band by:

- 5 dB for such one-third octave band with a center frequency from 500 Hertz to 20,000
 Hertz, inclusive, provided such one-third octave band sound level exceeds the sound
 level of each adjacent one-third octave band; or
- 8 dB for such one-third octave band with a center frequency from 160 Hertz to 400 Hertz, inclusive, provided such one-third octave band sound level exceeds the sound level of each adjacent one-third octave band; or
- iii) 15 dB for such one-third octave band with a center frequency from 25 Hertz to 125 Hertz, inclusive, provided such one-third octave band sound level exceeds the sound level of each adjacent one-third octave band.

THIS OPERATING PERMIT is subject to the following TERMS and CONDITIONS:

GENERAL TERMS AND CONDITIONS

- 1. The Permittee shall direct all solid waste generated within its jurisdiction to this waste disposal ground, or to another site approved by the Director.
- 2. The Permittee shall deposit all solid waste, other than material intended for recycling, in an active area within the waste disposal ground.
- 3. The Permittee shall ensure that signs are posted at prominent locations indicating the hours of operation, and the types of wastes not accepted.
- 4. The Permittee shall ensure that gates are provided for all access locations to the site, and are kept locked when an attendant is not on duty at the gate.
- 5. The Permittee shall ensure that a building of sufficient size, which is suitably insulated, heated, and ventilated to allow all-weather use, is provided on site for landfill personnel.

OPERATIONAL LIMITS, TERMS AND CONDITIONS

- 6. The Permittee shall ensure that all active areas are enclosed with a fence at least 1.8 metres above the highest point of the solid waste in the active area and is constructed in such a manner as to contain the solid waste within the active area.
- 7. The Permittee shall ensure that all solid waste is covered with cover material at the end of each day of operation.
- 8. The Permittee shall ensure that within one week after discontinuing use of an active area, that area is covered with at least 0.5 metres of compacted earth having a hydraulic conductivity not more than 10⁻⁷ cm/sec, and the area graded to minimize the ponding of water on the surface.
- 9. The Permittee shall ensure that no liquid waste or liquid industrial waste is disposed of at this facility unless approved by the Director.
- 10. The Permittee shall ensure that bulky metallic wastes are:
 - i) stored at a designated location above grade within the waste disposal ground;
 - ii) stored for a period not exceeding one year.

- 11. The Permittee shall ensure that:
 - i) recycling activities are carried out in a location separate from the active area(s);
 - ii) containers are provided for all materials being recycled;
 - iii) signs are posted indicating which materials will be accepted for recycling.
- 12. The Permittee shall not emit sound from any part or process of the operation, such that any emission when measured at any point of reception beyond the property lines of the operation, exceeds the following Leq(1) limits:
 - i) subject to sub-Clause 13(ii):
 - a) 60 dBA during the daytime hours of 7:00 a.m. to 10:00 p.m., local time; or
 - b) 50 dBA during the nighttime hours of 10:00 p.m. to 7:00 a.m., local time;
 - ii) when subjective evaluation or measurements indicate that the sound has an appreciable impulsive character or a predominant discrete tone:
 - a) 55 dBA during the daytime hours of 7:00 a.m. to 10:00 p.m., local time, or
 - b) 45 dBA during the nighttime hours of 10:00 p.m. to 7:00 a.m., local time.
- 13. The Permittee shall not emit particulate matter from the operation such that the particulate matter:
 - exhibits a visible plume with an opacity of greater than 5 percent when measured at any point beyond the property line of the operation; or
 - ii) results in the deposition of visible particulate residue at any point beyond the property line of the operation.
- 14. The Permittee shall not emit odour from any part or process of the operation such that any emission is detectable when measured at a point of reception beyond the property line of the operation when one volume of odorous air is diluted with one equal volume of odour-free air.
- 15. The Permittee shall ensure that:
 - i) waste or leachate is contained within the boundary of the waste disposal ground site and does not contaminate any body of water, or groundwater;
 - ii) leachate collected from the site is disposed of in an approved treatment facility.

- 16. The Permittee shall not permit scavenging.
- 17. The Permittee shall ensure that all active areas developed subsequent to the issue date of this permit are located a minimum of 100 metres from the property line of any adjacent property.
- 18. The Permittee shall implement and maintain a program, subject to the approval of the Director, for cleanup of litter on access roads, surrounding property, and along site boundary fencing.
- 19. The Permittee shall install monitoring facilities secure from traffic and equipment to monitor leachate production, groundwater contamination, and methane gas migration.
- 20. The Permittee is hereby exempt from subsection 8(b)(i) of Manitoba Regulation 150/91, with respect to any public roads which, as at the date of this operating permit, are within 100 metres of the waste disposal ground.
- 21. The Permittee is hereby exempt from subsection 8(b)(iii) of Manitoba Regulation 150/91, with respect to:
 - a) bodies of surface water which, as at the date of this operating permit, are within 1 kilometre of the waste disposal ground and
 - b) on-site surface drainage bodies of water.

LICENCING REQUIREMENT

22. The Permittee shall within one year of the issuance of this Operating Permit, file a proposal for an Environmental Licence, pursuant to the Environment Act, with Manitoba Environment.

Date: October 13, 1993

David L. Wotton

Director

Winnipeg Region

Environmental Operations Division

LEGAL DESCRIPTION OF BRADY ROAD LANDFILL SITE STATUTORY DECLARATION OF EDWARD BARRIE FLOWER, MANITOBA LAND SURVEYOR

THIS IS TO CERTIFY THAT:

- A) The lands described in B), C) and D) herein comprise the BRADY ROAD LANDFILL SITE and are shown bordered in a heavy broken line on Miscellaneous Plan No. APFG 7341/1, hereto attached.
- B) THE CITY OF WINNIPEG is the <u>registered owner</u> of the following described lands:

FIRSTLY: All that portion of Lot 95 in the Outer Two Miles of the Parish of Saint Norbert, in Manitoba, which lies to the West of the Western limit of a survey, the plan of which is registered in the Winnipeg Land Titles Office as Number 24391 (Part Certificate of Title No. J 38289).

SECONDLY: All that portion of Parcel A which Parcel is shown on a plan of survey of part of Lots 92 and 93 in the Outer Two Miles of the Parish of Saint Norbert, in Manitoba, filed in the Winnipeg Land Titles Office as Number 19793 which lies to the West of the Western limit of a survey, the plan of which is registered in the said Office as Number 24391 (Part Certificate of Title No. J 55272).

THIRDLY: All those portions of Parcels A and B, Plan 13724, WLTO, in OTM Lot 91 Parish of Saint Norbert and in Closed Government Road Allowance between OTM Lots 91 and 92, Parish of Saint Norbert, which lie to the West of the Western limit of a survey, the plan of which is registered in the said Office as Number 24391 (Part Certificate of Title No. J 50401).

FOURTHLY: All that portion of Lot 91 in the Outer Two Miles, according to the Dominion Government Survey of the Parish of Saint Norbert, in Manitoba, which lies to the West of the Western limit of a survey, the plan of which is registered in the said Office as Number 24391 (Part Certificate of Title No. A 97122).

FIFTHLY: All those portions of Lots 88, 89 and 90 in the Outer Two Miles, according to the Dominion Government Survey of the Parish of Saint Norbert, in Manitoba, lying to the West of the Western limit of a survey, the plan of which is registered in the Winnipeg Land Titles Office as Number 24391, EXCEPTING thereout all those portions thereof taken for a Power Transmission Line Right-of-Way, as same is shown bordered pink and green on a plan registered in the said Office as Number 9349 (Part Certificate of Title No. C 84749).

SIXTHLY: Parcels A and B, Plan 20197, WLTO, in OTM Lots 79 to 82, both inclusive, Parish of Saint Norbert (Certificate of Title No. J 75978)

SEVENTHLY: Parcels D and E, Plan 20197, WLTO, in OTM Lots 79 to 82, Parish of Saint Norbert (Certificate of Title No. J 84455).

C) The City of Winnipeg is entitled to be the owner of the following described lands by virtue of an Agreement in writing between the said City and Her Majesty The Queen In Right of The Province of Manitoba dated May 9th, 1989:

FIRSTLY: All those portions of Lots One Hundred and Four, One Hundred and Five and One Hundred and Six, in the Outer Two Miles, according to the Dominion Government Survey of the Parish of Saint Norbert, in Manitoba, which lie to the South West of the South Western limit of the land taken for the Public Highway as the same is shewn on a plan deposited in the Winnipeg Land Titles Office as No. 6788, excepting thereout all Mines and Minerals as the same are more fully set forth in a Transfer, registered in the said Office as No. A 37539 and further excepting thereout all those portions of said Lot 106 contained within the limits of a plan filed in the said Office as No. 21972 (Balance Certificate of Title No. 899961).

SECONDLY: All those portions of the most Northerly 198 feet in perpendicular width of Lot 94 in the Outer Two Miles, according to the Dominion Government Survey of the Parish of Saint Norbert, in Manitoba, which lie to the West of the Western limit of a survey, the plan of which is registered in the Winnipeg Land Titles Office as No. 24391 (Part Certificate of Title No. 858483).

THIRDLY: All those portions of Lot 94 in the Outer Two Miles according to the Dominion Government Survey of the Parish of Saint Norbert, in Manitoba, taken for Public Work as the same is shown bordered brown on a plan deposited in the Winnipeg Land Titles Office as Number 6493, Now Closed, which lie to the West of the Western limit of a survey, the plan of which is registered in the said Office as Number 24391 (Part Certificate of Title No. 867140).

D) The City of Winnipeg is entitled to be the owner of the following described lands by virtue of a Declaration of Expropriation registered in the Winnipeg Land Titles Office as Instrument Number 1156240:

PARCEL ONE:

All those portions of Lot One Hundred and One and the South Half of Lot One Hundred and Two, both in the Outer Two Miles, according to the Dominion Government Survey of the Parish of Saint Norbert, in Manitoba, which lie to the South of the

Southern limit of the land taken for a Public Road as the same is shewn bordered Pink on a plan deposited in the Winnipeg Land Titles Office as No. 6788 (Certificate of Title No. C 57536).

PARCEL TWO:

All those portions of Lot One Hundred and Three and the North Half of Lot One Hundred and Two in the Outer Two Miles, according to the Dominion Government Survey of the Parish of Saint Norbert, in Manitoba, which lie to the South of the Southern limit of the land taken for a Public Road as the same is shewn bordered Pink on a plan deposited in the Winnipeg Land Titles Office as No. 6788 (Certificate of Title No. C 57535).

PARCEL THREE:

Lot 87 in the Outer Two Miles, according to the Dominion Government Survey of the Parish of Saint Norbert, in Manitoba, Excepting thereout all those portions thereof taken for the Rights-of-Way for Power Transmission Line as the same are shown on plans registered in the Winnipeg Land Titles Office as Numbers 9349 and 15762 (Certificate of Title No. 732114).

PARCEL FOUR:

Lot 86 in the Outer Two Miles, according to the Dominion Government Survey of the Parish of Saint Norbert, in Manitoba, EXCEPTING thereout FIRSTLY: All that portion thereof lying to the East of a line drawn Northerly, parallel to the Eastern limit of said Lot, from a point in the Southern limit of said Lot distant Westerly thereon 25 Chains from the said Eastern limit, which lies to the South of a line drawn South of, parallel with and perpendicularly distant 10 feet from the Northern limit of said Lot; and SECONDLY: All those portions thereof taken for the Rights-of-Way for Transmission Line as the same are shown on plans registered in the Winnipeg Land Titles Office as Numbers 9349 and 15762 (Certificate of Title No. 558704).

PARCEL FIVE:

All that portion of Lot Eighty-six in the Outer Two Miles, according to the Dominion Government Survey of the Parish of Saint Norbert, in Manitoba, which lies to the East of a line drawn parallel to the Eastern limit of said Lot and distant Westerly therefrom Twenty-five chains measured on the course of the Southern limit of said Lot, excepting out of the land above described FIRSLTY: the most

Southerly Four chains in perpendicular width thereof, and <u>SECONDLY</u>: the most Northerly Ten feet in perpendicular width thereof (Certificate of Title No. B 96791).

PARCEL SIX:

All that portion of the most Northerly Two chains in perpendicular width of the most Southerly Four chains in perpendicular width of Lot Eight-six, in the Outer Two Miles, according to the Dominion Government Survey of the Parish of Saint Norbert, in Manitoba, which lies to the East of a line drawn parallel to the Eastern limit of said Lot and distant Westerly therefrom Twenty-five chains measured on the course of the Southern limit of said Lot (Certificate of Title No. 941304).

PARCEL SEVEN:

All that portion of the most Southerly Two chains in perpendicular width of Lot Eight-six, in the Outer Two Miles, according to the Dominion Government Survey of the Parish of Saint Norbert, in Manitoba, which lies to the East of a line drawn parallel to the Eastern limit of said Lot and Distant Westerly therefrom Twenty-five chains measured on the Southern limit of said Lot (Certificate of Title No. 941303).

PARCEL EIGHT:

Lots Eighty-three, Eighty-four and Eighty-five in the Outer Two Miles, according to the Dominion Government Survey of the Parish of Saint Norbert, in Manitoba, excepting out of said Lot Eighty-three, Firstly: All that portion thereof taken for a Public Road as the same is shown on a plan registered in the Winnipeg Land Titles Office as No. 7169, and Secondly: All that portion thereof shown as the Right-of-Way of a Power Transmission Line on a plan filed in the said Office as No. 10328, and excepting out of all of said lots, Firstly: that portion thereof taken for the Right-of-Way of a Power Transmission Line as same is shown on a plan registered in the said Office as No. 9349 and Secondly: all Mines and Minerals that may be found to exist within, upon or under the above described land (Certificate of Title No. H 6060).

PARCEL NINE:

All those portions of Lots Eight-three and Eighty-four in the Outer Two Miles, according to the Dominion Government Survey of the Parish of Saint Norbert, in Manitoba, required for the Right-of-Way of a Gas Pipeline as same is shewn bordered Pink on a plan filed in the Winnipeg Land Titles Office as No. 10335, excepting thereout all Mines and Minerals which may be found to exist within, upon or under said Lots (Certificate of Title No. B 94657).

PARCEL TEN:

All Mines and Minerals which may be found to exist within, upon or under Lots 83, 84 and 85 in the Outer Two Miles of the Parish of Saint Norbert, in Manitoba, Excepting out of said Lot 83, all that portion thereof taken for Public Road as the same is shown on a plan registered in the Winnipeg Land Titles Office as No. 7169 (Certificate of Title Nos. 647709 and 859005).

PARCEL ELEVEN:

All Mines and Minerals which may be found to exist within, upon or under all those portions of Lots 104, 105 and 106 in the Outer Two Miles of the Parish of Saint Norbert, in Manitoba, which lie to the South of the Southern limit of the land taken for Public Road as the same is shewn bordered Pink on a plan deposited in the Winnipeg Land Titles Office as No. 6788, Excepting out of said Lot 106 all those portions thereof contained within limits of a survey, the plan of which is filed in the said Office as No. 21972 (Certificate of Title Nos. 740380 and E 12058).

CANADA

PROVINCE OF MANITOBA

TO WIT:

I. Edward Barrie Flower, of the City of Winnipeg, Manitoba Land Surveyor, make oath and say:

- I am an Agent of the City of Winnipeg and am of the full age of 18 years.
- I have personal knowledge of the facts hereinabove set forth.
- The facts, matters and things hereinabove set forth are true in substance and in fact.

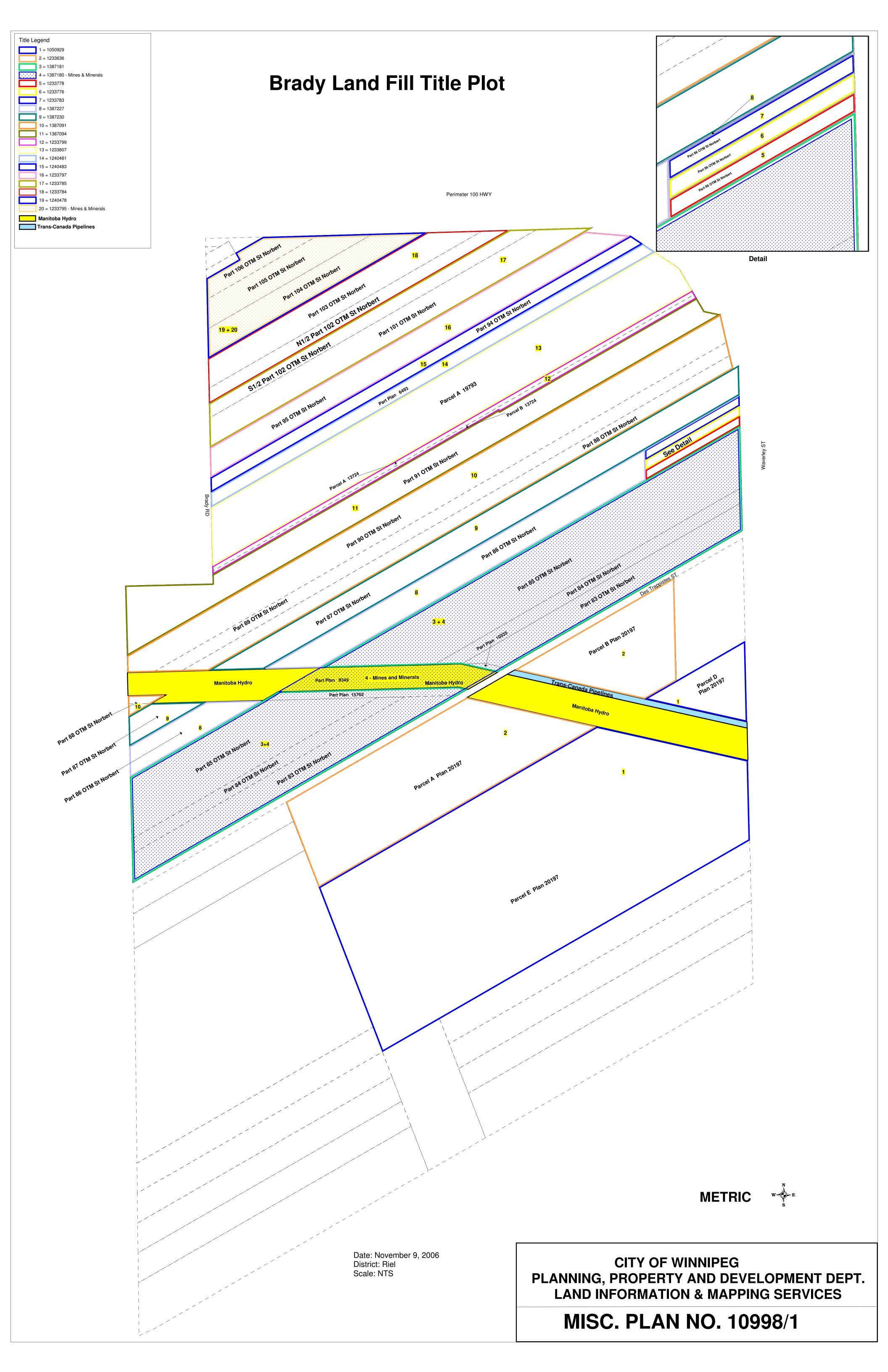
EDWARD BARRIE FLOWER, M.L.S.

Sworn to before me at Winnipeg this 28th day of January, 1992.

Richard Wayne Sherby, M.I.S.

APPENDIX B

LEGAL DESCRIPTION OF LAND PARCELS OWNED BY CITY OF WINNIPEG



MANITOBA

TITLE NO:

PAGE:

1050929

1

RECORD OF TITLE

ACCEPTED WINNIPEG

PRODUCED FOR.. CITY OF WINNIPEG (LAND & DEV.)

ADDRESS..... 2ND FLOOR

65 GARRY ST. WINNIPEG MB

R3C 4K4

ORIGINATING OFFICE.....
REGISTERING OFFICE.....
REGISTRATION DATE..... WINNIPEG 1992/01/27

COMPLETION DATE..... 1992/02/03

CONSOLIDATION..... NO

STATUS OF TITLE.....

LTO BOX NO.... 97

CLIENT FILE... BRADY LAND FILL BO 4559 V2

PRODUCED BY... M.DERKSEN

LEGAL DESCRIPTION:

THE CITY OF WINNIPEG

IS REGISTERED OWNER SUBJECT TO SUCH ENTRIES RECORDED HEREON IN THE FOLLOWING DESCRIBED LAND:

PARCELS D AND E PLAN 20197 WLTO IN OTM LOTS 79 TO 82 PARISH OF ST NORBERT

CHARGE(S):

REGISTRATION NUMBER	EFFECT ON TITLE	AFFECTING INSTRUMENT	INST TYPE	RUMENT Status	NOTES
157173 WPG C66028 WPG	3		CAV E	ACC ACC	PART PLAN 6089 TITLE ISSUED

ADDRESS(ES) FOR SERVICE: NAME AND ADDRESS **EFFECT**

POSTAL CODE FIRM NUMBER

ACTIVE

THE CITY OF WINNIPEG C/O 510 MAIN STREET WINNIPEG, MANITOBA

R3B 1B9

ORIGINATING INSTRUMENT(S):

SWORN VALUE REGISTRATION NUMBER TYPE REG. DATE CONSIDERATION

1506655 WPG

EREQ 1992/01/27 \$0.00

\$0.00

PRESENTED BY:

WLTO INTERNAL

FROM/BY:

WLTO CONVERSION

TO:

FROM TITLE NUMBER(S):

J84455

WPG ALL

SURVEY PLAN INDEX:

LOT **BLOCK PLAN**

D

20197

NOTE:

20197

E NOTE:

ACCEPTED THIS 27TH DAY OF JANUARY, 1992 BY W.BROWN FOR THE DISTRICT REGISTRAR OF THE LAND TITLES DISTRICT OF WINNIPEG.

CERTIFIED TRUE EXTRACT PRODUCED FROM THE LAND TITLES DATA STORAGE SYSTEM ON 2011/11/04 OF TITLE NUMBER

MANITOBA

TITLE NO:

1233636

RECORD OF TITLE

PAGE:

1

ACCEPTED STATUS OF TITLE..... WINNIPEG

PRODUCED FOR.. CITY OF WINNIPEG (LAND & DEV.)

ORIGINATING OFFICE..... REGISTERING OFFICE..... WINNIPEG 1992/02/06 REGISTRATION DATE.....

ADDRESS..... 2ND FLOOR

65 GARRY ST. WINNIPEG MB

R3C 4K4

COMPLETION DATE..... 1992/02/17 CONSOLIDATION..... NO

LTO BOX NO.... 97

CLIENT FILE... BRADY LAND FILL BO 4559 V2

PRODUCED BY... M.DERKSEN

LEGAL DESCRIPTION:

THE CITY OF WINNIPEG

IS REGISTERED OWNER SUBJECT TO SUCH ENTRIES RECORDED HEREON, IN THE FOLLOWING DESCRIBED LAND:

PARCELS A AND B PLAN 20197 WLTO IN OTM LOTS 79 TO 82 PARISH OF ST NORBERT

CHARGE(S):

REGISTRATION NUMBER	EFFECT ON TITLE	AFFECTING INSTRUMENT	INST TYPE	RUMENT Status	NOTES
C66028 WPG C66160 WPG 207320 WPG	ACTIVE		E E CAV	ACC ACC ACC	PLAN 6809 TÎTLE ISSUED PLAN 6809 TITLE ISSUED

ADDRESS(ES) FOR SERVICE: **EFFECT**

POSTAL CODE FIRM NUMBER NAME AND ADDRESS

CITY OF WINNIPEG (PLANNING) ACTIVE

510-395 MAIN STREET

WINNIPEG, MB

R3B 3E1 595

ORIGINATING INSTRUMENT(S):

CONSIDERATION SWORN VALUE REGISTRATION NUMBER TYPE REG. DATE

1510566 WPG

EREQ

1992/02/06 \$0.00

\$0.00

FROM/BY:

WLTO INTERNAL PRESENTED BY: WLTO CONVERSIONS

T0:

FROM TITLE NUMBER(S):

J75978

WPG ALL

SURVEY PLAN INDEX:

LOT **BLOCK** PLAN

20197

NOTE: B

20197

NOTE:

CERTIFIED TRUE EXTRACT PRODUCED FROM THE LAND TITLES DATA STORAGE SYSTEM ON 2011/11/04 OF TITLE NUMBER 1233636

***** RECORD OF TITLE 1233636 WPG CONTINUED ON NEXT PAGE *********

MANITOBA

TITLE NO:

1233636

RECORD OF TITLE

PAGE:

STATUS OF TITLE......
ORIGINATING OFFICE..... **ACCEPTED** WINNIPEG REGISTERING OFFICE..... WINNIPEG REGISTRATION DATE..... 1992/02/06 COMPLETION DATE......CONSOLIDATION..... 1992/02/17

PRODUCED FOR.. CITY OF WINNIPEG (LAND & DEV.) ADDRESS..... 2ND FLOOR

65 GARRY ST.

R3C 4K4 WINNIPEG MB

LTO BOX NO.... 97

4

CLIENT FILE... BRADY LAND FILL BO 4559 V2

PRODUCED BY... M.DERKSEN

ACCEPTED THIS 6TH DAY OF FEBRUARY, 1992 BY W.BROWN FOR THE DISTRICT REGISTRAR OF THE LAND TITLES DISTRICT OF WINNIPEG.

CERTIFIED TRUE EXTRACT PRODUCED FROM THE LAND TITLES DATA STORAGE SYSTEM ON 2011/11/04 OF TITLE NUMBER 1233636

NO

************* END OF RECORD OF TITLE 1233636 WPG ****************

MANITOBA

TITLE NO:

1387181

RECORD OF TITLE

PAGE:

1

STATUS OF TITLE..... ACCEPTED

PRODUCED FOR.. CITY OF WINNIPEG (LAND & DEV.) ADDRESS..... 2ND FLOOR

ORIGINATING OFFICE..... WINNIPEG REGISTERING OFFICE..... WINNIPEG **REGISTRATION DATE.....** 1995/03/01 **COMPLETION DATE.....** 1995/03/03

65 GARRY ST. WINNIPEG MB

R3C 4K4

CONSOLIDATION..... NO

LTO BOX NO.... 97

CLIENT FILE... BRADY LAND FILL BO 4559 V2

PRODUCED BY... M.DERKSEN

LEGAL DESCRIPTION:

THE CITY OF WINNIPEG

IS REGISTERED OWNER SUBJECT TO SUCH ENTRIES RECORDED HEREON IN THE FOLLOWING DESCRIBED LAND:

OTM LOTS 83, 84 AND 85 OF THE PARISH OF ST NORBERT,

EXC OUT OF SAID LOT 83, FIRSTLY: ALL THAT PORTION TAKEN FOR PUBLIC

ROAD PLAN 7169 WLTO

AND SECONDLY: ALL THAT PORTION SHOWN AS THE RIGHT-OF-WAY OF A POWER

TRANSMISSION LINE PLAN 10328 WLTO

AND EXC OUT OF ALL OF SAID LOTS, FIRSTLY: ALL THOSE PORTIONS TAKEN FOR

THE RIGHT-OF-WAY OF POWER TRANSMISSION LINE PLAN 9349 WLTO

AND SECONDLY: ALL MINES AND MINERALS THAT MAY BE FOUND TO EXIST

WITHIN UPON OR UNDER THE ABOVE DESCRIBED LAND

CHARGE(S):

REGISTRATION NUMBER	EFFECT ON TITLE	AFFECTING INSTRUMENT		RUMENT STATUS	NOTES
156063 WPG C67827 WPG J54491 WPG 1887933 WPG	ACTIVE ACTIVE	·	CAV E E E	ACC ACC ACC ACC	E 25 FT PERP PLAN 6089 - TITLE ISSUED PLAN 10044 - TITLE ISSUED PLAN 30755 - TITLE ISSUED

ADDRESS(ES) FOR SERVICE: NAME AND ADDRESS **EFFECT**

POSTAL CODE FIRM NUMBER

ACTIVE

CITY OF WPG. (LAW 510 MAIN ST.

R3B 1B9

675

510 MAIN STREET

ORIGINATING INSTRUMENT(S):

WPG., MB.

REGISTRATION NUMBER TYPE REG. DATE CONSIDERATION SWORN VALUE

1889172 WPG

ITREQ 1995/03/01 \$0.00

\$0.00

PRESENTED BY:

FROM/BY:

WLTO INTERNAL THE CITY OF WINNIPEG

TO:

FROM TITLE NUMBER(S):

1233787 WPG BAL

CERTIFIED TRUE EXTRACT PRODUCED FROM THE LAND TITLES DATA STORAGE SYSTEM ON 2011/11/04 OF TITLE NUMBER

***** RECORD OF TITLE 1387181 WPG CONTINUED ON NEXT PAGE *********

MANITOBA

TITLE NO:

1387181

RECORD OF TITLE

PAGE:

ACCEPTED STATUS OF TITLE......
ORIGINATING OFFICE..... WINNIPEG REGISTERING OFFICE..... WINNIPEG REGISTRATION DATE..... 1995/03/01 COMPLETION DATE...... 1995/03/03 CONSOLIDATION..... NO

PRODUCED FOR.. CITY OF WINNIPEG (LAND & DEV.) ADDRESS..... 2ND FLOOR

65 GARRY ST. WINNIPEG MB

R3C 4K4

LTO BOX NO.... 97

are the restriction

CLIENT FILE... BRADY LAND FILL BO 4559 V2

PRODUCED BY... M.DERKSEN

PARISH PLAN INDEX: LOT

PARISH

OUTER TWO MILE LOT 83

ST NORBERT

84

EXC RD PL 7169, ROW PLS 9349 & 10328 EXC RES

OUTER TWO MILE LOT

ST NORBERT

EXC ROW PL 9349 OUTER TWO MILE LOT

EXC RES ST NORBERT

EXC ROW PL 9349

EXC RES

ACCEPTED THIS 1ST DAY OF MARCH, 1995 BY G.SCOTT FOR THE DISTRICT REGISTRAR OF THE LAND TITLES DISTRICT OF WINNIPEG.

CERTIFIED TRUE EXTRACT PRODUCED FROM THE LAND TITLES DATA STORAGE SYSTEM ON 2011/11/04 OF TITLE NUMBER 1387181

1387181 WPG ************** ************** END OF RECORD OF TITLE

MANITOBA

TITLE NO:

1387180

RECORD OF TITLE

PAGE:

1

STATUS OF TITLE..... ACCEPTED ORIGINATING OFFICE.....
REGISTERING OFFICE..... WINNIPEG

PRODUCED FOR.. CITY OF WINNIPEG (LAND & DEV.) ADDRESS..... 2ND FLOOR

WINNIPEG

65 GARRY ST.

R3C 4K4

REGISTRATION DATE.....

1995/03/01

WINNIPEG MB

COMPLETION DATE.....

1995/03/03

LTO BOX NO.... 97

CONSOLIDATION..... NO

CLIENT FILE... BRADY LAND FILL BO 4559 V2 PRODUCED BY... M.DERKSEN

LEGAL DESCRIPTION:

THE CITY OF WINNIPEG

IS REGISTERED OWNER SUBJECT TO SUCH ENTRIES RECORDED HEREON IN

ALL MINES AND MINERALS WHICH MAY BE FOUND TO EXIST WITHIN, UPON OR UNDER

OTM LOTS 83, 84 AND 85 PARISH OF ST NORBERT EXC OUT OF SAID LOT 83 ALL THAT PORTION TAKEN FOR PUBLIC ROAD PLAN 7169 WLTO

CHARGE(S):

REGISTRATION NUMBER	 AFFECTING INSTRUMENT	1 "	RUMENT Status	NOTES
156063 WPG 1887933 WPG		CAV E	ACC ACC	E 25 FT PERP PLAN 30755 - TITLE ISSUED

ADDRESS(ES) FOR SERVICE: **EFFECT**

NAME AND ADDRESS

510 MAIN STREET

WPG., MB.

POSTAL CODE FIRM NUMBER

ACTIVE

CITY OF WPG. (LAW 510 MAIN ST.

R3B 1B9

675

ORIGINATING INSTRUMENT(S): REGISTRATION NUMBER TYPE

CONSIDERATION REG. DATE

SWORN VALUE

1889172 WPG

ITREQ 1995/03/01 \$0.00

\$0.00

PRESENTED BY:

WLTO INTERNAL

FROM/BY:

THE CITY OF WINNIPEG

T0:

FROM TITLE NUMBER(S):

1233793 WPG BAL

PARISH PLAN INDEX:

L₀T **TYPE** **PARISH**

NOTE:

OUTER TWO MILE LOT

ST NORBERT

OUTER TWO MILE LOT

STORAGE SYSTEM ON 2011/11/04 OF TITLE NUMBER

M & M EXC RD PL 7169 ST NORBERT

NOTE: 85

M & M

OUTER TWO MILE LOT

ST NORBERT

NOTE:

M & M

CERTIFIED TRUE EXTRACT PRODUCED FROM THE LAND TITLES DATA

***** RECORD OF TITLE

1387180 WPG CONTINUED ON NEXT PAGE *********

1387180

MANITOBA

TITLE NO:

1387180

RECORD OF TITLE

PAGE:

STATUS OF TITLE......
ORIGINATING OFFICE..... **ACCEPTED** WINNIPEG REGISTERING OFFICE..... WINNIPEG REGISTRATION DATE..... 1995/03/01

1995/03/03

COMPLETION DATE......CONSOLIDATION..... NO

PRODUCED FOR.. CITY OF WINNIPEG (LAND & DEV.)

ADDRESS..... 2ND FLOOR

65 GARRY ST.

WINNIPEG MB

R3C 4K4

LTO BOX NO.... 97

CLIENT FILE... BRADY LAND FILL BO 4559 V2

PRODUCED BY... M.DERKSEN

ACCEPTED THIS 1ST DAY OF MARCH, 1995 BY G.SCOTT FOR THE DISTRICT REGISTRAR OF THE LAND TITLES DISTRICT OF WINNIPEG.

CERTIFIED TRUE EXTRACT PRODUCED FROM THE LAND TITLES DATA STORAGE SYSTEM ON 2011/11/04 OF TITLE NUMBER 1387180

******** END OF RECORD OF TITLE 1387180 WPG *****************

MANITOBA

TITLE NO:

1233778

RECORD OF TITLE

PAGE:

1

STATUS OF TITLE..... ACCEPTED

PRODUCED FOR.. CITY OF WINNIPEG (LAND & DEV.)

ORIGINATING OFFICE..... WINNIPEG REGISTERING OFFICE..... WINNIPEG

ADDRESS..... 2ND FLOOR 65 GARRY ST.

 REGISTRATION DATE......
 1992/02/06

 COMPLETION DATE......
 1992/02/27

 CONSOLIDATION......
 NO

R3C 4K4 WINNIPEG MB

LTO BOX NO.... 97

CLIENT FILE... BRADY LAND FILL BO 4559 V2

PRODUCED BY... M.DERKSEN

LEGAL DESCRIPTION:

THE CITY OF WINNIPEG

IS REGISTERED OWNER SUBJECT TO SUCH ENTRIES RECORDED HEREON IN THE FOLLOWING DESCRIBED LAND:

ALL THAT PORTION OF THE SLY 132 FEET PERP OF OTM LOT 86, OF THE PARISH OF ST NORBERT WHICH LIES TO THE EAST OF A LINE DRAWN PARALLEL TO THE EASTERN LIMIT OF SAID LOT AND DISTANT WLY THEREFROM 1650 FEET MEASURED ON THE SOUTHERN LIMIT OF SAID LOT

CHARGE(S):

REGISTRATION NUMBER	EFFECT ON TITLE	AFFECTING INSTRUMENT		RUMENT Status	NOTES
156938 WPG 83-98400 WPG			CAV CAV	ACC ACC	E 25 FT PERP E 40 FT PERP

ADDRESS(ES) FOR SERVICE: NAME AND ADDRESS **EFFECT**

POSTAL CODE FIRM NUMBER

\$0.00

ACTIVE

CITY OF WINNIPEG (LAW)

R3B 1J1 29

3RD FLOOR 185 KING ST. WPG., MB.

ORIGINATING INSTRUMENT(S):

SWORN VALUE REGISTRATION NUMBER REG. DATE CONSIDERATION

1510517 WPG

TREQ 1992/02/06

\$0.00

PRESENTED BY: FROM/BY: THE CITY OF WINNIPEG

CITY OF WINNIPEG (LAW)

T0:

FROM TITLE NUMBER(S):

941303 WPG ALL

PARISH PLAN INDEX:

L₀T TYPE PARISH

OUTER TWO MILE LOT ST NORBERT

NOTE: SLY 132 FT PERP E OF LINE 1650 FEET

CERTIFIED TRUE EXTRACT PRODUCED FROM THE LAND TITLES DATA STORAGE SYSTEM ON 2011/11/04 OF TITLE NUMBER 1233778

***** RECORD OF TITLE 1233778 WPG CONTINUED ON NEXT PAGE *********

MANITOBA

RECORD OF TITLE

TITLE NO:

1233778

PAGE:

STATUS OF TITLE......
ORIGINATING OFFICE..... **ACCEPTED** WINNIPEG WINNIPEG REGISTERING OFFICE.....

REGISTRATION DATE..... 1992/02/06
COMPLETION DATE..... 1992/02/27
CONSOLIDATION..... NO

PRODUCED FOR.. CITY OF WINNIPEG (LAND & DEV.)

ADDRESS..... 2ND FLOOR

65 GARRY ST. WINNIPEG MB

R3C 4K4

LTO BOX NO.... 97

CLIENT FILE... BRADY LAND FILL BO 4559 V2

PRODUCED BY... M.DERKSEN

ACCEPTED THIS 6TH DAY OF FEBRUARY, 1992 BY J.MOFFAT FOR THE DISTRICT REGISTRAR OF THE LAND TITLES DISTRICT OF WINNIPEG.

CERTIFIED TRUE EXTRACT PRODUCED FROM THE LAND TITLES DATA STORAGE SYSTEM ON 2011/11/04 OF TITLE NUMBER 1233778

MANITOBA

TITLE NO:

PAGE:

1233776

RECORD OF TITLE

PRODUCED FOR.. CITY OF WINNIPEG (LAND & DEV.)

ADDRESS..... 2ND FLOOR

65 GARRY ST.

WINNIPEG MB

R3C 4K4

REGISTRATION DATE..... 1992/02/06

ACCEPTED

WINNIPEG

WINNIPEG

1992/02/27 COMPLETION DATE.....

CONSOLIDATION..... NO **LTO BOX NO....** 97

CLIENT FILE... BRADY LAND FILL BO 4559 V2 PRODUCED BY... M.DERKSEN

LEGAL DESCRIPTION:

THE CITY OF WINNIPEG

STATUS OF TITLE.....

ORIGINATING OFFICE.....

REGISTERING OFFICE.....

IS REGISTERED OWNER SUBJECT TO SUCH ENTRIES RECORDED HEREON IN THE FOLLOWING DESCRIBED LAND:

ALL THAT PORTION OF NLY 132 FEET PERP OF THE SLY 264 FEET PERP OF OTM LOT 86 PARISH OF ST NORBERT WHICH LIES TO THE EAST OF A LINE DRAWN PARALLEL TO THE EASTERN LIMIT OF SAID LOT AND DISTANT WLY THEREFROM 1650 FEET MEASURED ON THE COURSE

OF THE SOUTHERN LIMIT OF SAID LOT

CHARGE(S):

REGISTRATION NUMBER		AFFECTING INSTRUMENT		RUMENT Status	NOTES
156938 WPG	ACTIVE		CAV	ACC	E 25 FT PERP

ADDRESS(ES) FOR SERVICE:

EFFECT NAME AND ADDRESS POSTAL CODE FIRM NUMBER

ACTIVE

CITY OF WINNIPEG (LAW)

R3B 1J1 29

3RD FLOOR 185 KING ST. WPG., MB.

ORIGINATING INSTRUMENT(S):

TYPE CONSIDERATION SWORN VALUE REGISTRATION NUMBER REG. DATE

1510518 WPG

TREQ 1992/02/06 \$0.00 \$0.00

PRESENTED BY:

CITY OF WINNIPEG (LAW)

FROM/BY:

THE CITY OF WINNIPEG

FROM TITLE NUMBER(S):

941304 WPG ALL

PARISH PLAN INDEX:

TYPE LOT

PARISH

OUTER TWO MILE LOT

ST NORBERT

NOTE:

NLY 132 FT PERP OF S 264 FT PERP E OF LINE 1650 FEET

ACCEPTED THIS 6TH DAY OF FEBRUARY, 1992 BY J.MOFFAT FOR THE DISTRICT REGISTRAR OF THE LAND TITLES DISTRICT OF WINNIPEG.

CERTIFIED TRUE EXTRACT PRODUCED FROM THE LAND TITLES DATA STORAGE SYSTEM ON 2011/11/04 OF TITLE NUMBER 1233776

****************** END OF RECORD OF TITLE 1233776 WPG **************

MANITOBA

TITLE NO:

1233783

RECORD OF TITLE

PAGE:

ACCEPTED WINNIPEG

WINNIPEG

PRODUCED FOR.. CITY OF WINNIPEG (LAND & DEV.)

ADDRESS..... 2ND FLOOR

65 GARRY ST. WINNIPEG MB

REGISTRATION DATE..... 1992/02/06 **COMPLETION DATE......** 1992/02/27

LTO BOX NO.... 97

CLIENT FILE... BRADY LAND FILL BO 4559 V2 PRODUCED BY... M.DERKSEN

LEGAL DESCRIPTION:

THE CITY OF WINNIPEG

STATUS OF TITLE.....

ORIGINATING OFFICE.....

REGISTERING OFFICE.....

CONSOLIDATION......NO

IS REGISTERED OWNER SUBJECT TO SUCH ENTRIES RECORDED HEREON IN THE FOLLOWING DESCRIBED LAND:

ALL THAT PORTION OF OTM LOT 86 PARISH OF ST NORBERT WHICH LIES TO THE EAST OF A LINE DRAWN PARALLEL TO THE EASTERN LIMIT OF SAID LOT AND DISTANT WLY THEREFROM 1650 FEET ON THE COURSE OF THE SOUTHERN LIMIT OF SAID LOT

EXC OUT OF THE LAND ABOVE DESCRIBED FIRSTLY: THE SLY 264 FEET PERP

AND SECONDLY: THE NLY 10 FEET PERP

CHARGE(S):

REGISTRATION NUMBER		AFFECTING INSTRUMENT		RUMENT Status	NOTES
156938 WPG	ACTIVE		CAV	ACC	E 25 FT PERP

ADDRESS(ES) FOR SERVICE: **EFFECT** NAME AND ADDRESS

POSTAL CODE FIRM NUMBER

\$0.00

ACTIVE

CITY OF WINNIPEG (LAW)

R3B 1J1 29

3RD FLOOR 185 KING ST. WPG., MB.

ORIGINATING INSTRUMENT(S):

REGISTRATION NUMBER TYPE REG. DATE CONSIDERATION SWORN VALUE

1510522 WPG

1992/02/06

\$0.00

PRESENTED BY:

TREQ

FROM/BY:

CITY OF WINNIPEG (LAW) THE CITY OF WINNIPEG

T0:

FROM TITLE NUMBER(S):

B96791

WPG ALL

PARISH PLAN INDEX:

TYPE LOT

PARISH

OUTER TWO MILE LOT

ST NORBERT

NOTE: E OF LINE 1650 FT FROM E L EXC S 264 FT & EXC N 10 FT

CERTIFIED TRUE EXTRACT PRODUCED FROM THE LAND TITLES DATA STORAGE SYSTEM ON 2011/11/07 OF TITLE NUMBER 1233783

***** RECORD OF TITLE 1233783 WPG CONTINUED ON NEXT PAGE *********

MANITOBA

RECORD OF TITLE

TITLE NO:

1233783

PAGE:

STATUS OF TITLE......
ORIGINATING OFFICE..... **ACCEPTED** WINNIPEG REGISTERING OFFICE..... WINNIPEG REGISTRATION DATE..... 199 COMPLETION DATE..... 199 CONSOLIDATION..... NO 1992/02/06

1992/02/27

r ()

PRODUCED FOR.. CITY OF WINNIPEG (LAND & DEV.)

ADDRESS..... 2ND FLOOR

65 GARRY ST.

R3C 4K4

WINNIPEG MB LTO BOX NO.... 97

CLIENT FILE... BRADY LAND FILL BO 4559 V2

PRODUCED BY... M.DERKSEN

ACCEPTED THIS 6TH DAY OF FEBRUARY, 1992 BY J.MOFFAT FOR THE DISTRICT REGISTRAR OF THE LAND TITLES DISTRICT OF WINNIPEG.

CERTIFIED TRUE EXTRACT PRODUCED FROM THE LAND TITLES DATA STORAGE SYSTEM ON 2011/11/07 OF TITLE NUMBER 1233783

************* END OF RECORD OF TITLE 1233783 WPG ****************

MANITOBA

TITLE NO:

1387227

RECORD OF TITLE

PAGE:

ACCEPTED

PRODUCED FOR.. CITY OF WINNIPEG (LAND & DEV.)

1

STATUS OF TITLE......
ORIGINATING OFFICE.....
REGISTERING OFFICE..... WINNIPEG WINNIPEG REGISTRATION DATE..... 1995/03/01

ADDRESS..... 2ND FLOOR

65 GARRY ST. WINNIPEG MB

R3C 4K4

COMPLETION DATE...... 1995/03/03 CONSOLIDATION......NO

LTO BOX NO.... 97

CLIENT FILE... BRADY LAND FILL BO 4559-2 PRODUCED BY... M.DERKSEN

LEGAL DESCRIPTION:

THE CITY OF WINNIPEG

IS REGISTERED OWNER SUBJECT TO SUCH ENTRIES RECORDED HEREON IN THE FOLLOWING DESCRIBED LAND:

OTM LOT 86 PARISH OF ST NORBERT,

EXC FIRSTLY: ALL THAT PORTION THEREOF LYING TO THE EAST OF A LINE DRAWN NLY PARALLEL TO THE EASTERN LIMIT OF SAID LOT FROM A POINT IN THE SOUTHERN LIMIT OF SAID LOT DISTANT WLY THEREON 1650 FEET FROM THE SAID EASTERN LIMIT,

WHICH LIES TO THE SOUTH OF A LINE DRAWN SOUTH OF PARALLEL WITH AND PERP DISTANT 10 FEET FROM THE NORTHERN LIMIT OF SAID LOT AND ALL THOSE PORTIONS THEREOF TAKEN FOR THE RIGHT-OF-WAY SECONDLY:

FOR TRANSMISSION LINE PLANS 9349 AND 15762 WLTO

CHARGE(S):

REGISTRATION NUMBER	EFFECT ON TITLE	AFFECTING INSTRUMENT	INST TYPE	RUMENT STATUS	NOTES
156938 WPG C61667 WPG J60926 WPG 1887898 WPG	ACTIVE ACTIVE		CAV E E E	ACC ACC ACC ACC	E 25 FT PERP PLAN 6089 - TITLE ISSUED PLAN 10044 - TITLE ISSUED PLAN 30755 - TITLE ISSUED

ADDRESS(ES) FOR SERVICE:

EFFECT NAME AND ADDRESS POSTAL CODE FIRM NUMBER

ACTIVE

CITY OF WINNIPEG (LAW)

R3B 1J1

29

3RD FLOOR

185 KING ST. WPG., MB.

ORIGINATING INSTRUMENT(S):

REGISTRATION NUMBER CONSIDERATION SWORN VALUE REG. DATE

1889391 WPG

1995/03/01 ITREQ

PRESENTED BY:

WLTO INTERNAL CITY OF WINNIPEG \$0.00

\$0.00

FROM/BY:

TO:

FROM TITLE NUMBER(S):

1233772 WPG BAL

CERTIFIED TRUE EXTRACT PRODUCED FROM THE LAND TITLES DATA STORAGE SYSTEM ON 2011/11/04 OF TITLE NUMBER 1387227

***** RECORD OF TITLE 1387227 WPG CONTINUED ON NEXT PAGE *********

MANITOBA

TITLE NO:

1387227

RECORD OF TITLE

PAGE:

STATUS OF TITLE..... **ACCEPTED** ORIGINATING OFFICE..... WINNIPEG REGISTERING OFFICE..... WINNIPEG

REGISTRATION DATE..... 1995/03/01

COMPLETION DATE...... 1995/03/03 CONSOLIDATION...... NO

LTO BOX NO... 97

WINNIPEG MB

ADDRESS..... 2ND FLOOR 65 GARRY ST.

PRODUCED FOR.. CITY OF WINNIPEG (LAND & DEV.)

R3C 4K4

CLIENT FILE... BRADY LAND FILL BO 4559-2

PRODUCED BY... M.DERKSEN

PARISH PLAN INDEX:

LOT

TYPE

PARISH

OUTER TWO MILE LOT

ST NORBERT

NOTE:

PT

EXC PLANS 9349 & 15762

ACCEPTED THIS 1ST DAY OF MARCH, 1995 BY G.SCOTT FOR THE DISTRICT REGISTRAR OF THE LAND TITLES DISTRICT OF WINNIPEG.

CERTIFIED TRUE EXTRACT PRODUCED FROM THE LAND TITLES DATA STORAGE SYSTEM ON 2011/11/04 OF TITLE NUMBER 1387227

******* END OF RECORD OF TITLE 1387227 WPG ******************

DATE: 2011/11/04 .

MANITOBA

TITLE NO:

1387230

TIME: 14:48

RECORD OF TITLE

PAGE:

1

STATUS OF TITLE..... ACCEPTED

PRODUCED FOR.. CITY OF WINNIPEG (LAND & DEV.)

ORIGINATING OFFICE.....
REGISTERING OFFICE.....
REGISTRATION DATE..... WINNIPEG WINNIPEG ADDRESS..... 2ND FLOOR

1995/03/01

65 GARRY ST. WINNIPEG MB

R3C 4K4

COMPLETION DATE.....

1995/03/03 CONSOLIDATION..... NO

LTO BOX NO.... 97

CLIENT FILE... BRADY LAND FILL BO 4559 V2

PRODUCED BY... M.DERKSEN

LEGAL DESCRIPTION:

THE CITY OF WINNIPEG

IS REGISTERED OWNER SUBJECT TO SUCH ENTRIES RECORDED HEREON IN THE FOLLOWING DESCRIBED LAND:

OTM LOT 87 PARISH OF ST NORBERT EXC RIGHT-OF-WAY FOR POWER TRANSMISSION LINE PLANS 9349 AND 15762 WLTO

CHARGE(S):

REGISTRATION NUMBER	EFFECT ON TITLE	AFFECTING INSTRUMENT		RUMENT Status	NOTES
156938 WPG C61666 WPG J54489 WPG 1887898 WPG	ACTIVE ACTIVE	·	CAV E E E	ACC ACC ACC ACC	E 25 FT PERP PLAN 6089 - TITLE ISSUED PLAN 10044 - TITLE ISSUED PLAN 30755 - TITLE ISSUED

ADDRESS(ES) FOR SERVICE:

EFFECT NAME AND ADDRESS POSTAL CODE FIRM NUMBER

ACTIVE

CITY OF WINNIPEG (LAW)

29 R3B 1J1

3RD FLOOR 185 KING ST. WPG., MB.

ORIGINATING INSTRUMENT(S): REGISTRATION NUMBER TYPE REG. DATE

CONSIDERATION SWORN VALUE

1889391 WPG

ITREQ 1995/03/01 \$0.00

\$0.00

PRESENTED BY:

WLTO INTERNAL

FROM/BY:

CITY OF WINNIPEG

T0:

FROM TITLE NUMBER(S):

1233775 WPG BAL

PARISH PLAN INDEX:

LOT

PARISH

87

OUTER TWO MILE LOT

ST NORBERT

NOTE:

EXC PLS 9349 & 15762

ACCEPTED THIS 1ST DAY OF MARCH, 1995 BY G.SCOTT FOR THE DISTRICT REGISTRAR OF THE LAND TITLES DISTRICT OF WINNIPEG.

CERTIFIED TRUE EXTRACT PRODUCED FROM THE LAND TITLES DATA STORAGE SYSTEM ON 2011/11/04 OF TITLE NUMBER

MANITOBA

TITLE NO:

PAGE:

1387091

1

RECORD OF TITLE

STATUS OF TITLE..... **ACCEPTED** WINNIPEG

PRODUCED FOR.. CITY OF WINNIPEG (LAND & DEV.)

ADDRESS..... 2ND FLOOR

65 GARRY ST. WINNIPEG MB

R3C 4K4

ORIGINATING OFFICE..... REGISTERING OFFICE..... WINNIPEG REGISTRATION DATE..... 1995/02/28

COMPLETION DATE..... 1995/03/06

NΩ CONSOLIDATION....

LTO BOX NO.... 97

CLIENT FILE... BRADY LAND FILL BO 4559 V2 PRODUCED BY... M.DERKSEN

LEGAL DESCRIPTION:

THE CITY OF WINNIPEG

IS REGISTERED OWNER SUBJECT TO SUCH ENTRIES RECORDED HEREON IN THE FOLLOWING DESCRIBED LAND:

OTM LOTS 88, 89, AND 90 PARISH OF ST NORBERT

EXC FIRSTLY: POWER TRANSMISSION LINE RIGHT-OF-WAY

(PINK AND GREEN) PLAN 9349 WLTO AND

SECONDLY: ROAD PLAN 24391 WLTO

CHARGE(S):

REGISTRATION	EFFECT	AFFECTING	INST	RUMENT	NOTES
NUMBER	ON TITLE	INSTRUMENT	TYPE	STATUS	
C61668 WPG J61160 WPG C66814 WPG J54486 WPG 1887926 WPG	ACTIVE ACTIVE ACTIVE	·	E E E E E	ACC ACC ACC ACC	PLAN 6089 - TITLE ISSUED PLAN 10044 - TITLE ISSUED PLAN 6089 - TITLE ISSUED PLAN 10044 - TITLE ISSUED PLAN 30755 - TITLE ISSUED

ADDRESS(ES) FOR SERVICE: **EFFECT**

POSTAL CODE FIRM NUMBER NAME AND ADDRESS

ACTIVE

THE CITY OF WINNIPEG

3RD FLOOR - 185 KING STREET

WINNIPEG MB

R3B 1J1

ORIGINATING INSTRUMENT(S):

REGISTRATION NUMBER TYPE REG. DATE CONSIDERATION SWORN VALUE

1888717 WPG PRESENTED BY:

ITREQ 1995/02/28

\$0.00 \$0.00 WLTO INTERNAL

THE CITY OF WINNIPEG FROM/BY:

T0:

FROM TITLE NUMBER(S):

1233792 WPG BAL

PARISH PLAN INDEX:

LOT **TYPE PARISH**

OUTER TWO MILE LOT ST NORBERT

NOTE: ALL EXC PLANS 9349 & 24391

OUTER TWO MILE LOT ST NORBERT

NOTE: ALL EXC PLANS 9349 & 24391

CERTIFIED TRUE EXTRACT PRODUCED FROM THE LAND TITLES DATA STORAGE SYSTEM ON 2011/11/04 OF TITLE NUMBER 1387091

RECORD OF TITLE ***** 1387091 WPG CONTINUED ON NEXT PAGE *********

MANITOBA

TITLE NO: 1387091

RECORD OF TITLE

PAGE: 2

STATUS OF TITLE..... ACCEPTED ORIGINATING OFFICE..... WINNIPEG

REGISTERING OFFICE..... WINNIPEG **REGISTRATION DATE.....** 1995/02/28

COMPLETION DATE...... 1995/03/06

CONSOLIDATION......NO

PRODUCED FOR.. CITY OF WINNIPEG (LAND & DEV.)

ADDRESS..... 2ND FLOOR

65 GARRY ST.

WINNIPEG MB

R3C 4K4

LTO BOX NO.... 97

CLIENT FILE... BRADY LAND FILL BO 4559 V2

PRODUCED BY... M.DERKSEN

PARISH PLAN INDEX:

TYPE LOT

PARISH

90 OUTER TWO MILE LOT ST NORBERT

NOTE: ALL EXC PLANS 9349 & 24391

DUPLICATE PRODUCED FOR. HOLD FOR PRODUCTION OF

ADDRESS..... DUPLICATE TITLE C84749

ON 1992/03/03

POSTAL CODE.....

ACCEPTED THIS 28TH DAY OF FEBRUARY, 1995 BY G.SCOTT FOR THE DISTRICT REGISTRAR OF THE LAND TITLES DISTRICT OF WINNIPEG.

CERTIFIED TRUE EXTRACT PRODUCED FROM THE LAND TITLES DATA STORAGE SYSTEM ON 2011/11/04 OF TITLE NUMBER 1387091

******* END OF RECORD OF TITLE 1387091 WPG ******************

MANITOBA -

TITLE NO:

PAGE:

1387094

1

RECORD OF TITLE

STATUS OF TITLE..... ACCEPTED ORIGINATING OFFICE..... WINNIPEG REGISTERING OFFICE.....

WINNIPEG

REGISTRATION DATE..... 1995/03/01 1995/03/06

COMPLETION DATE.....

CONSOLIDATION..... NO PRODUCED FOR.. CITY OF WINNIPEG (LAND & DEV.)

ADDRESS..... 2ND FLOOR

65 GARRY ST. WINNIPEG MB

R3C 4K4

LTO BOX NO.... 97

CLIENT FILE... BRADY LAND FILL BO 4559 V2

PRODUCED BY... M.DERKSEN

LEGAL DESCRIPTION:

THE CITY OF WINNIPEG

IS REGISTERED OWNER SUBJECT TO SUCH ENTRIES RECORDED HEREON IN THE FOLLOWING DESCRIBED LAND:

ALL THAT PORTION OF OTM LOT 91 PARISH OF ST NORBERT WHICH LIES TO THE WEST OF THE WESTERN LIMIT OF ROAD PLAN 24391 WLTO EXC PARCEL "B" PLAN 13724 WLTO

CHARGE(S):

REGISTRATION NUMBER	EFFECT ON TITLE	AFFECTING INSTRUMENT		RUMENT Status	NOTES
C66159 WPG J54487 WPG 1578746 WPG 1887953 WPG	ACTIVE ACTIVE		E E E	ACC ACC ACC ACC	PLAN 6089 - TITLE ISSUED PLAN 10044 - TITLE ISSUED PLAN 28134 - TITLE ISSUED PLAN 30755 - TITLE ISSUED

ADDRESS(ES) FOR SERVICE: **EFFECT** NAME AND ADDRESS

POSTAL CODE FIRM NUMBER

R3C 4K4

ACTIVE

LAND SURVEY & REAL ESTATE DEPT 2ND FLR - 65 GARRY STREET

WINNIPEG MB

ORIGINATING INSTRUMENT(S):

REGISTRATION NUMBER TYPE REG. DATE CONSIDERATION SWORN VALUE

1889173 WPG

ITREQ 1995/03/01 \$0.00 \$0.00

PRESENTED BY:

WLTO

FROM/BY: THE CITY OF WINNIPEG

T0:

FROM TITLE NUMBER(S):

1256872 WPG BAL

PARISH PLAN INDEX:

LOT **TYPE** **PARISH**

OUTER TWO MILE LOT

ST NORBERT WEST OF PLAN 24391, EXC PLAN 13724

NOTE:

CERTIFIED TRUE EXTRACT PRODUCED FROM THE LAND TITLES DATA STORAGE SYSTEM ON 2011/11/04 OF TITLE NUMBER 1387094

***** RECORD OF TITLE 1387094 WPG CONTINUED ON NEXT PAGE *********

MANITOBA

TITLE NO:

1387094

RECORD OF TITLE

PAGE:

2

STATUS OF TITLE..... ACCEPTED ORIGINATING OFFICE..... WINNIPEG REGISTERING OFFICE..... WINNIPEG REGISTRATION DATE..... 1995/03/01 COMPLETION DATE..... 1995/03/06 CONSOLIDATION..... NO

PRODUCED FOR.. CITY OF WINNIPEG (LAND & DEV.) ADDRESS..... 2ND FLOOR

65 GARRY ST.

R3C 4K4 WINNIPEG MB

LTO BOX NO.... 97

CLIENT FILE... BRADY LAND FILL BO 4559 V2

1995/03/07

PRODUCED BY... M.DERKSEN

DUPLICATE PRODUCED FOR. HOLD FOR PROD OF DUPL CT NO(S) ON ADDRESS...... 1256872

POSTAL CODE.....

ACCEPTED THIS 1ST DAY OF MARCH, 1995 BY G.SCOTT FOR THE DISTRICT REGISTRAR OF THE LAND TITLES DISTRICT OF WINNIPEG.

CERTIFIED TRUE EXTRACT PRODUCED FROM THE LAND TITLES DATA STORAGE SYSTEM ON 2011/11/04 OF TITLE NUMBER 1387094

MANITOBA

TITLE NO:

PAGE:

1233799

RECORD OF TITLE

STATUS OF TITLE..... **ACCEPTED**

PRODUCED FOR.. CITY OF WINNIPEG (LAND & DEV.)

ORIGINATING OFFICE..... WINNIPEG REGISTERING OFFICE..... WINNIPEG ADDRESS..... 2ND FLOOR

REGISTRATION DATE..... 1992/02/06

65 GARRY ST. WINNIPEG MB R3C 4K4

COMPLETION DATE.....

LTO BOX NO.... 97

1992/02/26 CONSOLIDATION..... NO

CLIENT FILE... BRADY LAND FILL BO 4559 V2 PRODUCED BY... M.DERKSEN

LEGAL DESCRIPTION:

THE CITY OF WINNIPEG

IS REGISTERED OWNER SUBJECT TO SUCH ENTRIES RECORDED HEREON IN THE FOLLOWING DESCRIBED LAND:

PARCELS "A" AND "B" PLAN 13724 WLTO EXC PUBLIC ROAD PLAN 24391 WLTO IN OTM LOT 91 PARISH OF ST NORBERT AND IN CLOSED GOVERNMENT ROAD ALLOWANCE BETWEEN OTM LOT 91 AND 92 OF SAID PARISH

CHARGE(S):

NO CHARGES EXIST ON THIS TITLE

ADDRESS(ES) FOR SERVICE:

POSTAL CODE **EFFECT** NAME AND ADDRESS FIRM NUMBER

CITY OF WINNIPEG (LAW) **ACTIVE**

R3B 1J1 29

3RD FLOOR 185 KING ST. WPG., MB.

ORIGINATING INSTRUMENT(S):

REGISTRATION NUMBER TYPE CONSIDERATION SWORN VALUE REG. DATE

1510551 WPG TREQ 1992/02/06 \$0.00 \$0.00

CITY OF WINNIPEG (LAW) PRESENTED BY:

FROM/BY: THE CITY OF WINNIPEG T0:

FROM TITLE NUMBER(S):

J50401 WPG PART

SURVEY PLAN INDEX:

LOT BLOCK **PLAN**

13724 A

NOTE: ALL EXC ROAD PLAN 24391

В 13724

NOTE: ALL EXC ROAD PLAN 24391

> ACCEPTED THIS 6TH DAY OF FEBRUARY, 1992 BY A.MAPES FOR THE DISTRICT REGISTRAR OF THE LAND TITLES DISTRICT OF WINNIPEG.

CERTIFIED TRUE EXTRACT PRODUCED FROM THE LAND TITLES DATA STORAGE SYSTEM ON 2011/11/04 OF TITLE NUMBER 1233799

******** END OF RECORD OF TITLE 1233799 WPG *****************

MANITOBA

TITLE NO:

1233807

RECORD OF TITLE

PAGE:

1

ACCEPTED STATUS OF TITLE..... ORIGINATING OFFICE..... REGISTERING OFFICE.....

WINNIPEG WINNIPEG PRODUCED FOR.. CITY OF WINNIPEG (LAND & DEV.)

ADDRESS..... 2ND FLOOR

65 GARRY ST. WINNIPEG MB

R3C 4K4

REGISTRATION DATE..... COMPLETION DATE..... CONSOLIDATION....

1992/02/06 1992/02/26 NO

LTO BOX NO.... 97

CLIENT FILE... BRADY LAND FILL BO 4559 V2

PRODUCED BY... M.DERKSEN

LEGAL DESCRIPTION:

THE CITY OF WINNIPEG

IS REGISTERED OWNER SUBJECT TO SUCH ENTRIES RECORDED HEREON IN THE FOLLOWING DESCRIBED LAND:

ALL THAT PORTION OF PARCEL "A" PLAN 19793 WLTO WHICH LIES TO THE WEST OF THE WESTERN LIMIT OF ROAD PLAN 24391 WLTO IN OTM LOTS 92 AND 93 PARISH OF ST NORBERT

CHARGE(S):

NO CHARGES EXIST ON THIS TITLE

ADDRESS(ES) FOR SERVICE: EFFECT

NAME AND ADDRESS

POSTAL CODE FIRM NUMBER

ACTIVE

CITY OF WINNIPEG (LAW)

R3B 1J1

29

3RD FLOOR 185 KING ST.

WPG., MB.

ORIGINATING INSTRUMENT(S):

REGISTRATION NUMBER TYPE REG. DATE CONSIDERATION

SWORN VALUE

1510548 WPG

1992/02/06 TREQ

\$0.00

\$0.00

PRESENTED BY:

CITY OF WINNIPEG (LAW)

FROM/BY:

THE CITY OF WINNIPEG

T0:

FROM TITLE NUMBER(S):

J55272

WPG PART

SURVEY PLAN INDEX:

LOT

BLOCK

PLAN

19793

NOTE:

ALL WEST OF ROAD PLAN 24391

ACCEPTED THIS 6TH DAY OF FEBRUARY, 1992 BY A.MAPES FOR THE DISTRICT REGISTRAR OF THE LAND TITLES DISTRICT OF WINNIPEG.

CERTIFIED TRUE EXTRACT PRODUCED FROM THE LAND TITLES DATA STORAGE SYSTEM ON 2011/11/04 OF TITLE NUMBER 1233807

****************** END OF RECORD OF TITLE 1233807 WPG **************

MANITOBA

TITLE NO:

1240481

RECORD OF TITLE

PAGE:

1

STATUS OF TITLE......
ORIGINATING OFFICE..... **ACCEPTED** WINNIPEG REGISTERING OFFICE.....

WINNIPEG

1992/04/22

COMPLETION DATE..... NO

REGISTRATION DATE..... 1992/05/01

CONSOLIDATION.....

PRODUCED FOR.. CITY OF WINNIPEG (LAND & DEV.)

ADDRESS..... 2ND FLOOR

65 GARRY ST.

R3C 4K4 WINNIPEG MB

LTO BOX NO.... 97

CLIENT FILE... BRADY LAND FILL BO 4559 V2 PRODUCED BY... M.DERKSEN

LEGAL DESCRIPTION:

THE CITY OF WINNIPEG

IS REGISTERED OWNER SUBJECT TO SUCH ENTRIES RECORDED HEREON IN THE FOLLOWING DESCRIBED LAND:

ALL THAT PORTION OF OTM LOT 94 PARISH OF ST NORBERT TAKEN FOR PUBLIC WORK PLAN 6493 (NOW CLOSED) EXC PUBLIC ROAD PLANS 6788 WLTO AND 24391 WLTO

CHARGE(S):

NO CHARGES EXIST ON THIS TITLE

ADDRESS(ES) FOR SERVICE: **EFFECT**

POSTAL CODE NAME AND ADDRESS FIRM NUMBER

ACTIVE

CITY OF WINNIPEG (LAW)

R3B 1J1 29

510 MAIN STREET

WINNIPEG, MB

ORIGINATING INSTRUMENT(S):

REGISTRATION NUMBER TYPE REG. DATE CONSIDERATION SWORN VALUE

1533346 WPG

1992/04/22

\$45,000.00

\$1.00

PRESENTED BY:

CITY OF WINNIPEG (LAW)

FROM/BY: H.M. THE QUEEN (MANITOBA)

> THE CITY OF WINNIPEG T0:

FROM TITLE NUMBER(S):

1235221 WPG ALL

PARISH PLAN INDEX:

LOT **TYPE** **PARISH**

OUTER TWO MILE LOT ST NORBERT

NOTE:

PART FOR PL.6493 (CLSD) EXC PLS.6788 & 24391

ACCEPTED THIS 22ND DAY OF APRIL, 1992 BY W.BROWN FOR THE DISTRICT REGISTRAR OF THE LAND TITLES DISTRICT OF WINNIPEG.

CERTIFIED TRUE EXTRACT PRODUCED FROM THE LAND TITLES DATA STORAGE SYSTEM ON 2011/11/04 OF TITLE NUMBER

MANITOBA

TITLE NO:

1240483

RECORD OF TITLE

PAGE:

STATUS OF TITLE..... **ACCEPTED** WINNIPEG

ADDRESS..... 2ND FLOOR

PRODUCED FOR.. CITY OF WINNIPEG (LAND & DEV.)

1

ORIGINATING OFFICE.....
REGISTERING OFFICE..... WINNIPEG REGISTRATION DATE..... 1992/04/22

65 GARRY ST.

R3C 4K4 WINNIPEG MB

COMPLETION DATE..... 1992/05/01 CONSOLIDATION..... NO

LTO BOX NO.... 97

CLIENT FILE... BRADY LAND FILL BO 4559 V2

PRODUCED BY... M.DERKSEN

LEGAL DESCRIPTION:

THE CITY OF WINNIPEG

IS REGISTERED OWNER SUBJECT TO SUCH ENTRIES RECORDED HEREON IN THE FOLLOWING DESCRIBED LAND:

OTM LOT 94 PARISH OF ST NORBERT

EXC FIRSTLY: PUBLIC WORK PLAN 6493 WLTO (CLOSED)

AND SECONDLY: PUBLIC ROAD PLANS 6788 WLTO AND 24391 WLTO

CHARGE(S):

NO CHARGES EXIST ON THIS TITLE

ADDRESS(ES) FOR SERVICE: **EFFECT** NAME AND ADDRESS

POSTAL CODE FIRM NUMBER

ACTIVE

CITY OF WINNIPEG (LAW)

29 R3B 1J1

510 MAIN STREET WINNIPEG, MB

ORIGINATING INSTRUMENT(S):

REGISTRATION NUMBER TYPE REG. DATE CONSIDERATION SWORN VALUE

1533345 WPG 1992/04/22 \$44,000.00 \$1.00

PRESENTED BY:

CITY OF WINNIPEG (LAW)
H.M. THE QUEEN (MANITOBA) FROM/BY:

THE CITY OF WINNIPEG T0:

FROM TITLE NUMBER(S):

1235155 WPG ALL

PARISH PLAN INDEX:

LOT **TYPE PARISH**

OUTER TWO MILE LOT ST NORBERT EXC PLS.6493, 6788 & 24391

> ACCEPTED THIS 22ND DAY OF APRIL, 1992 BY W.BROWN FOR THE DISTRICT REGISTRAR OF THE LAND TITLES DISTRICT OF WINNIPEG.

CERTIFIED TRUE EXTRACT PRODUCED FROM THE LAND TITLES DATA STORAGE SYSTEM ON 2011/11/04 OF TITLE NUMBER

MANITOBA

TITLE NO:

PAGE:

1233797

1

RECORD OF TITLE

STATUS OF TITLE.....

ACCEPTED WINNIPEG PRODUCED FOR.. CITY OF WINNIPEG (LAND & DEV.)

ADDRESS..... 2ND FLOOR

65 GARRY ST.

R3C 4K4

ORIGINATING OFFICE..... REGISTERING OFFICE..... WINNIPEG REGISTRATION DATE..... 1992/02/06

1992/02/26

COMPLETION DATE..... CONSOLIDATION.... NO

WINNIPEG MB **LTO BOX NO....** 97

CLIENT FILE... BRADY LAND FILL BO 4559 V2

PRODUCED BY... M.DERKSEN

LEGAL DESCRIPTION:

THE CITY OF WINNIPEG

IS REGISTERED OWNER SUBJECT TO SUCH ENTRIES RECORDED HEREON IN THE FOLLOWING DESCRIBED LAND:

ALL THAT PORTION OF OTM LOT 95 PARISH OF ST NORBERT WHICH LIES TO THE SOUTH WEST OF THE NORTH EASTERN LIMIT OF PUBLIC ROAD PLAN 6788 WLTO

EXC FIRSTLY: SAID ROAD PLAN 6788 AND SECONDLY: PUBLIC ROAD PLAN 24391 WLTO

CHARGE(S):

NO CHARGES EXIST ON THIS TITLE

ADDRESS(ES) FOR SERVICE:

NAME AND ADDRESS **EFFECT**

POSTAL CODE FIRM NUMBER

ACTIVE

CITY OF WINNIPEG (LAW)

R3B 1J1

29

3RD FLOOR

185 KING ST. WPG., MB.

ORIGINATING INSTRUMENT(S):

REGISTRATION NUMBER TYPE REG. DATE CONSIDERATION SWORN VALUE

1510539 WPG

TREO 1992/02/06 \$0.00

\$0.00

PRESENTED BY:

CITY OF WINNIPEG (LAW) THE CITY OF WINNIPEG

FROM/BY: T0:

FROM TITLE NUMBER(S):

J38289

WPG PART

PARISH PLAN INDEX:

LOT TYPE **PARISH**

OUTER TWO MILE LOT

ST NORBERT

NOTE:

ALL WEST OF ROAD PLAN 24391

ACCEPTED THIS 6TH DAY OF FEBRUARY, 1992 BY A.MAPES FOR THE DISTRICT REGISTRAR OF THE LAND TITLES DISTRICT OF WINNIPEG.

CERTIFIED TRUE EXTRACT PRODUCED FROM THE LAND TITLES DATA STORAGE SYSTEM ON 2011/11/04 OF TITLE NUMBER 1233797

******* END OF RECORD OF TITLE 1233797 WPG ******************

MANITOBA

TITLE NO:

1233785

RECORD OF TITLE

PAGE:

1

ACCEPTED STATUS OF TITLE....

WINNIPEG

ORIGINATING OFFICE.....
REGISTERING OFFICE..... WINNIPEG

REGISTRATION DATE..... 1992/02/06 COMPLETION DATE..... 1992/02/27

CONSOLIDATION..... NO PRODUCED FOR.. CITY OF WINNIPEG (LAND & DEV.)

ADDRESS..... 2ND FLOOR

65 GARRY ST. WINNIPEG MB

R3C 4K4

LTO BOX NO.... 97

CLIENT FILE... BRADY LAND FILL BO 4559 V2

PRODUCED BY... M.DERKSEN

LEGAL DESCRIPTION:

THE CITY OF WINNIPEG

IS REGISTERED OWNER SUBJECT TO SUCH ENTRIES RECORDED HEREON IN THE FOLLOWING DESCRIBED LAND:

ALL THOSE PORTIONS OF OTM LOT 101 AND OF THE S 1/2 OF OTM LOT 102 OF THE PARISH OF ST NORBERT WHICH LIE TO THE SOUTH WEST OF THE SOUTH-WESTERN LIMIT OF PUBLIC ROAD PLAN 6788 WLTO

CHARGE(S):

REGISTRATION NUMBER	EFFECT ON TITLE	AFFECTING INSTRUMENT		RUMENT Status	NOTES
191324 WPG 85-41775 WPG			CAV CAV	ACC ACC	NE 20 FT PERP NE 40 FT PERP

ADDRESS(ES) FOR SERVICE:

EFFECT NAME AND ADDRESS POSTAL CODE FIRM NUMBER

ACTIVE

CITY OF WINNIPEG (LAW)

R3B 1J1 29

3RD FLOOR 185 KING ST.

WPG., MB.

ORIGINATING INSTRUMENT(S):

REGISTRATION NUMBER TYPE REG. DATE CONSIDERATION SWORN VALUE

1510526 WPG

1992/02/06 TREQ

\$0.00

\$0.00

PRESENTED BY:

CITY OF WINNIPEG (LAW)

FROM/BY:

THE CITY OF WINNIPEG

T0:

FROM TITLE NUMBER(S):

C57536

WPG PART

PARISH PLAN INDEX:

LOT TYPE **PARISH**

101

OUTER TWO MILE LOT

ST NORBERT

NOTE:

SOUTH WEST OF PTH #101 PLAN 6788

ST NORBERT

102 NOTE:

OUTER TWO MILE LOT S1/2

SOUTH WEST OF PTH #101 PLAN 6788

CERTIFIED TRUE EXTRACT PRODUCED FROM THE LAND TITLES DATA STORAGE SYSTEM ON 2011/11/04 OF TITLE NUMBER 1233785

***** RECORD OF TITLE 1233785 WPG CONTINUED ON NEXT PAGE *********

MANITOBA

RECORD OF TITLE

TITLE NO:

1233785

PAGE:

STATUS OF TITLE......
ORIGINATING OFFICE..... ACCEPTED WINNIPEG REGISTERING OFFICE..... WINNIPEG REGISTRATION DATE..... 1992/02/06

COMPLETION DATE...... 1992/02/27 CONSOLIDATION..... NO

PRODUCED FOR.. CITY OF WINNIPEG (LAND & DEV.)

ADDRESS..... 2ND FLOOR

65 GARRY ST.

WINNIPEG MB

R3C 4K4

LTO BOX NO... 97
CLIENT FILE... BRADY LAND FILL BO 4559 V2
PRODUCED BY... M.DERKSEN

ACCEPTED THIS 6TH DAY OF FEBRUARY, 1992 BY J.MOFFAT FOR THE DISTRICT REGISTRAR OF THE LAND TITLES DISTRICT OF WINNIPEG.

CERTIFIED TRUE EXTRACT PRODUCED FROM THE LAND TITLES DATA STORAGE SYSTEM ON 2011/11/04 OF TITLE NUMBER 1233785

MANITOBA

TITLE NO:

1233784

1

RECORD OF TITLE

ACCEPTED

PRODUCED FOR.. CITY OF WINNIPEG (LAND & DEV.)

PAGE:

R3C 4K4

1992/02/06

CERTIFIED TRUE EXTRACT PRODUCED FROM THE LAND TITLES DATA STORAGE SYSTEM ON 2011/11/04 OF TITLE NUMBER

STATUS OF TITLE..... ORIGINATING OFFICE..... WINNIPEG

ADDRESS..... 2ND FLOOR

REGISTERING OFFICE..... WINNIPEG REGISTRATION DATE.....

65 GARRY ST. WINNIPEG MB

COMPLETION DATE.....

LTO BOX NO.... 97

CONSOLIDATION.....

1992/02/27 NO

CLIENT FILE... BRADY LANF FILL 4559 V2 PRODUCED BY... M.DERKSEN

LEGAL DESCRIPTION:

THE CITY OF WINNIPEG

IS REGISTERED OWNER SUBJECT TO SUCH ENTRIES RECORDED HEREON IN THE FOLLOWING DESCRIBED LAND:

ALL THOSE PORTIONS OF OTM LOT 103 AND OF THE N 1/2 OF OTM LOT 102 PARISH OF ST NORBERT WHICH LIE TO THE SOUTH WEST OF THE SOUTH-WESTERN LIMIT OF PUBLIC ROAD PLAN 6788 WLTO

CHARGE(S):

REGISTRATION NUMBER	EFFECT ON TITLE	AFFECTING INSTRUMENT	INST TYPE	RUMENT STATUS	NOTES
85-41775 WPG	ACTIVE		CAV	ACC	NE 40 FT PERP

ADDRESS(ES) FOR SERVICE: NAME AND ADDRESS EFFECT

POSTAL CODE FIRM NUMBER

ACTIVE

CITY OF WINNIPEG (LAW)

R3B 1J1

29

3RD FLOOR 185 KING ST. WPG., MB.

ORIGINATING INSTRUMENT(S):

REGISTRATION NUMBER REG. DATE CONSIDERATION SWORN VALUE

1510524 WPG

\$0.00

\$0.00

PRESENTED BY:

TREQ 1992/02/06

FROM/BY:

CITY OF WINNIPEG (LAW) THE CITY OF WINNIPEG

TO:

FROM TITLE NUMBER(S):

C57535

WPG PART

PARISH PLAN INDEX:

LOT TYPE **PARISH**

OUTER TWO MILE LOT

ST NORBERT

NOTE:

103

N1/2SOUTH WEST OF PTH #101 PLAN 6788 OUTER TWO MILE LOT

ST NORBERT

SOUTH WEST OF PTH #101 PLAN 6788

***** RECORD OF TITLE 1233784 WPG CONTINUED ON NEXT PAGE *********

MANITOBA

TITLE NO:

PAGE:

1233784

RECORD OF TITLE

STATUS OF TITLE......
ORIGINATING OFFICE..... ACCEPTED WINNIPEG REGISTERING OFFICE..... WINNIPEG

REGISTRATION DATE..... 1992/02/06 COMPLETION DATE..... 1992/02/27 CONSOLIDATION..... NO

PRODUCED FOR.. CITY OF WINNIPEG (LAND & DEV.)

ADDRESS..... 2ND FLOOR

65 GARRY ST. WINNIPEG MB

R3C 4K4

LTO BOX NO.... 97

CLIENT FILE... BRADY LANF FILL 4559 V2

PRODUCED BY... M.DERKSEN

ACCEPTED THIS 6TH DAY OF FEBRUARY, 1992 BY J.MOFFAT FOR THE DISTRICT REGISTRAR OF THE LAND TITLES DISTRICT OF WINNIPEG.

CERTIFIED TRUE EXTRACT PRODUCED FROM THE LAND TITLES DATA STORAGE SYSTEM ON 2011/11/04 OF TITLE NUMBER 1233784

******* END OF RECORD OF TITLE 1233784 WPG ******************

MANITOBA

TITLE NO:

1240478

RECORD OF TITLE

PAGE:

R3C 4K4

1

STATUS OF TITLE..... **ACCEPTED** ADDRESS..... 2ND FLOOR

PRODUCED FOR.. CITY OF WINNIPEG (LAND & DEV.)

ORIGINATING OFFICE.....
REGISTERING OFFICE..... WINNIPEG WINNIPEG REGISTRATION DATE..... 1992/04/22 1992/05/01

65 GARRY ST.

WINNIPEG MB

COMPLETION DATE.....

LTO BOX NO... 97
CLIENT FILE... BRADY LAND FILL BO 4559 V2
PRODUCED BY... M.DERKSEN

CONSOLIDATION..... NO

LEGAL DESCRIPTION:

THE CITY OF WINNIPEG

IS REGISTERED OWNER SUBJECT TO SUCH ENTRIES RECORDED HEREON IN THE FOLLOWING DESCRIBED LAND:

ALL THOSE PORTIONS OF OTM LOTS 104, 105 AND 106 PARISH OF ST NORBERT WHICH LIE TO THE SW OF PUBLIC HIGHWAY PLAN 6788 WLTO EXC ALL MINES AND MINERALS AS THE SAME ARE MORE FULLY SETFORTH IN TRANSFER NO.A37539 WLTO AND EXC OUT OF SAID LOT 106, PLAN 21972 WLTO

CHARGE(S):

REGISTRATION NUMBER	EFFECT ON TITLE	AFFECTING INSTRUMENT		RUMENT STATUS	NOTES	
85-63278 WPG	ACTIVE		CAV	ACC	AFF: PART	

ADDRESS(ES) FOR SERVICE:

EFFECT NAME AND ADDRESS POSTAL CODE FIRM NUMBER

ACTIVE

CITY OF WINNIPEG (LAW)

29 R3B 1J1

510 MAIN STREET

WINNIPEG, MB

ORIGINATING INSTRUMENT(S):

CONSIDERATION SWORN VALUE REGISTRATION NUMBER TYPE REG. DATE

1533347 WPG

1992/04/22

\$1.00

\$125,000.00

PRESENTED BY:

CITY OF WINNIPEG (LAW)

FROM/BY:

H.M. THE QUEEN (MANITOBA)

THE CITY OF WINNIPEG T0:

FROM TITLE NUMBER(S):

899961 WPG BAL

PARISH PLAN INDEX:

L₀T TYPE **PARISH**

OUTER TWO MILE LOT

ST NORBERT

NOTE: 105

PART SW OF PL.6788 EXC RES

ST NORBERT

NOTE:

OUTER TWO MILE LOT PART SW OF PL.6788 EXC RES

106

ST NORBERT OUTER TWO MILE LOT

NOTE:

PART SW OF PL.6788 EXC PL.21972 & EXC RES

CERTIFIED TRUE EXTRACT PRODUCED FROM THE LAND TITLES DATA STORAGE SYSTEM ON 2011/11/07 OF TITLE NUMBER 1240478

***** RECORD OF TITLE 1240478 WPG CONTINUED ON NEXT PAGE *********

MANITOBA

TITLE NO:

1240478

R3C 4K4

RECORD OF TITLE

PAGE:

STATUS OF TITLE..... ACCEPTED ORIGINATING OFFICE..... WINNIPEG WINNIPEG REGISTERING OFFICE.....

REGISTRATION DATE..... 1992/04/22 COMPLETION DATE..... 1992/05/01 CONSOLIDATION..... NO

PRODUCED FOR.. CITY OF WINNIPEG (LAND & DEV.)

ADDRESS..... 2ND FLOOR

65 GARRY ST. WINNIPEG MB

LTO BOX NO.... 97

CLIENT FILE... BRADY LAND FILL BO 4559 V2 PRODUCED BY... M.DERKSEN

ACCEPTED THIS 22ND DAY OF APRIL, 1992 BY W.BROWN FOR THE DISTRICT REGISTRAR OF THE LAND TITLES DISTRICT OF WINNIPEG.

CERTIFIED TRUE EXTRACT PRODUCED FROM THE LAND TITLES DATA STORAGE SYSTEM ON 2011/11/07 OF TITLE NUMBER 1240478

MANITOBA

TITLE NO:

1233795

RECORD OF TITLE

STATUS OF TITLE..... **ACCEPTED** ORIGINATING OFFICE.....

WINNIPEG WINNIPEG

PRODUCED FOR.. CITY OF WINNIPEG (LAND & DEV.)

\$0.00

PAGE:

ADDRESS..... 2ND FLOOR

65 GARRY ST. WINNIPEG MB

R3C 4K4

REGISTRATION DATE..... 1992/02/06 COMPLETION DATE.....

1992/02/27

CONSOLIDATION..... NO

REGISTERING OFFICE.....

LTO BOX NO.... 97

CLIENT FILE... BRADY LAND FILL BO 4559 V2 PRODUCED BY... M.DERKSEN

LEGAL DESCRIPTION:

THE CITY OF WINNIPEG

IS REGISTERED OWNER SUBJECT TO SUCH ENTRIES RECORDED HEREON IN

ALL MINES AND MINERALS WHICH MAY BE FOUND IN, UPON OR UNDER

ALL THOSE PORTIONS OF OTM LOTS 104, 105 AND 106 OF THE PARISH OF ST NORBERT, WHICH LIE TO THE SOUTH-WEST OF THE SOUTH-WESTERN LIMIT OF PUBLIC ROAD PLAN 6788 WLTO, EXC PLAN 21972 WLTO

CHARGE(S):

NO CHARGES EXIST ON THIS TITLE

ADDRESS(ES) FOR SERVICE: FFFFCT

NAME AND ADDRESS POSTAL CODE FIRM NUMBER

CITY OF WINNIPEG (LAW) ACTIVE

29 R3B 1J1

3RD FLOOR 185 KING ST. WPG., MB.

ORIGINATING INSTRUMENT(S):

REGISTRATION NUMBER TYPE CONSIDERATION SWORN VALUE REG. DATE

1510519 WPG \$0.00 TREQ 1992/02/06

CITY OF WINNIPEG (LAW) PRESENTED BY: THE CITY OF WINNIPEG FROM/BY:

FROM TITLE NUMBER(S):

E12058 WPG PART 740380 WPG PART

PARISH PLAN INDEX:

PARISH LOT **TYPE**

OUTER TWO MILE LOT ST NORBERT

MINES AND MINERALS IN PART OUTER TWO MILE LOT ST NORBERT 105

MINES AND MINERALS IN PART NOTE:

OUTER TWO MILE LOT 106 ST NORBERT

NOTE: MINES AND MINERALS IN PART

> ACCEPTED THIS 6TH DAY OF FEBRUARY, 1992 BY J.MOFFAT FOR THE DISTRICT REGISTRAR OF THE LAND TITLES DISTRICT OF WINNIPEG.

CERTIFIED TRUE EXTRACT PRODUCED FROM THE LAND TITLES DATA STORAGE SYSTEM ON 2011/11/04 OF TITLE NUMBER 1233795

************** END OF RECORD OF TITLE 1233795 WPG ****************

MANITOBA

TITLE NO:

PAGE:

1789669

1

RECORD OF TITLE

STATUS OF TITLE.....

PRODUCED FOR.. CITY OF WINNIPEG (LAND & DEV.)

ACCEPTED ORIGINATING OFFICE..... WINNIPEG WINNIPEG

ADDRESS..... 2ND FLOOR 65 GARRY ST.

REGISTERING OFFICE..... REGISTRATION DATE..... 2001/03/14

WINNIPEG MB

COMPLETION DATE...... 2001/03/23 CONSOLIDATION..... NO

LTO BOX NO.... 97 CLIENT FILE... BRADY LAND FILL BO 4559 V2 PRODUCED BY... M.DERKSEN

LEGAL DESCRIPTION:

THE MANITOBA HYDRO-ELECTRIC BOARD

IS REGISTERED OWNER SUBJECT TO SUCH ENTRIES RECORDED HEREON, IN THE FOLLOWING DESCRIBED LAND:

ALL THOSE PORTIONS OF OTM LOTS 86 AND 87 PARISH OF ST NORBERT REQUIRED FOR A POWER TRANSMISSION LINE RIGHT OF WAY AS SAME IS SHOWN BORDERED ON A PLAN FILED AS NO. 15762

CHARGE(S):

NO CHARGES EXIST ON THIS TITLE

ADDRESS(ES) FOR SERVICE: **EFFECT** NAME AND ADDRESS

POSTAL CODE FIRM NUMBER

R3C 2P4

260

MANITOBA HYDRO /PROPERTY DEPT. **ACTIVE**

820 TAYLOR AVENUE P.O. BOX 815 WINNIPEG MB

ORIGINATING INSTRUMENT(S):

SWORN VALUE REGISTRATION NUMBER TYPE REG. DATE CONSIDERATION

2578894 WPG \$0.00 EREQ 2001/03/14 \$0.00

PRESENTED BY: WLTO CONVERSION

FROM/BY: WINNIPEG LAND TITLES OFFICE - CONVERSIONS

TO:

FROM TITLE NUMBER(S):

G94280 WPG ALL

PARISH PLAN INDEX:

LOT TYPE **PARISH**

OUTER TWO MILE LOT ST NORBERT

NOTE: TRANSMISSION R/O/W PL 15762 ST NORBERT OUTER TWO MILE LOT

NOTE:

TRANSMISSION R/O/W PL 15762

SURVEY PLAN INDEX:

BLOCK PLAN LOT

15762

NOTE: TRANSMISSION R/O/W IN OT 86 & 87 NO

CERTIFIED TRUE EXTRACT PRODUCED FROM THE LAND TITLES DATA STORAGE SYSTEM ON 2011/11/04 OF TITLE NUMBER

******* RECORD OF TITLE 1789669 WPG CONTINUED ON NEXT PAGE *********

MANITOBA

TITLE NO:

1789669

RECORD OF TITLE

PAGE:

STATUS OF TITLE......
ORIGINATING OFFICE..... **ACCEPTED** WINNIPEG REGISTERING OFFICE..... WINNIPEG

2001/03/14

2001/03/23 COMPLETION DATE..... CONSOLIDATION....

REGISTRATION DATE.....

PRODUCED FOR.. CITY OF WINNIPEG (LAND & DEV.)

ADDRESS..... 2ND FLOOR

65 GARRY ST. WINNIPEG MB

R3C 4K4

LTO BOX NO.... 97

CLIENT FILE... BRADY LAND FILL BO 4559 V2

PRODUCED BY... M.DERKSEN

DUPLICATE PRODUCED FOR. HOLD FOR PROD OF DUPL CT NO(S) ON

2001/03/26

ADDRESS..... G94280

POSTAL CODE.....

ACCEPTED THIS 14TH DAY OF MARCH, 2001 BY W.KNIGHT FOR THE DISTRICT REGISTRAR OF THE LAND TITLES DISTRICT OF WINNIPEG.

CERTIFIED TRUE EXTRACT PRODUCED FROM THE LAND TITLES DATA STORAGE SYSTEM ON 2011/11/04 OF TITLE NUMBER 1789669

************** END OF RECORD OF TITLE 1789669 WPG **************

MANITOBA -

TITLE NO:

1782108

RECORD OF TITLE

STATUS OF TITLE..... ACCEPTED WINNIPEG

PRODUCED FOR.. CITY OF WINNIPEG (LAND & DEV.)

ADDRESS..... 2ND FLOOR

65 GARRY ST. WINNIPEG MB

PAGE:

ORIGINATING OFFICE.....
REGISTERING OFFICE..... WINNIPEG REGISTRATION DATE..... 2001/02/08 COMPLETION DATE..... 2001/02/20

LTO BOX NO.... 97

R3C 4K4

1

CONSOLIDATION..... NO

CLIENT FILE... BRADY LAND FILL BO 4559 V2 PRODUCED BY... M.DERKSEN

LEGAL DESCRIPTION:

THE MANITOBA HYDRO-ELECTRIC BOARD

IS REGISTERED OWNER SUBJECT TO SUCH ENTRIES RECORDED HEREON, IN THE FOLLOWING DESCRIBED LAND:

ALL THOSE PORTIONS OF OTM LOTS 80, 81 AND 82 PARISH OF ST. NORBERT SHOWN AS RIGHT OF WAY OF A POWER TRANSMISSION LINE FILED AS NO. 15762 WLTO

CHARGE(S):

REGISTRATION NUMBER	AFFECTING INSTRUMENT		RUMENT Status	NOTES
157173 WPG 207320 WPG		CAV CAV	ACC ACC	

ADDRESS(ES) FOR SERVICE:

EFFECT NAME AND ADDRESS POSTAL CODE FIRM NUMBER

ACTIVE MANITOBA HYDRO /PROPERTY DEPT. R3C 2P4 260

820 TAYLOR AVENUE P.O. BOX 815

WINNIPEG MB

ORIGINATING INSTRUMENT(S):

REGISTRATION NUMBER TYPE REG. DATE CONSIDERATION SWORN VALUE

2570725 WPG

2001/02/08 EREQ

\$0.00

\$0.00

PRESENTED BY:

WLTO CONVERSION

FROM/BY: WINNIPEG LAND TITLES OFFICE - CONVERSIONS

T0:

FROM TITLE NUMBER(S):

H24805

WPG ALL

PARISH PLAN INDEX:

LOT

NOTE:

PARISH

80 OUTER TWO MILE LOT

ST NORBERT PART FOR R/O/W TRANSMISSION LINE PL 15762

OUTER TWO MILE LOT 81 ST NORBERT

NOTE: PART FOR R/O/W TRANSMISSION LINE PL 15762

82 OUTER TWO MILE LOT ST NORBERT

NOTE: PART FOR R/O/W TRANSMISSION LINE PL 15762

CERTIFIED TRUE EXTRACT PRODUCED FROM THE LAND TITLES DATA STORAGE SYSTEM ON 2011/11/04 OF TITLE NUMBER 1782108

***** RECORD OF TITLE 1782108 WPG CONTINUED ON NEXT PAGE *********

MANITOBA

RECORD OF TITLE

TITLE NO:

1782108

PAGE:

ACCEPTED STATUS OF TITLE.... ORIGINATING OFFICE..... WINNIPEG REGISTERING OFFICE..... WINNIPEG REGISTRATION DATE.....

2001/02/08 2001/02/20

COMPLETION DATE..... NO

CONSOLIDATION....

PRODUCED FOR.. CITY OF WINNIPEG (LAND & DEV.)

ADDRESS..... 2ND FLOOR

65 GARRY ST. WINNIPEG MB

R3C 4K4

LTO BOX NO.... 97

CLIENT FILE... BRADY LAND FILL BO 4559 V2

PRODUCED BY... M.DERKSEN

SURVEY PLAN INDEX:

NOTE:

LOT

BLOCK

PLAN

15762

TRANSMISSION LINE IN OTM LOTS 80 TO 82 NO

DUPLICATE PRODUCED FOR. HOLD FOR PROD OF DUPL CT NO(S) ON ADDRESS...... H24805 2001/02/22

POSTAL CODE.....

ACCEPTED THIS 8TH DAY OF FEBRUARY, 2001 BY W.KNIGHT FOR THE DISTRICT REGISTRAR OF THE LAND TITLES DISTRICT OF WINNIPEG.

CERTIFIED TRUE EXTRACT PRODUCED FROM THE LAND TITLES DATA STORAGE SYSTEM ON 2011/11/04 OF TITLE NUMBER 1782108

****************** END OF RECORD OF TITLE 1782108 WPG **************

TITLE NO:

PAGE:

1469989

1

RECORD OF TITLE

STATUS OF TITLE..... ACCEPTED

PRODUCED FOR.. CITY OF WINNIPEG (LAND & DEV.)

ADDRESS..... 2ND FLOOR

65 GARRY ST.

ORIGINATING OFFICE..... WINNIPEG REGISTERING OFFICE..... WINNIPEG **REGISTRATION DATE.....** 1996/12/10 **COMPLETION DATE.....** 1996/12/23

CONSOLIDATION..... NO

WINNIPEG MB **LTO BOX NO....** 97

CLIENT FILE... BRADY LAND FILL BO 4559 V2

PRODUCED BY... M.DERKSEN

LEGAL DESCRIPTION:

THE MANITOBA HYDRO-ELECTRIC BOARD

IS REGISTERED OWNER SUBJECT TO SUCH ENTRIES RECORDED HEREON IN THE FOLLOWING DESCRIBED LAND:

PARCEL 1: ALL THOSE PORTIONS OF RL 75 TO 80 PARISH OF ST NORBERT SHOWN COLOURED PINK ON POWER TRANSMISSION LINE PLAN 9349 WLTO EXC OUT OF SAID RL 75 TO 80 PLAN 26397 WLTO AND EXC OUT OF SAID RL 75 ROAD PLAN 34043 WLTO

PARCEL 2: ALL THOSE PORTIONS OF OTM LOTS 80 TO 87 AND LOT 90 PARISH OF ST NORBERT

SHOWN COLOURED PINK ON POWER TRANSMISSION LINE PLAN 9349 WLTO EXC OUT OF SAID OTM LOTS 83 AND 84 OF SAID PARCEL 2: PLAN 10335 WLTO AND EXC OUT OF SAID OTM LOTS 80 TO 82 OF SAID PARCEL 2:PLAN 26398 WLTO AND EXC OUT OF SAID OTM LOTS 83 TO 85 OF SAID PARCEL 2: ALL MINES AND MINERALS AS MAY BE FOUND TO EXIST WITHIN UPON OR UNDER SAID LOTS

PARCEL 3: ALL THOSE PORTIONS OF OTM LOTS 88 AND 89 PARISH OF ST NORBERT SHOWN COLOURED GREEN ON POWER TRANSMISSION LINE PLAN 9349 WLTO

CHARGE(S):

REGISTRATION NUMBER	EFFECT ON TITLE	AFFECTING INSTRUMENT	INST TYPE	RUMENT Status	NOTES
K64721 WPG 1887957 WPG			E E	ACC ACC	PLAN 10335 CT ISSUED PL 30755 & 30756 CT ISSUE

ADDRESS(ES) FOR SERVICE:

EFFECT NAME AND ADDRESS POSTAL CODE FIRM NUMBER

ACTIVE

MANITOBA HYDRO /PROPERTY DEPT.

R3C 2P4

260

820 TAYLOR AVENUE P.O. BOX 815

WINNIPEG MB

ORIGINATING INSTRUMENT(S):

REGISTRATION NUMBER TYPE REG. DATE CONSIDERATION SWORN VALUE

2091872 WPG

1996/12/10

\$0.00

\$0.00

PRESENTED BY:

TREQ

CITY OF WINNIPEG (LAW)

THE MANITOBA HYDRO-ELECTRIC BOARD

T0:

FROM/BY:

CERTIFIED TRUE EXTRACT PRODUCED FROM THE LAND TITLES DATA STORAGE SYSTEM ON 2011/11/04 OF TITLE NUMBER 1469989

***** RECORD OF TITLE 1469989 WPG CONTINUED ON NEXT PAGE **********

MANI POBA

TITLE NO: 1469989

RECORD OF TITLE

PAGE:

STATUS OF TITLE..... ACCEPTED ORIGINATING OFFICE..... WINNIPEG REGISTERING OFFICE..... WINNIPEG REGISTRATION DATE..... 1996/12/10 PRODUCED FOR.. CITY OF WINNIPEG (LAND & DEV.) ADDRESS..... 2ND FLOOR

65 GARRY ST. WINNIPEG MB

R3C 4K4

COMPLETION DATE..... 1996/12/23 CONSOLIDATION..... NO

LTO BOX NO.... 97

CLIENT FILE... BRADY LAND FILL BO 4559 V2

PRODUCED BY... M.DERKSEN

FROM TITLE NUMBER(S):

1387819 WPG BAL

PARISH PLAN INDEX:

LOT **TYPE** **PARISH**

OUTER TWO MILE LOT ST NORBERT

PT FOR ROW PL 9349 (PINK) EXC PL 26398 NOTE:

OUTER TWO MILE LOT ST NORBERT

NOTE: PT FOR ROW PL 9349 (PINK) EXC PL 26398

82 OUTER TWO MILE LOT ST NORBERT

NOTE: PT FOR ROW PL 9349 (PINK) EXC PL 26398

ST NORBERT 83 OUTER TWO MILE LOT PT FOR ROW PL 9349 (PINK) EXC PL 10335 & EXC RES NOTE:

OUTER TWO MILE LOT ST NORBERT

NOTE: PT FOR ROW PLAN 9349 (PINK) EXC PL 10335 & RES

OUTER TWO MILE LOT ST NORBERT 85

NOTE: PT FOR ROW PLAN 9349 (PINK) EXC RES

ST NORBERT OUTER TWO MILE LOT 86

PT FOR ROW PLAN 9349 (PINK) NOTE:

OUTER TWO MILE LOT ST NORBERT PT FOR ROW PLAN 9349 (PINK)

OUTER TWO MILE LOT ST NORBERT 88

NOTE: PT FOR ROW PL 9349 (GREEN)

89 OUTER TWO MILE LOT ST NORBERT

PT FOR ROW PL 9349 (GREEN) NOTE: OUTER TWO MILE LOT 90 ST NORBERT

NOTE: PT FOR ROW PL 9349 (PINK)

RIVER LOT ST NORBERT 75

PT FOR ROW PL 9349 (PINK) & EXC PL'S 26397 & 34043 NOTE:

RIVER LOT ST NORBERT 76

PT FOR ROW PL 9349 (PINK) EXC PLAN 26397 NOTE:

RIVER LOT ST NORBERT

PT FOR ROW PL 9349 (PINK) EXC PLAN 23697

RIVER LOT 78 ST NORBERT

PT FOR ROW PL 9349 (PINK) EXC PLAN 23697 /ER LOT ST NORBERT NOTE:

RIVER LOT 79 PT FOR ROW PL 9349 (PINK) EXC PL 23697 NOTE:

ST NORBERT

RIVER LOT

NOTE: PT FOR ROW PL 9349 (PINK) EXC PL 23697

SURVEY PLAN INDEX:

NOTE:

BLOCK LOT

PLAN

PINK & GREEN EXC PL'S 10355,26397,26398,34043 & RES

DUPLICATE PRODUCED FOR.

CITY OF WINNIPEG (LAW)

ON 1996/12/24

ADDRESS.....

3RD FLOOR 185 KING ST.

WINNIPEG MB

POSTAL CODE..... R3B 1J1

CERTIFIED TRUE EXTRACT PRODUCED FROM THE LAND TITLES DATA STORAGE SYSTEM ON 2011/11/04 OF TITLE NUMBER 1469989

MANITOBA

TITLE NO:

1469989

RECORD OF TITLE

PAGE:

3

ACCEPTED STATUS OF TITLE..... ORIGINATING OFFICE.....
REGISTERING OFFICE..... WINNIPEG WINNIPEG REGISTRATION DATE..... 1996/12/10

CONSOLIDATION......NO

PRODUCED FOR.. CITY OF WINNIPEG (LAND & DEV.)

ADDRESS..... 2ND FLOOR

65 GARRY ST. WINNIPEG MB

R3C 4K4

LTO BOX NO.... 97 **COMPLETION DATE......** 1996/12/23

CLIENT FILE... BRADY LAND FILL BO 4559 V2 PRODUCED BY... M.DERKSEN

ACCEPTED THIS 10TH DAY OF DECEMBER, 1996 BY A.SLOBODIAN FOR THE DISTRICT REGISTRAR OF THE LAND TITLES DISTRICT OF WINNIPEG.

CERTIFIED TRUE EXTRACT PRODUCED FROM THE LAND TITLES DATA STORAGE SYSTEM ON 2011/11/04 OF TITLE NUMBER

1469989 WPG ************** ******* END OF RECORD OF TITLE

MANITOBA

TITLE NO:

1201379

R3C 4K4

RECORD OF TITLE

PAGE:

1

STATUS OF TITLE......
ORIGINATING OFFICE..... **ACCEPTED** WINNIPEG PRODUCED FOR.. CITY OF WINNIPEG (LAND & DEV.) ADDRESS..... 2ND FLOOR

REGISTERING OFFICE..... WINNIPEG REGISTRATION DATE..... 1991/04/22

65 GARRY ST.

WINNIPEG MB

COMPLETION DATE...... 1991/04/22 CONSOLIDATION......NO

LTO BOX NO.... 97

CLIENT FILE... BRADY LAND FILL BO 4559 V2 PRODUCED BY... M.DERKSEN

LEGAL DESCRIPTION:

TRANS-CANADA PIPELINES LIMITED

IS REGISTERED OWNER SUBJECT TO SUCH ENTRIES RECORDED HEREON IN THE FOLLOWING DESCRIBED LAND:

FIRSTLY: SP LOT 4 PLAN 26397 WLTO

IN RL 75 TO 80 PARISH OF SAINT NORBERT

SECONDLY: SP LOT 1 PLAN 26398 WLTO

IN OTM LOTS 80 TO 84 PARISH OF SAINT NORBERT

CHARGE(S):

REGISTRATION NUMBER	EFFECT ON TITLE	AFFECTING INSTRUMENT		RUMENT STATUS	NOTES
K77607* WPG L30303* WPG 81-39566* WPG 82-17236* WPG 82-39653* WPG 1422409 WPG 1657949 WPG	ACTIVE ACTIVE ACTIVE ACTIVE ACTIVE INACTIVE	1664070 WPG 1665565 WPG 1665565 WPG	M M M CREQ CAV NREQ DF NREQ DF	ACC ACC ACC ACC DIS DIS ACC ACC	SEE INSTRUMENT

TITLE NOTE(S):

ACTIVE

ON NEXT DEALING, AMEND LAND DESCRIPTION OF SECOND PARCEL TO READ

ACTIVE AS FOLLOWS: IN OTM LOTS 80 TO 82 PARISH OF SAINT NORBERT

ACTIVE A. MAPES 1991/06/18

ADDRESS(ES) FOR SERVICE:

EFFECT NAME AND ADDRESS POSTAL CODE FIRM NUMBER

ACTIVE

TRANS-CANADA PIPELINES LTD. 330 NINTH AVENUE WEST

CALGARY AB

CERTIFIED TRUE EXTRACT PRODUCED FROM THE LAND TITLES DATA STORAGE SYSTEM ON 2011/11/04 OF TITLE NUMBER 1201379

******** RECORD OF TITLE 1201379 WPG CONTINUED ON NEXT PAGE *********

MANITOBA

TITLE NO:

1201379

RECORD OF TITLE

PRODUCED FOR.. CITY OF WINNIPEG (LAND & DEV.)

PAGE:

ADDRESS..... 2ND FLOOR

65 GARRY ST.

R3C 4K4

WINNIPEG MB LTO BOX NO.... 97

CLIENT FILE... BRADY LAND FILL BO 4559 V2

PRODUCED BY... M.DERKSEN

ORIGINATING INSTRUMENT(S):

STATUS OF TITLE.....

ORIGINATING OFFICE.....

REGISTERING OFFICE.....

REGISTRATION DATE..... COMPLETION DATE.....

CONSOLIDATION.....

REGISTRATION NUMBER TYPE

REG. DATE

CONSIDERATION

SWORN VALUE

1410051 WPG

TREQ

NO

1991/04/22

\$0.00

\$0.00

PRESENTED BY: FROM/BY: WLTO SURVEY OFFICE

ACCEPTED

WINNIPEG

WINNIPEG 1991/04/22

1991/04/22

TRANS-CANADA PIPE LINES LIMITED

T0:

FROM TITLE NUMBER(S):

1202052 WPG ALL

SURVEY PLAN INDEX:

BLOCK LOT

PLAN

26397

NOTE:

1

26398

NOTE:

ACCEPTED THIS 22ND DAY OF APRIL, 1991 BY A.MAPES FOR THE DISTRICT REGISTRAR OF THE LAND TITLES DISTRICT OF WINNIPEG.

CERTIFIED TRUE EXTRACT PRODUCED FROM THE LAND TITLES DATA STORAGE SYSTEM ON 2011/11/04 OF TITLE NUMBER 1201379

1201379 WPG ************* ****************** END OF RECORD OF TITLE

APPENDIX C

CITY COUNCIL APPROVAL OF GARBAGE AND RECYCLING MASTER PLAN

Minute No. 654

Report – Standing Policy Committee on Infrastructure Renewal and Public Works – October 3, 2011

Item No. 1 Garbage and Recycling Master Plan

COUNCIL DECISION:

Council concurred in the recommendation of the Standing Policy Committee on Infrastructure Renewal and Public Works, as amended, and adopted the following:

1. That in order to achieve a greater than 50% waste diversion rate, the Comprehensive Integrated Waste Management Strategy, consisting of the following recommendations, be approved for implementation starting in 2012:

Garbage Collection System

- 1. That all single family residential premises served with manual and AutoBin collection be served with the automated garbage cart system consisting of one 240-litre cart collection per cycle, consistent with the existing automated garbage cart collection system in the northwest area of the city.
- 2. That replacement garbage carts for lost carts be provided to residents at cost.
- 3. That bulky waste service be provided at a charge of \$5.00 per item, up to a maximum of 10 items per collection.
- 4. That surplus waste be collected consistent with the bulky waste charge (\$5.00 per pickup of up to 3 standard size garbage bags).
- 5. That the abandoned waste collection service continue.
- 6. That collection system changes be initiated in 2012.

Diversion (including Recycling)

- 7. That all single family residential premises be served with the automated recycling cart system, consisting of one 240-litre cart collection per cycle.
- 8. That replacement recycling carts for lost carts be provided to residents at cost.
- 9. That additional or larger recycling carts be provided to residents at cost, with no limit on collection volume, where quantities justify.

DECISION MAKING HISTORY (continued):

- 10. That near term and longer term recycling processing capacity be secured to accommodate the growth in recycling.
- 11. That, subject to Recommendation No. 1, a leaf and yard waste collection program using approved compostable bags and/or hard-wall containers (e.g., old garbage cans) be implemented for 7 months per year on a bi-weekly collection basis and the existing Leaf-It Depots be closed in 2013.
- 12. That a source separated organics (kitchen organics) trial be conducted for residential households in 2014, subject to approval of capital budgets, and based on the results, recommendations be brought forward regarding a full-scale program with an implementation by 2017.
- 13. That, based on results of the source separated organics trial program and subject to capital budget approval, a full scale source separated organics program be implemented.
- 14. That all organics collected through the above programs be composted at composting facilities to be developed at Brady Road Landfill site, subject to capital budget approval.
- 15. That, subject to the approval of capital budgets, beginning in 2013, up to 4
 Community Resource Recovery Centres (CRRCs) be developed in strategic locations, with initial sites at Brady Road Landfill and in the north area of the city (location to be determined), and that an access fee of \$5.00 be applied for all material except those covered under other programs, such as household hazardous waste, electronic waste or recycling.
- 16. That non-profit organizations and product stewards be considered for partnership at CRRCs to divert material rather than disposing of it.
- 17. That discussions with the multifamily residential sector be ongoing for future program improvements including, but not limited to, improved recycling and possible future source separated organics.

Brady Road Landfill/Brady Road Resource Management Facility

18. That the focus of Brady Road Landfill area be changed from waste burial to resource recovery, and therefore be renamed as the Brady Road Resource Management Facility.

DECISION MAKING HISTORY (continued):

Implementation Requirements and Ongoing

- 19. That staffing for 2012 to carry out the foregoing programs per Table 6 Proposed Staff Plan be approved in advance of approval of the 2012 Operating Budget.
- 20. That the program costs be funded through a combination of property tax support and a user fee collected on the water bill, with property taxes supporting the diversion programs and the user fee funding the balance of garbage collection costs.
- 21. That a user fee charge of \$4.17 per single-family dwelling unit per month, as defined by the Solid Waste By-law No. 1340/76 of seven or less dwellings per property, billed quarterly (\$12.50/3 months) on the water bill, be approved, to be implemented no earlier than October 1, 2012, and that a waste diversion reserve fund be established where all surplus monies collected through this user fee be dedicated to waste diversion programs.
- 22. That a first charge on the 2012 Capital Budget be authorized in an amount of \$16.6 million in accordance with Subsection 288(2) of The City of Winnipeg Charter to allow timely contract award for the development and purchase of automated recycling and garbage carts for delivery in 2012 as recommended in No. 1 and No. 7 above and that the related financing requirements be referred to the 2012 Capital Budget Process, broken down as follows:
 - A. \$9.35 million for recycling carts in the Solid Waste Utility's 2012 Provision for Implementation of the Waste Management Strategy capital project and
 - B. \$7.25 million for a new 2012 capital project Provision for Implementation of the Waste Management Strategy Automated Garbage Carts in the General Revenue Fund.
- 23. That a first charge on the 2012 Capital Budget be authorized in an amount of \$400,000 in accordance with Subsection 288(2) of The City of Winnipeg Charter to allow for timely contract award for the development and implementation of the billing system changes as recommended in No. 20 for the Solid Waste Utility's 2012 Provision for Implementation of the Waste Management Strategy capital project and that the related financing requirements be referred to the 2012 Capital Budget process.

DECISION MAKING HISTORY (continued):

- 24. That authority be delegated to the Chief Administrative Officer, in order to shorten the time-period for approval of contracts critical for 2012 implementation such as, garbage collection services estimated at \$7,300,000, recycling collection services estimated at \$4,700,000 and yard waste collection services estimated at \$2,500,000 per year to allow time for the successful bidder(s) to order equipment
- 25. That a communication plan, as well as a promotion and education and enforcement plan, be developed to support these recommendations as well as existing programs.
- 26. That the Solid Waste By-law No. 1340/76 be updated with recommendations from the master plan and be approved by City Council no later than September 2012.
- 27. That small commercial establishments eligible for garbage collection service under the Solid Waste By-law No. 1340/76, be charged the same user fee as single-family dwelling units and therefore be eligible for the same waste diversion services.
- 28. That the Winnipeg Public Service publish an annual report on the status of the Master Plan
- 29. That discussions with industrial, commercial and institutional sectors, and construction and demolition sectors be ongoing for future program improvements.
- 30. That a Waste and Diversion Advisory Committee of knowledgeable volunteer citizens (similar to the Active Transportation Advisory Committee) be created to work with the Public Service to provide advice and recommendations for the completion, implementation, and continual improvement of the Garbage and Recycling Master Plan."
- 2. That the Proper Officers be authorized to do all things necessary to implement the intent of the foregoing.

DECISION MAKING HISTORY:

Moved by Councillor Vandal,

That the recommendation of the Standing Policy Committee on Infrastructure Renewal and Public Works be adopted.

Moved by Councillor Vandal,

That Rule 7(1) of the Procedure By-law be suspended to allow Council sit beyond 12:00 o'clock noon to complete its agenda.

Carried

Moved by Councillor Gerbasi, Seconded by Councillor Vandal,

That the item be amended by adding a new recommendation 1.30 which states:

"30. Be it resolved that a Waste and Diversion Advisory Committee of knowledgeable volunteer citizens (similar to the Active Transportation Advisory Committee) be created to work with the Public Service to provide advice and recommendations for the completion, implementation, and continual improvement of the Garbage and Recycling Master Plan."

Carried

Moved by Councillor Eadie, Seconded Councillor Smith,

That the item be amended by deleting recommendations 1.21 and 1.27 and replacing them with the following:

- "21. A. That user fee charges per single-family residential dwelling unit, as defined by the Solid Waste By-law No. 1340/76 of seven or less dwellings per property, be billed as follows:
 - i) \$2.09 per month collected quarterly on the water bill at \$6.25 for 3 months on properties having assessment values of 0 to \$199,999,

DECISION MAKING HISTORY (continued):

- ii) \$4.17 per month collected quarterly on the water bill at \$12.50 for 3 months on properties having assessment values of \$200,000 to \$399,999,
- iii) \$6.25 per month collected quarterly on the water bill at \$18.75 for 3 months on properties having assessment values of \$400,000 and greater,

be approved, to be implemented no earlier than October 1, 2012; and

- B. the property assessment values used to indicate what a single-family residential unit will pay quarterly be updated every five years to reflect changing assessment values; and
- C. a waste diversion reserve fund be established where all surplus monies collected through this user fee be dedicated to waste diversion programs; and
- D. changes in the garbage user fee must be approved by a two thirds vote of City Council."
- "27. That small commercial establishments eligible for garbage collection service under the Solid Waste By-law No. 1340/76, be charged the same user fee as single-family residential dwelling units with assessment values \$400,000 and greater and therefore be eligible for the same waste diversion services."

The amendment proposed by Councillors Eadie and Smith was put.

Councillor Swandel called for the yeas and nays, which were as follows:

4

Yea: Councillors Eadie, Pagtakhan, Smith and Wyatt

Nay: His Worship Mayor Katz, Councillors Browaty, Fielding, Gerbasi, Havixbeck, Orlikow, Sharma, Steen, Swandel, Vandal and Nordman.

and the amendment was declared lost.

4

Report – Standing Policy Committee on Infrastructure Renewal and Public Works – October 3, 2011

DECISION MAKING HISTORY (continued):

The motion for the adoption of the item, as amended, was put.

Councillor Eadie called for the yeas and nays, which were as follows:

Yea: His Worship Mayor Katz, Councillors Fielding, Gerbasi, Havixbeck, Orlikow, Sharma, Steen, Swandel, Vandal, Wyatt and Nordman.

Nay: Councillors Browaty, Eadie, Pagtakhan, and Smith.

and the motion was declared carried.

EXECUTIVE POLICY COMMITTEE RECOMMENDATION:

On October 12, 2011, due to a tie vote, the Executive Policy Committee submitted the matter to Council without recommendation.

Also, on October 12, 2011, the Executive Policy Committee received from Councillor R. Eadie, Mynarski Ward, a copy of his presentation, in opposition to the proposed fees outlined in Garbage and Recycling Master Plan.

STANDING COMMITTEE RECOMMENDATION:

On October 3, 2011, the Standing Policy Committee on Infrastructure Renewal and Public Works concurred in the recommendation of the Winnipeg Public Service with the following amendments:

- Add the following words at the end of Recommendation 12: "with an implementation by 2017"
- Add the following words at the end of Recommendation 15: "for all material except those covered under other programs, such as household hazardous waste, electronic waste or recycling"
- Add the following words at the end of Recommendation 21: "and that a waste diversion reserve fund be established where all surplus monies collected through this user fee be dedicated to waste diversion programs"

DECISION MAKING HISTORY (continued):

STANDING COMMITTEE RECOMMENDATION (continued):

• Add the following words at the end of Recommendation 25: "as well as existing programs",

and submitted the matter to the Executive Policy Committee and Council.

Also, on October 3, 2011, the Standing Policy Committee on Infrastructure Renewal and Public Works received from Peter Miller and Harvey Stevens, Green Action Centre, a presentation dated October 3, 2011 titled "Green Action Centre Comments" in support of the Garbage and Recycling Master Plan.

ADMINISTRATIVE REPORT

Title: Comprehensive Integrated Waste Management Strategy

(Garbage and Recycling Master Plan)

Critical Path: Standing Policy Committee on Infrastructure Renewal and

Public Works - Executive Policy Committee - Council

AUTHORIZATION

Author	Department Head	CFO	CAO
D.E. Drohomerski,	B. D. MacBride, P. Eng	M Ruta	D Joshi
C.E.T.	Director of Water and	Chief Financial	Chief Operating
Manager of Solid Waste	Waste	Officer	Officer
Services			

RECOMMENDATIONS

That in order to achieve a greater than 50% waste diversion rate, Council approves the Comprehensive Integrated Waste Management Strategy, consisting of the following recommendations, for implementation starting in 2012.

Garbage collection system

- That all single family residential premises served with manual and AutoBin collection be served with the automated garbage cart system consisting of one 240litre cart collection per cycle, consistent with the existing automated garbage cart collection system in the northwest area of the city.
- 2. That replacement garbage carts for lost carts be provided to residents at cost.
- 3. That bulky waste service be provided at a charge of \$5.00 per item, up to a maximum of ten items per collection.
- 4. That surplus waste be collected consistent with the bulky waste charge (\$5.00 per pickup of up to three standard size garbage bags).
- 5. That the abandoned waste collection service continue.
- 6. That collection system changes be initiated in 2012.

Diversion (including Recycling)

- 7. That all single family residential premises be served with the automated recycling cart system, consisting of one 240-litre cart collection per cycle.
- 8. That replacement recycling carts for lost carts be provided to residents at cost.
- 9. That additional or larger recycling carts be provided to residents at cost, with no limit on collection volume, where quantities justify.
- That near term and longer term recycling processing capacity be secured to accommodate the growth in recycling.
- 11. That, subject to recommendation #1 above, a leaf and yard waste collection program using approved compostable bags and/or hard-wall containers (e.g., old garbage cans) be implemented for seven months per year on a biweekly collection basis and the existing Leaf-It depots be closed in 2013.
- 12. That a source separated organics (kitchen organics) trial be conducted for residential households in 2014, subject to approval of capital budgets, and based on the results, recommendations be brought forward regarding a full-scale program.
- 13. That, based on results of the source separated organics trial program and subject to capital budget approval, a full scale source separated organics program be implemented.
- 14. That all organics collected through the above programs be composted at composting facilities to be developed at Brady Road landfill site, subject to capital budget approval.
- 15. That, subject to the approval of capital budgets, beginning in 2013, up to four Community Resource Recovery Centres (CRRCs) be developed in strategic locations, with initial sites at Brady Road Landfill and in the north area of the city (location to be determined), and that an access fee of \$5.00 be applied.
- 16. That non-profit organizations and product stewards be considered for partnership at CRRCs to divert material rather than disposing of it.
- 17. That discussions with the multifamily residential sector be ongoing for future program improvements including, but not limited to, improved recycling and possible future source separated organics.

Brady Road Landfill/Brady Road Resource Management Facility

18. That the focus of Brady Road Landfill area be changed from waste burial to resource recovery, and therefore be renamed as the Brady Road Resource Management Facility.

Implementation Requirements and Ongoing

- 19. That staffing for 2012 to carry out the foregoing programs per Table 6 Proposed Staff Plan be approved in advance of approval of the 2012 operating budget.
- 20. That the program costs be funded through a combination of property tax support and a user fee collected on the water bill, with property taxes supporting the diversion programs and the user fee funding the balance of garbage collection costs.
- 21. That Council approve a user fee charge of \$4.17 per single-family dwelling unit per month, as defined by the Solid Waste Bylaw of seven or less dwellings per property, billed quarterly (\$12.50/3 months) on the water bill, to be implemented no earlier than October 1, 2012.
- 22. That Council authorize a first charge on the 2012 Capital Budget in an amount of \$16.6 million in accordance with Subsection 288(2) of the City of Winnipeg Charter to allow timely contract award for the development and purchase of automated recycling and garbage carts for delivery in 2012 as recommended in #1 and #7 above and that the related financing requirements be referred to the 2012 Capital Budget Process, broken down as follows:
 - C. \$9.35 million for recycling carts in the Solid Waste Utility's 2012 *Provision for Implementation of the Waste Management Strategy* capital project and
 - D. \$7.25 million for a new 2012 capital project *Provision for Implementation of the Waste Management Strategy Automated Garbage Carts* in the General Revenue Fund.
- 23. That Council authorize a first charge on the 2012 Capital Budget in an amount of \$400,000 in accordance with Subsection 288(2) of the City of Winnipeg Charter to allow for timely contract award for the development and implementation of the billing system changes as recommended in #20 for the Solid Waste Utility's 2012 Provision for Implementation of the Waste Management Strategy capital project and that the related financing requirements be referred to the 2012 Capital Budget process.
- 24. That Council delegate authority to the CAO, in order to shorten the time-period for approval of contracts critical for 2012 implementation such as, garbage collection services estimated at \$7,300,000, recycling collection services estimated at \$4,700,000 and yard waste collection services estimated at \$2,500,000 per year to allow time for the successful bidder(s) to order equipment.
- 25. That a communication plan, as well as a promotion and education and enforcement plan, be developed to support these recommendations.

- 26. That the Solid Waste By-law be updated with recommendations from the master plan and be approved by City Council no later than September 2012.
- 27. That small commercial establishments eligible for garbage collection service under the Solid Waste By-law, be charged the same user fee as single-family dwelling units and therefore be eligible for the same waste diversion services.
- 28. That the Public Service publish an annual report on the status of the master plan.
- 29. That discussions with industrial, commercial and institutional sectors, and construction and demolition sectors be ongoing for future program improvements.
- 30. That the Public Service be authorized to do all things necessary to implement the foregoing.

REASON FOR THE REPORT

Solid Waste Services Division was instructed by Council on June 23, 2010 to undertake a Comprehensive Integrated Waste Management Plan.

OurWinnipeg identifies the need to carry out a comprehensive waste management strategy to integrate and optimize the service level and efficiency of all facets of the solid waste management system, while minimizing environmental impacts.

Under the Environment Act Licence # 2890, the City must submit to the Province of Manitoba, by December 31, 2011, a proposal for an environmental license for the Brady Road Landfill. Separate reports will be submitted to Council regarding the Brady landfill rezoning and Environment Act licencing application

IMPLICATIONS OF THE RECOMMENDATIONS

In 2009, Winnipeggers landfilled in excess of 340,000 tonnes of material per year and recycled and composted approximately 54,000 tonnes of material, for a diversion rate of about 15%. The recommendations in this plan will increase the diversion rate to 35% by 2016 and greater than 50% by 2020 and thereafter. The components in this plan must be considered as a system and not individual pieces in order to achieve the diversion rates noted above.

Benefits:

The plan has a number of economic, social and environmental benefits for the community and residents.

Economic benefits:

- Uniform service levels will give cost savings due to efficiencies in service delivery.
- Improvements to bulky waste fee structure and elimination of AutoBins is predicted to reduce the cost of collecting illegally abandoned waste.
- Less waste burial reduces long term perpetual care liabilities.
- New programs will provide economic opportunities for business and not-for-profit sector.

Social benefits:

- Improved programs give residents greater access to environmental programs (e.g., leaf and yard waste collection, community resource recovery centres, kitchen waste collection, improved recycling services).
- The community resource recovery centres will give residents greater access to diversion opportunities.
- The program design will help reduce illegal dumping and improve fairness by providing uniform services and fees throughout the city.
- Will provide more opportunities for green environmental business for resource recovery.
- The cart system will provide improved control for vermin, odours and wind-blown litter, and significantly reduce collection worker injuries.
- Removal of the AutoBin system is expected to reduce incidents of vandalism, fire and graffiti, and improve the appearance of neighbourhoods negatively impacted by these issues associated with AutoBins.

Environmental benefits:

- Significantly increased garbage diversion rates and reduced burial requirements.
- As a result of less burial requirements and closure of the residential tipping face at the Brady Road Landfill, there will be less odour, leachate production, improved safety and reduced operating costs.
- Will add to the lifespan of Brady Road Landfill, preserving capacity for the future.
- The plan estimates a significant overall reduction in greenhouse gas production as shown in table 5.

Process:

The vision and plan for the future of garbage and recycling services in Winnipeg was built through a three-phase, six-month public participation process.

Stakeholder Advisory Committee:

A Stakeholder Advisory Committee (SAC) met regularly to assist the City of Winnipeg by providing feedback and advice, and providing comments for the master plan. The SAC was made up of representatives from various community, industry, academic, consumer, provincial and environmental sectors. An external facilitator was used to conduct meetings.

Consultant:

Stantec Consulting Ltd. (Stantec) was retained to provide technical expertise on the master plan and environmental licensing for the City. Stantec, with expertise in environmental assessment, strategic analysis and planning in solid waste service provision, has developed municipal waste plans, solid waste system strategies, and environmental licensing for communities including County of Simcoe, City of Hamilton and the Region of York.

Other Communities:

As part of the research for this master plan, other similar sized cities in Canada and the US were consulted regarding waste management practices and integrated waste management plans.

Public Participation Process:

Phase 1 - Confirmed the guiding principles and determined the scope of the project. Guiding principles supported recommendations of equal service, improved programming and improved waste diversion. A waste expo was hosted at the Winnipeg Convention Centre.

Phase 2 - Options were provided to the public (via open houses, web and surveys) who gave feedback on which diversion and service types would be preferred. The Department conducted 11 open houses and four roundtable sessions throughout Winnipeg. Overall, Winnipeggers were supportive of the options that are being recommended.

Phase 3 - The public was informed through the website of the survey results and the consultant's executive summary and full report with recommendations, which have been submitted to Council. The executive summary is attached in Appendix B and is available at www.garbage.speakupwinnipeg.com.

In total, more than 2,500 people have participated in some form of the public participation process outlined above. There were over 10,000 unique visitors to SpeakUpWinnipeg.com and the online YouTube video channel garnered over 2,500 views.

Brady Road Landfill Environmental Licence – Incorporated in the above phases, the Brady Licensing and Garbage and Recycling Master Plan process were integrated to develop a system which emphasizes diversion and reduces reliance on waste burial.

Ongoing Processes

Discussions have started with representatives from the multi-family sector, industrial, commercial and institutional sectors, and construction and demolition sectors. This process is ongoing to further explore best practices to increase diversion in these sectors.

An initial scan of civic waste management practices was conducted. Further research on materials and diversion practices is needed in order to develop a targeted civic waste diversion strategy.

Garbage Collection Recommendations

The recommendations in this plan are intended to achieve a waste diversion target by 2020 of at least 50% from residential waste. To support stated diversion goals and programs, volume limits on garbage and increased diversion opportunities are necessary. Environmentally, this is the preferred solution, since limiting size of containers requires diversion, reduces burial of waste and supports the environmental licensing process as discussed later in this report. The City operates four different collection services for single-family residential, and a two-tiered bulky waste collection service. This is inequitable and more costly than providing uniform service. Based on the public participation process, administrative considerations and feedback from political sources, uniform garbage services are favoured. The garbage carts would help reduce litter, as carts are equipped with lids that prevent wind-blown litter and are resistant to vectors (disease carriers).

The integrated system of garbage carts, recycling carts, leaf and yard waste, and CRRCs should be implemented together, as they are interdependent programming elements for diversion. These programs should be implemented together starting in 2012. Implementation timing is critical, as service contracts are expiring and being extended at additional cost, and there is a risk of service disruptions, due to the reduced reliability of aging service vehicles in the extended contracts.

Uniform level of service with automated cart collection

It is recommended that:

- automated cart collection be implemented city-wide, replacing the current mix of collection (i.e., manual, AutoBin, wheelbarrow cart collection),
- each home be provided with one 240-litre cart (equal to three regular size garbage bags),
- residents could upgrade their service (e.g., larger size cart, extra cart) for an annual fee,

- residents could request a surplus waste collection on those occasions when they
 have more garbage than will fit in the cart, at a charge of \$5 per volume equivalent
 to a standard garbage cart (up to three regular size garbage bags),
- replacement carts would be available to residents at cost.

Providing a uniform level of service will promote efficiency and service equity. Carts with a 240-litre capacity (holds about three standard garbage bags) are recommended, as they promote waste diversion with a suitable volume limit. In a recent survey:

- 91% of respondents stated that they throw out three standard garbage bags or less
- over half of respondents support the use of carts.
- of the people who responded at open houses, 79% support the use of carts.

Carts are also favoured because they are thought to be the most acceptable container choice when converting four different types of service to a consistent volume-limited service. The northwest section of Winnipeg already has 43,000 automated 240-litre carts that were successfully introduced in 2010. Consideration was also given to the fact that manual garbage collection increases worker-related injuries.

Neighbourhoods with AutoBin service have the lowest recycling rates of all service types in the city and highest per household waste generation rates, and there are significant issues with illegal dumping or abandoned waste, graffiti, vandalism and fires. In addition, AutoBin service vehicle manufacturing is obsolete. Nearly two-thirds (64%) of respondents in the AutoBin area indicated support for removing AutoBins.

As with garbage containers today, property owners would be responsible for:

- · keeping the cart clean and in good repair
- storing the cart in a safe place
- removing the cart from the street or lane as soon as possible after collection
- replacing the cart if it is stolen or damaged.

The net cost of the change to automated garbage collection is estimated to save \$500,000 per year over the current system including amortization of the carts over the warranty period of ten years.

Bulky waste

It is recommended that:

- up to ten items would be collected per pickup with a \$5.00 per item charge
- the charge would apply to all customers requesting the service

Bulky waste is an additional service provided by the City to residential dwellings and is defined as household items such as mattresses, furniture and appliances that are heavier than 34 kg or longer than 1.5 metres in length. A uniform per-item charge of \$5.00 is expected to encourage diversion, create consistent collection services and discourage abandoned waste.

Surplus Waste

It is recommended that:

- Up to three standard sized garbage bags be collected for a \$5.00 charge
- Residents would contact 311 to request a surplus waste pickup

While 91% of residents indicate they throw out three bags of garbage or less per week, equal to a regular sized garbage cart, some residents have stated they occasionally need to dispose of additional waste as a result of holidays, events, etc. The surplus waste service allows for the disposal of up to three additional bags of waste for a \$5.00 fee, equal to a bulky waste fee. The service would be requested in the same way as bulky waste, that is, by contacting 311 to request the service and have the fee added to their water bill.

Abandoned waste

It is recommended that the City continue its current practice of collecting abandoned waste from residential areas. It is expected that the amount of abandoned waste will diminish with the removal of AutoBins, changes to the bulky waste fee structure and the provision of other diversion programs.

Diversion Recommendations

The recommendations in this plan are intended to achieve a waste diversion target by 2020 of at least 50% from residential waste. As with garbage collection, implementation timing is critical as service contracts are expiring and being extended at additional cost. Since a goal of this plan is to increase diversion, garbage volumes will be restricted; this will require additional diversion opportunities such as enhanced recycling and organics collection. The integrated system of garbage carts, recycling carts, leaf and yard waste, and Community Resource Recovery Centres (CRRCs) should be implemented together, as they are interdependent programming elements for diversion. For these reasons, programs should be implemented starting in 2012.

Since waste volume is being limited, additional diversion capacity will be necessary in three key areas: self-hauled waste recycling and organics collection. Experience with the northwest sector of Winnipeg, which has already been successfully converted to a cart-based collection system, supports these conclusions.

<u>Automated Recycling Cart Collection</u>

It is recommended that:

- automated cart collection be implemented city-wide, replacing manual blue box collection
- each home be provided with one 240-litre cart (equal to four standard size blue boxes)
- residents could choose larger size carts or extra carts at cost (there would be no additional charge to service the carts)
- replacement carts would be available to residents at cost

The 240-litre cart size is consistent with most municipalities in Canada that offer this service. In a recent survey, over 6 out of10 respondents (63%) approve of the use of automated recycling carts. The estimated cost for each container is \$50, and would be provided at no cost to the resident. Multi-Material Stewardship Manitoba (MMSM) is responsible to pay 80% of the net cost of an efficient municipal recycling program. Capital costs, such as recycling carts, are included in the funding agreement with municipalities.

As with blue boxes today, property owners would be responsible for:

- keeping the cart clean and in good repair
- storing the cart in a safe place
- removing the cart from the street or lane as soon as possible after collection
- replacing the cart if it is stolen or damaged

The current blue box program provides manual collection service to approximately 187,000 single-family dwellings. In the past six years, an increasing number of customers have been using more than one blue box, as well as boxes that are larger than the standard size blue box, demonstrating a need for increased recycling container capacity. Multi-family dwellings are already serviced by an automated container collection system.

Many cities in Canada have switched single-family dwelling collection to an automated cart collection, offering more container capacity and less work-related injuries. An additional benefit of the recycling carts would be to help keep streets clean, as carts are equipped with lids that prevent wind-blown litter and protect the materials from the elements, helping maintain higher product value.

With the implementation of automated recycling cart collection, it is anticipated that an additional 30,000 tonnes per year (8% of overall residential waste) would be diverted from the landfill by the end of 2017 and includes increased participation, as well as an increase in dwellings in Winnipeg.

Materials Processing Capacity

It is recommended that:

- additional processing capacity be secured by mid-2012
- long-term processing capacity through a new facility be secured before 2016

Existing processing capacity is strained and near-term processing capacity needs to be acquired through a procurement process. The existing processing contract expires in 2017, and, due to the long lead times required to construct a new materials recovery facility, longer term recycling processing capacity needs to be developed and secured well in advance. In the latter case, there are a variety of procurement strategies available. Multi-Material Stewardship Manitoba (MMSM) is responsible to pay 80% of the net cost of an efficient municipal recycling program. Program costs are included in the funding agreement between MMSM and municipalities.

Yard Waste Organics Diversion

It is recommended that:

- biweekly manual curbside collection of yard waste be implemented every two weeks from April to November
- residents be required to package their yard waste in approved compostable bags or hard walled containers (e.g., old garbage cans)
- the seasonal Leaf It drop off depots be discontinued
- the seasonal Chip In drop off depots remain

With the introduction of automated garbage cart collection, residents will be limited to the volume in their garbage cart each collection. A seasonal yard waste collection program would allow residents to dispose of yard waste. A recent survey indicates that over two-thirds (69%) of residents dispose of organic waste in regular garbage. More than 7 out of 10 respondents (73%) indicated support for biweekly collection of yard waste from April to November.

Manual collection of yard waste is most practical, since there is a wide fluctuation in yard waste generated at each household, and garbage cart volumes could be regularly exceeded at certain times of the year. The City would work with retailers to ensure sufficient quantities of compostable bags are available, as plastic bags would not be collected.

The material would be composted in a special area at the Brady Road Landfill, to be built at a cost of \$2 million. With the increase in organic material collected, the yard waste composting facility at Brady Road would require extensive upgrading to manage the larger volume of material anticipated. The finished compost material is a valuable landfill cover material and soil amendment for landscaping needs by City departments. Marketing of finished compost would be investigated once quality and quantity was proven.

Once the curbside yard waste collection is in place, there would no longer be a need for the seasonal drop-off depots (Leaf It With Us). Yard waste could also be dropped off at one of the Community Resource Recovery Centres.

With expanded leaf and yard waste collection, it is anticipated that an additional 21,000 tonnes per year (6% of residential waste) would be diverted from the landfill. Keeping yard waste out of the landfill has several benefits, including reduced greenhouse gas production, improved landfill stability, reduced leachate and odour, and reduced disposal requirements.

Community Resource Recovery Centres

It is recommended that:

- up to four centres would be established where residents could drop off material that could be processed and reused, resold or recycled (e.g., construction and demolition material, household items)
- there would be a \$5.00 access fee to support operating costs

Initially, in order to provide sufficient service, one site would be set up at Brady Road Landfill, with another site in the north part of the city. Eventually, two additional centres would be established in the east and west areas.

Based on consultations, a strong majority (91%) of Winnipeg residents support establishing Community Resource Recovery Centres (CRRCs). The implementation of CRRCs would further increase waste diversion, by focusing on the recovery of materials dropped off by residents. Residents would be allowed to drop off items including, but not limited to, reusable items and household items, as well as construction and demolition materials, and associated residual waste. These materials would be separated and further processed for reuse, resale or recycling.

It is expected that industry stewards (e.g., household hazardous waste, electronic waste) and non-profit organizations could participate, by potentially hosting on-site depots for various materials.

Each CRRC could divert up to 10,000 tonnes of material per year per site (3% of residential waste stream).

Source Separated Organics (Kitchen Waste) – Pilot Program

It is recommended that:

- automated kitchen waste cart collection be implemented in a trial area
- each home in the trial area be provided with one green cart to hold kitchen organic waste (e.g., fruit and vegetable scraps, coffee grounds)

Based on consultations, nearly two-thirds (63%) of Winnipeg residents indicate support for a curbside kitchen waste organics program. This reflects the same findings of the Our Winnipeg consultation process. A pilot program would explore public acceptability, cost, communications and collection related issues which would facilitate the development of a city-wide program. In the trial area, yard waste would continue to be collected in compostable bags. This material would be processed at the enhanced Yard Waste Composting Facility at Brady Road Landfill.

Based on the results of the pilot program recommendations will be brought forward for a full scale program. Estimated construction costs of an organics processing facility ranges from \$45 million to \$65 million depending on the technology. A variety of procurement strategies will be explored. Cost of organics collection carts for the full scale program is estimated to be \$11.4 million.

This is the single-most long term measure to achieve the greater than 50% diversion target of the plan. Because of the significant volume and the nature of this material, proper processing including odour mitigation is a key objective and translates into significant cost.

Brady Road Landfill

It is recommended that:

 the Brady Road Landfill area be renamed the Brady Road Resource Management Facility

Upon approval of this report, steps will be taken to:

- rezone the site to accommodate diverse uses
- prepare an Environment Act proposal for licensing of the Brady Road Landfill site to reflect the uses outlined in the master plan

The lands set aside for the Brady Road Landfill offer opportunities for hosting different components of the proposed diversion program, which will significantly reduce the amount of waste requiring burial, with corresponding reductions in landfill gas and leachate production. For example, as indicated earlier in this report, residential quantities requiring burial will be reduced by approximately 35% in the near term and over 50% in the longer term. This emphasis on waste diversion supports the overall licensing process for the Brady Road Landfill, by way of predicted reduced environmental impacts from reduced rates of waste burial.

Shifting site usage from burial to diversion can be accomplished through near and longer term initiatives, such as:

- Community Resource Recovery Centre (significant advantages to allowing only one tipping face at the burial area)
- yard waste composting
- kitchen waste composting
- materials recovery facility
- industrial, commercial and institutional, and construction and demolition materials depot
- "Green Business Park" for commercial/industrial resource recovery, product development and sales
- landfill gas collection, processing and utilization
- diversion research and business development centre
- biofuels facility
- biosolids composting facility (being examined separately from this Master Plan work)

Other non-diversion, non-burial related activities could include:

- public park and sports field
- community gardens
- leachate pre-treatment/treatment facility, including engineered wetlands

Implementation Requirements

Timing

Implementation timing is critical and service contracts are coming due or have been extended at additional cost. The blue box collection, manual east area and AutoBin collection contracts will require extension until no later than the end of 2012, when the new system is expected to be fully implemented.

Funding

The current system is funded through a combination of tipping fees, tax support, extended producer responsibility funding (MMSM), material sales, user fees and grants. To fund changes in the program, additional revenue of \$8 million to \$10 million a year is required. It is recommended that the source of this additional revenue be funded through a combination of property tax support and a user fee collected on the water bill, with property taxes supporting the diversion programs and the user fee funding the balance of garbage collection costs. The user fee charge would be \$4.17 per single-family dwelling unit per month, billed quarterly (\$12.50/3 months) on the water bill. A single-family dwelling unit is defined by the Solid Waste Bylaw of seven or less dwellings per address. A question in a recent Omnibus survey indicates that 62% of respondents are supportive of paying such a fee (see table on the following page).

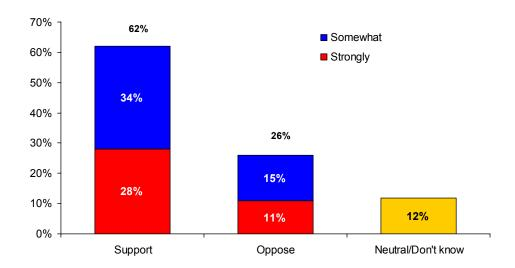
Diversion programs would be supported by property taxes. Other forms of user fees and tax support were examined but discounted as sources for the additional revenue. This form of user fee is used in other cities, as it is a fair way of charging for the services provided. With the significant diversion opportunities included in this plan, additional funding support through the Provincial Waste Reduction and Recycling Support (WRARS) fund will be discussed with the Province.

Implementation of this plan will bring Winnipeg on par with many other major cities in North America. The many social and environmental benefits are listed on page 5 under the "Benefits" section earlier in this report.

In June 2011, residents were polled to determine level of support for a user fee for the additional services being proposed. The question and results are below.

June 2011 Omnibus Results question:

_"The City of Winnipeg is looking at making changes to how residential garbage is managed. The changes would expand services to recycle and recover materials from the waste stream and to collect and compost leaf and yard waste. They also involve providing equitable collection services across the City and improvements at the Brady Road landfill. These changes could result in an annual fee of \$40-50 per household per year (less than \$1 per week). How supportive would you be of such a fee, if it means it would help implement programs like improved recycling and curb side leaf & yard waste collection?" (n=504)



Staffing

Additional temporary and permanent staff will be required to implement the recommendations in the master plan, to support improved programming. See Table 6 for Proposed Staff Plan. Longer term staff requirements to support future programs, such as additional CRRCs and source separated organics, will be determined based on implementation requirements. Consulting services will be required to support program implementation, including the Brady Road Landfill master plan. The Community By-law Enforcement Services Division of the Community Services Department will be adding temporary positions to provide enforcement of the Liveability and Solid Waste by-laws during the implementation of collection changes. It is expected that these positions will be required for 2012 and 2013. The funding for these positions is included in this Plan.

Reporting

Routine monitoring and reporting of plan implementation should be carried out, including an annual status review. One indicator to include in reporting is a per-capita waste generation rate. It is recommended that the Public Service publish an annual report on the status of the master plan

<u>Promotion</u>, education and enforcement

It is recommended that a communication plan, as well as an education and enforcement plan, be developed to support these recommendations. Adequate promotion, education and enforcement are required to increase new program awareness and proper participation, especially in the area of waste diversion. Best practices show that successful diversion programs rely on sufficiently funded education and enforcement campaigns. An enforcement function will also be required to help encourage compliance and discourage abandoned waste.

Program Summary

The following tables and chart summarize the implications of the recommendations in this report:

Table 1 - Summary of Proposed Capital Investment 2012 - 2019

Capital Projects		Nea	r Term Forecas	Lor	Long Term Forecast					
Capital Projects	2012	2013	2014	2015	2016	2017	2018	2019		
Organics (Yard Waste) Composting Facility										
	2,000,000	-	-	-		-	-	-		
Provision of Automated Recycling Collection										
Carts	9,350,000	-	-	-	-	-	-	-		
Provision of Automated Refuse Collection										
Carts	7,250,000	_	-	-	-	-	-	-		
Consulting Support for System Transition										
	400,000	200,000	200,000	-						
Community Resource Recovery Facilities										
(South and North)	-	2,700,000	3,400,000	-	-	-	-	-		
Material Recycling Facility										
	-	-	20,000,000	-		-	-	-		
Source Separated Organics										
	-	-	400,000	-		* \$65,000,000	-	-		
Provision of Automated Organics Collection										
Carts						11,400,000				
Community Resource Recovery Facilities										
(West and East)	-	-	-	-			\$3,400,000	\$ 3,400,000		
Total Capital Praisets	¢ 40 000 000	¢ 2 000 000	¢ 24 000 000	¢	¢	¢ 44 400 000	¢ 2 400 000	¢ 2.400.000		
Total Capital Projects	\$19,000,000	\$ 2,900,000	\$ 24,000,000	Ф -	\$ -	\$11,400,000	\$ 3,400,000	\$ 3,400,000		
Total Strategy \$ 64,100,000		To	tal Near Term	\$45,900,000		Tota	al Long Term	\$ 18,200,000		

Note: All above noted items are included in the 2012 Capital Estimates submission for the Water and Waste Department as debt financed projects.

^{*} Estimated construction costs of an organics processing facility ranges from \$45 million to \$65 million depending on the technology. A variety of procurement strategies will be explored.

Table 2 – Financial Impact on the Solid Waste Utility and Garbage Collection Operating Budgets for 2012 – 2016 (incremental to the 2012 and 2013 Adopted in Principle Operating Budgets)

Operating Budget	Near Term Forecast							
Revenue		2012	2013	2014	2015	2016		
Revenue								
Sale of Recyclables ³	\$	(780,250) \$	(3,185,000) \$	(3,313,000) \$	(3,377,000) \$	(3,377,000)		
CRRC User Fee ⁴		-	(655,000)	(857,500)	(1,310,000)	(1,310,000)		
Bulky Waste Fee ¹		(302,000)	(724,000)	(724,000)	(724,000)	(724,000)		
Garbage Collection User Fee ²		(2,355,250)	(9,421,000)	(9,421,000)	(9,421,000)	(9,421,000)		
Total Projected Revenue	\$	(3,437,500) \$	(13,985,000) \$	(14,315,500) \$	(14,832,000) \$	(14,832,000)		
Expense								
Recycling ³		985,650	3,879,600	3,879,600	3,879,600	3,879,600		
CRRC Operating Costs ⁴		-	738,500	2,356,500	3,236,000	3,236,000		
Garbage Collection ⁵		68,000	136,000	136,000	136,000	136,000		
Implementation and Transition ⁶		300,000	300,000					
Promotion and Education ⁷		713,000	633,000	723,000	643,000	733,000		
Organics Diversion ⁸		870,850	4,478,000	4,478,000	4,478,000	4,478,000		
Administration ⁹		500,000	500,000	500,000	500,000	500,000		
Amortization of Capital		-	3,319,900	2,242,400	1,959,400	1,869,400		
Total Projected Expense	\$	3,437,500 \$	13,985,000 \$	14,315,500 \$	14,832,000 \$	14,832,000		
Net Cost/(Benefit)	\$	- \$	- \$	- \$	- \$	-		

Key Assumptions

- 1 \$50.00 fee per year, per single family dwelling unit, for 188,420 units. As described in recommendation #21
- 2 \$5.00 per item fee as described in recommendation #3 and #4
- 3 Increase in recycling tonnage of approximately 50%. Costs net of stewardship grant and sale of recyclables
- 4 Large scale community depots as described in recommendation # 15; costs net of \$5.00 fee
- 5 Increase in costs for cart purchases, offset by lower collection costs
- $\,\,$ Temporary resources required for cart and yard waste implementation in 2012 and 2013 $\,$
- 7 Includes increased program promotion and education on new and existing programs
- 8 Leaf and yard waste collection and processing as described in recommendation #11
- 9 Includes billing support and new program management support

Table 3 – Proposed Implementation Schedule - Near Term Residential Component of Plan



◆ Planning & Development Phase

Operational Phase

Table 4 – Proposed Implementation Schedule - Longer Term Residential Component of Plan



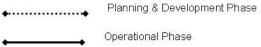


Table 5 – Estimated Avoided GHG Emissions Associated with Incremental Increased Waste Diversion

Waste Sector	Avoided Annual Emissions (Tonnes) Co2e	Avoided Annual Emissions (Tonnes) Co2e	Total
	Near Term (2016)	Longer Term (2031)	
Residential	-250,000	-182,000	-432,000
ICI and C&D	-50,000	-87,000	-137,000
TOTAL	-300,000	-269,000	-569,000

Table 6 - Proposed Staff Plan

2012:

- 2 Public Education and Marketing
- 1 By-law Constable dedicated to Solid Waste Services Division
- 2 Project Coordinators
- 1 Compliance and Reporting Officer part of Brady Licencing
- 1 Technologist III Environmental (to support programs at Brady Landfill)
- 1 Technologist III Collection
- 8 Technical Assistants (summer students) for implementation of carts

2013

- 1 Technologist III Compost
- 3 Operator III for CRRC at Brady Landfill

2014 and beyond (for Stand Alone CRRC – per facility)

- 3 Foreman/supervisor positions
- 2 Operator III
- 6 customer service agents

Above assumes facility is open 7 days per week, min 10 hours per day

HISTORY

On March 9, 2010 the Standing Policy Committee on Infrastructure Renewal and Public Works referred the February 24, 2010 Council Motion, pertaining to developing a city-wide waste reduction plan in consultation with the public, to the Winnipeg Public Service for report back.

On May 23, 2001, Council adopted a modified Waste Minimization Strategy that has resulted in a comprehensive multi-family residential recycling program, expanded plastics recycling, a rate for small commercial bin service, recycling from community centers and sidewalk recycling.

On June 19, 1996, Council adopted the Waste Minimization Strategy for the City of Winnipeg. The approved strategy (unfunded) involved expanding recycling to multifamily residences, composting, fall leaf pickup, significant education and support of waste minimization, the phasing in of a ban of recyclables, leaf and yard waste from garbage once diversions are in place, lift limits and/or a bag/charge system, as well as consideration of bi-weekly garbage collection. Pursuant thereto, the Administration was requested to bring forward a specific action plan from the strategy document, including financial implications and an implementation strategy. Subsequently, the City's ability to fund the Waste minimization Strategy was affected by a significant loss of annual revenue resulting from the opening of the BFI/R.M. of Rosser landfill.

FINANCIAL IMPACT

Financial Impact Statement Date: August 3, 2011

Project Name: First Year of Program 2012

Comprehensive Integrated Waste Management Strategy

Capital	<u>2012</u>	<u>2013</u>	<u>2014</u>	<u>2015</u>	<u>2016</u>	<u>Total</u>
Capital Expenditures Required Less: Existing Budgeted Costs - 2012	19,000,000	2,900,000	14,000,000	10,000,000		\$ 45,900,000
Forecast Adopted in Principle	19,000,000	2,900,000	3,600,000	-		\$ 25,500,000
Additional Capital Budget Required	\$ -	\$ -	\$ 10,400,000	\$ 10,000,000	\$ -	\$ 20,400,000
Funding Sources:					_	

10,400,000

10,000,000

Debt - Internal

Debt - External

Grants (Enter Description Here) Reserves, Equity, Surplus

Other - Enter Description Here

\$ 10,400,000 \$ 10,000,000 Total Funding

Total Additional Capital Budget

Required

\$ 20,400,000

Total Additional Debt Required \$ 20,400,000

Current	Expenditure	es/Revenues
---------	-------------	-------------

Direct Costs	\$ 2,657,250	\$ 10,145,000	\$ 10,145,000	\$ 10,145,000	\$ 10,145,000
Less: Incremental Revenue/Recovery	2,657,250	10,145,000	10,145,000	10,145,000	10,145,000
Net Cost/(Benefit)	\$ -	\$ -	\$ -	\$ -	
Less: Existing Budget Amounts					
Net Budget Adjustment Required	\$ -	\$ -	\$ -	\$ -	

Additional Comments: Existing Budgeted Capital Costs are on a cash flow basis and based on 2012 adopted in principle numbers in the 2011 Capital Budget. Budget authorization details are contained in Table 1. A first call on the 2012 proposed budget is required in the amount of \$17 million.

Details of the incremental operating costs and revenue/recovery are contained in Table 2. The increased revenues offset the increased expenditures so the impact on the 2012 operating budget adopted in principle are negligible.

The revenue generated from the proposed fees for garbage collection will fund the enhanced waste management program. The 2012 adopted in principle mill rate support for garbage collection will be maintained.

Future budgets for the Solid Waste Utility and Garbage Collection will be adjusted based upon Council's decision with no change to the 2012 adopted in principle mill-rate support for Garbage Collection.

"Original signed by L. Szkwarek, C.G.A."

Lucy Szkwarek, C.G.A.

Acting Manager of Finance and Administration

CONSULTATION

In preparing this report there was consultation with:

1.1.1 Internal

Assessment and Taxation

Community Service - Community By-Law

Community Service - Community Resource Coordinators

Winnipeg Fire and Paramedic Service

Winnipeg Police Service

Planning, Property & Development - Planning and Land Use

Planning, Property & Development – Environmental Coordinator

Planning, Property & Development - Parks Planning

Planning, Property & Development - Universal Design Coordinator

Corporate Finance

Corporate Support Services – Legal Services

Corporate Support Services – 311

Public Works- Parks and Open Spaces

Public Works- Streets Maintenance

1.1.2 Stakeholder Advisory Committee

Government of Manitoba: Climate and Green Initiatives

Government of Manitoba: Waste Reduction/ Pollution Prevention

Consumers Association of Canada- Manitoba

Green Action Centre

Waste Management Canada Inc.

Multi-Material Stewardship Manitoba

University of Manitoba

EcoPIA – Ecological People in Action, University of Winnipeg

Mayor's Environmental Advisory Committee

Professional Property Managers Association

St Johns Residents' Association/Citizen Representative

Citizen Representative

1.1.3 External

Manitoba Conservation

Multi-Material Stewardship Manitoba

Professional Property Management Association

Canadian Green Building Council-Manitoba Chapter

Green Action Centre

Unitarian Church – Green Action Committee
Manitoba League of Persons with Disabilities
University of Manitoba Centre on Aging
Centre for Disability Studies Manitoba
Spence Neighbourhood Association
Dufferin Residents Association
Faraday Residents Association
Mynarski Residents Association
Canadian Beverage Container Recycling Association
Red River College
Ma Mawi Wi Chi Itata Centre

1.1.4 Industry

BFI Canada Inc.

Emterra Group

IPL Ltd.

Norseman Plastics Ltd.

CH2MHill

Edmonton Waste Management Centre of Excellence

Johnson Waste Management Ltd.

Waste Management Canada, Inc.

Cascade Inc.
Wood Anchor

SUBMITTED BY

Department: Water and Waste Division: Solid Waste Services

Prepared by: D. Drohomerski, T. Kuluk, T. Sims

Date: September 23, 2011

File No. G101

Appendix A
Comprehensive Integrated Waste Management Plan Summary Table

Garbage Collection Service Recommendations

Benefits to Residents, the Publication Public

Service - Single Family Homes	Benefits to Residents, the	Public Feedback				
	Community and the					
	Environment					
 Garbage Collection Current Status A mix of manual, AutoBin, wheelbarrow cart collection, and automated garbage cart collection in the northwest area 	 Uniform level of service across the city Cost savings in the long term because automated collection is more efficient than manual collection Safer work environment for garbage collectors 	 91% of survey respondents indicate they throw out 3 standard size garbage bags or less each collection 52% of survey 				
Recommendation	 Standard size container for collection 	respondents support the				
 Implement automated cart collection in remaining areas of the city, replacing manual, AutoBin, and wheelbarrow cart collection Deliver one 240-litre cart to each home (equal to 3 regular size garbage containers) Offer larger size carts or extra carts to residents for an annual fee Offer collection service at a cost when residents have more garbage than will fit in the cart Offer replacement carts at cost 	 Collection Carts are extremely durable Limited cart size encourages residents to recycle and compost Fewer litter, odour and pest problems because the carts have lids Uniform community look on collection day Discourages unlimited garbage Reduces arson, illegal dumping and graffiti which are prone to areas with shared AutoBin service 	support the automated garbage cart collection system 64% of survey respondents support removing AutoBins				
Bulky Waste Collection	 Uniform level of service 					
Current Status	across the city Discourages abandoned					
 Upon request, collect up to 6 items (e.g., appliances, mattresses, furniture) for a \$20 collection charge No charge zone in the inner city 	 waste Increases diversion (reuse and recycling) Offers more convenient and reasonable collection of single items that won't fit in 					
Recommendation	a garbage cart (e.g., mattress, couch)					
 Upon request, collect up to 10 items with a \$5.00 per item charge for all customers Eliminate the inner city "no charge" zone 	,					

package their yard waste in

garbage cans)
The material would be

the Brady Road Landfill

approved compostable bags or hard walled containers (e.g., old

composted in a special area at

Service – Single Family Homes	Benefits to Residents, the Community and the Environment	Public Feedback
Recycling Collection Current Status Manual curbside collection of blue boxes Recommendation Implement automated cart collection, replacing blue box collection Deliver one 240-litre cart to each home (equal to 4 standard size blue boxes) Offer larger size carts or extra carts to residents at cost	 A safer and more efficient system for collectors Reduces litter and keeps the material dry which improves its value when sold Economical in the long term since higher revenue from more recyclable material will cover the cost of buying the carts Has the potential to recycle up to 30,000 additional tones per year Reduces greenhouse gas emissions and saves landfill 	 63% of survey respondents support automated recycling cart collection
Offer replacement carts at cost	capacity Carts are extremely durable	
Leaf and Yard Waste Collection Program Current Status 2 curbside collection dates in May and 2 in October only for residents in the northwest area serviced by automated garbage cart collection 10 seasonal depots throughout the city	 Has the potential to keep an additional 21,000 tonnes of residential waste out of the landfill each year Once the quality and quantity has been proven, the finished compost could be marketed Reduces greenhouse gas emissions and saves landfill capacity 	 73% of survey respondents support biweekly collection of yard waste
Recommendation		
 Biweekly manual curbside collection every 2 weeks from April to November Residents would be required to 		

Service – Single Family Homes	Benefits to Residents, the Community and the Environment	Public Feedback
Biweekly Kitchen Organic Waste Collection Trial One green cart holding kitchen organic waste (e.g., fruit and vegetable scraps, coffee grounds) would be delivered to each home in the trial area	 A city-wide program has the potential to keep an additional 41,000 tonnes of residential waste out of the landfill each year Reduces leachate Improves landfill stability Reduces greenhouse gas emissions and saves landfill capacity Once the quality and quantity has been proven, the finished compost could be marketed 	63% of survey respondents support collection of kitchen waste organics
Community Resource Recovery Centres Establish up to 4 centres where residents could drop off material that could be processed and reused, resold or recycled (e.g., construction and demolition material, household items) There would be a \$5.00 fee per site visit to support operating cost Initially, one site would be set up at Brady Road Landfill along with another site in the north part of the city Eventually a centre would be set up in the east area and the west area	 Each centre has the potential to keep 5,000 - 10,000 tonnes of material out of the landfill each year The Centre at Brady Road Landfill will allow the residential tipping face to close, with a resulting reduction in operating costs, leachate, litter and odour Residents in the north area of the city would have a convenient location to drop off their reusable items 	91% of survey respondents support establishing Community Resource Recovery Centres

Appendix B Comprehensive Integrated Waste Management Plan Executive Summary- Stantec May 2011



APPENDIX D

EXECUTIVE SUMMARY CITY OF WINNIPEG LANDFILL SITE-SELECTION REPORT

LANDFILL SITING STUDY

Executive Summary

A. Penman, P. Eng.
Director



LANDFILL SITING STUDY - EXECUTIVE SUMMARY

BACKGROUND

In 1977 James F. MacLaren Ltd. completed a comprehensive Solid Waste Management Study for the City of Winnipeg. The findings of this study resulted in a 3 site landfill system and closure of the incinerator.

An energy-from-waste study, as recommended in the James F. MacLaren Study, was initiated 2 years ago and is now complete. A presentation of the study findings to Works and Operations Committee took place on March 5, 1985. The consultant's findings are that an energy-from-waste plant is economically viable for Winnipeg. If this project is approved, a detailed 2 year study will be conducted with a three year construction period to follow. The plant could be operational around 1990. Because of the lead time required to implement either a plant or a new landfill, the energy-from-waste and landfill siting studies proceeded concurrently.

This report deals with the findings of the Landfill Siting Study.

In 1982 a task force was assembled to carry out a preliminary engineering study into future landfill siting. The task force consisted of staff with operating expertise from the Operations Department, input from the Civic Properties Department on building requirements and environmental expertise from the Waterworks, Waste and Disposal Department. The Steering Committee for this study consisted of Mr. S. Dolhun, P. Eng. of the Operations Department, Mr. E.H. Klassen, P. Eng. of the Waterworks, Waste and Disposal Department and Mr. R. Houghton, P. Eng. of the Civic Properties Department. The Task Force consisted of Messrs. T. Zielonko, P. Eng. and H. Sandulak of District 4 Operations, Mr. R. Christiuk, P. Eng. of the Civic Properties Department and Messrs. D. Moerman and T.J. Kuluk P. Eng. of the Waterworks, Waste and Disposal Department. In addition, a number of other City Departments were contacted for specific information, including the Environmental Planning, Land Surveys and Real Estate, Streets and Transportation and Parks and Recreation Departments. This study was patterned after the 1977 James F. MacLaren Ltd. report and utilized MacLaren Engineers Inc. for the financial analysis by computer. During the course of finalizing the recommendations, presentations were made to the Operations Department and valuable feedback was received for consideration.

The study included an examination of the effects of resource recovery on land-fill requirements and considerations for implementing the recommendations, including the matter of public participation.

INDEX

This summary report is organized under the following headings:

- Recommendation
- Implementation Considerations
- Implications of an Energy-From-Waste Plant
- Introduction
- Past and Current Disposal Practice
- Landfill Siting Study
- Waste Reduction Alternatives
- Implementation Considerations

Figures referred to are appended to this report.

RECOMMENDATION

Based on the Landfill Siting Study, IT IS RECOMMENDED THAT THE EXISTING DISTRICT 6 SITE BE EXPANDED TO A 40 YEAR SITE, WITH TRANSFER FACILITIES.

V

IMPLEMENTATION CONSIDERATIONS

The existing District 2 and District 4 landfills will be completed by 1989. In order to ensure sufficient disposal facilities for 1989, the following steps must be implemented:

- 1.) Develop details for planned closure of the District 2 and District 4 landfills.
- 2.) Initiate land acquisition.
- 3.) Detailed engineering for development and transfer facilities.
- Establish a Citizen's Advisory Committee to work with the Administration in developing landfilling and end use concepts.

IMPLICATIONS OF AN ENERGY-FROM-WASTE PLANT

The recommendation is still valid with an energy-from-waste plant, except that the land requirement would be reduced by approximately 65 percent.

INTRODUCTION

Current residential, commercial and industrial waste generated annually in Winnipeg amounts to 450,000 tonnes (500,000 tons) and in the next 20 years this quantity is expected to increase by 35%. The waste is disposed of at the three active landfill sites in Winnipeg located in the northwest, northeast and southwest sectors of the city. Over the next 20 years, the land disposal requirement is 162 hectares (400 acres).

By 1989, two of these sites, which receive the majority of the waste will be completed. Since it could take up to 5 years to implement a new site, it is urgent that the necessary preplanning be done now. If preplanning of new facilities involves the public, any significant concerns can be taken into consideration, thereby eliminating conflicts in the latter implementation stages.

The purpose of this study was to address the foregoing issues in developing recommendations for a long term landfill and a process whereby the relevant community can participate in the implementation process.

 $\hat{g}_{(k)}^{k_0}$

PAST AND CURRENT DISPOSAL PRACTICE

Prior to planning future facilities it is useful to review past and current disposal practice in Winnipeg.

Past Practice

As the result of separate disposal operations in the municipalities that now constitute Winnipeg, there are 35 closed landfills and dumps of various types in the Winnipeg area.

In 1974 methane problems were discovered in 7 industrial buildings located on the former St. Boniface Landfill site, which ultimately resulted in closure of these buildings. Another concern with landfills is the potential for pollutants affecting ground water or surface water. A program for monitoring former and active landfills was instituted in 1979 and based on the findings thus far it appears that such vigilance will be required in the long term. Therefore, from the standpoint of the long term care requirements, it is advantageous to minimize the number of new facilities.

In addition to landfilling, incineration was used to reduce waste quantities, with the ash disposed of at dump sites. The largest incinerator, which was built in the 1940's off Henry Avenue, was closed in 1978 due to the cost of upgrading to modern standards. The large ash dump off McPhillips Street in West St. Paul, which received the ash from the Henry Avenue incinerator, is in the process of being landscaped. Ash disposal sites can be used upon completion, as is the case with the former ash dump located off Empress Street which was developed into Westview Park.

<u>Current Practice</u>

Current waste disposal is by sanitary landfilling at the three active sites located in Operations Districts 2, 4, and 6. Please refer to Figure 1.) of this report for the exact location of these sites.

Sanitary landfilling is defined as "a method of disposing of refuse in land without creating nuisances or hazards to public health or safety, by utilizing the principles of engineering to confine the refuse to the smallest practical area, and to cover it with a layer of earth at the conclusion of each day's operation or at such more frequent intervals as may be necessary." The key elements to achieving these objectives are, compaction of the waste, daily cover, monitoring for gases and liquid pollutants, and a final cover and appropriate end use.

The largest active landfill is Kilcona Park (see Figure 2). This is a preplanned, environmentally sound, sanitary landfill, which is being developed concurrent with a regional park. Proper planning and design allows for non-conflicting activities to take place concurrently. At the Kilcona Park site effective separation and screening allows for a variety of recreational activities to take place at the same time as landfilling.

Currently, the District 2 site receives approximately 30% of the total waste generated, the District 4 site receives 50 percent and the District 6 site the remaining 20 percent. By 1989, the District 2 and District 4 sites will be completed, therefore, by 1989 a location must be found for 80 percent of the City's waste. Since it can take up to 5 years to implement a new site, a preliminary engineering study has been carried out to initiate this process.

LANDFILL SITING STUDY

The study methodology is illustrated on Figure 3, and described as follows:

- A.) Establish the existing and projected distribution of quantities for the City.
- B.) Establish the location of alternative disposal and transfer* sites in consideration of constraints and environmental and social factors.
- C.) Establish capital and operating costs for disposal sites and transfer facilities.
- D.) Establish costs of hauling waste to alternative sites.
- E.) The operating and capital cost information from activities A.) through D.) is processed in a financial analysis by computer to yield a present worth cost for the various alternatives. This output on the economics of various alternatives is used in the evaluation.
- F.) The evaluation of site alternatives is based on economic factors from Activity E.) and environmental and social factors from Activity B.). Preferred sites are selected in this activity.
- * A transfer site is the location of a facility to transfer the loads from standard collection vehicles into larger vehicles to minimize the number of vehicles hauling to a disposal site.

Quantities

Figure 4) shows the projected residential, commercial and industrial waste generation over the 20 year study period commencing in 1981. This chart does not include construction and demolition or clean fill wastes, which amount to approximately 200,000 tonnes (220,400 tons) per year. As can be seen in Figure 4), current yearly quantities are approximately 450,000 tonnes (495,900 tons) and this is expected to increase to 570,000 tonnes (628,000 tons) by year 2001. For purposes of establishing costs of hauling to the various disposal alternatives, these quantities were distributed for the City as to locations of origin.

Site Selection

For site selection, the study area included the City of Winnipeg and the Additional zone. The first step in this process was to eliminate areas with constraints prohibitive to locating new landfills. These constraints included the following:

- waterways and flood plains eg. Red River
- ground water recharge areas eg. Birds Hill area
- developed or committed development areas
- transportation corridors
- historical sites
- archeological sites
- airport control zones (within 5 mile radius of the Winnipeg International and St. Andrews Airports.)

When a composite is produced of all the constraints superimposed on the study area (see Figure 5) it can be seen that there is not much land available for landfilling within the City boundary.

Based on the available soils and groundwater information, accessibility, expansion potential and preliminary economic analyses, alternative sites in each sector were screened to identify sites with the best potential for more detailed analysis.

Northwest Sector Sites (Refer to Figure 6)

Because of limited areas of sufficient clay depth, only one potential site was identified in the northwest sector.

The advantage of this site is that it would complement the existing District 6 site for a 2 site system. The main disadvantage of this site is, that there is a potential for shallow soil anomalies and high groundwater conditions in this area, which could create operational and environmental problems. Also, the site is outside of the City proper, in the Additional Zone.

East Sector Sites (Refer to Figure 7)

Of the sites in the East Sector, L12 was the preferred location. Sites further to the south, west and east were excluded based on site specific limitations such as expansion potential, proximity to development and accessibility, or they were too close to the existing District 6 site to the west to justify a second site.

The advantage of this site is that it would complement the existing District 6 site for a 2 site system. The main disadvantage of this site is its proximity to the Deacon reservoir. Problems have been documented with gulls from landfills frequenting nearby reservoirs and affecting water quality. Also, this site is outside of the City proper, in the Additional Zone.

200

Southwest Sector Sites (Refer to Figure 8)

Of the sites in the Southwest sector, the existing District 6 site was the preferred location. Sites further to the north and west were excluded based on site specific factors whereby they offered no advantage over the existing District 6 site.

The advantages of the District 6 site are the good soil and ground water conditions and being located within the City boundary. Also, a preliminary use for this site has been established.

Financial Analysis

A financial analysis by computer was carried out for haul costs and landfill operating costs over the study period, utilizing combinations of the preferred sites in each sector. The alternatives analysed included the following:

- 3 site system
- 2 site system
- 1 site system
- 1 site system with transfer facilities

The differences in the 20 year present value costs for these alternatives were marginal therefore the selection of the preferred alternative was based on the comparative advantages/disadvantages of the options.

Evaluation of Site Alternatives

The evaluation considered the current trends which could affect future landfills. Trends such as:

- landfill standards becoming more stringent. This includes increased requirements for control and monitoring of gas and leachate.
- possibilities of waste reduction through incineration and/or materials recovery, and
- changes in waste composition and quantities due to new products and containers.

A one site system using the District 6 site with transfer facilities was selected as the preferred solution based on the following considerations:

- good soils and groundwater conditions
- ample room for expansion
- this is an existing use in the area
- within the City boundary
- preliminary end use established

In order to ensure that sufficient long term capacity is provided, a 40 year capacity or approximately 400 hectares (1000 acres) of land should be assembled.

Therefore, IT IS RECOMMENDED THAT THE EXISTING DISTRICT 6 SITE BE EXPANDED TO A 40 YEAR SITE, WITH TRANSFER FACILITIES.

One of the considerations was whether there is a need for long term land-filling with the possibilities of incineration and/or recycling. The following section examines the impact of waste reduction alternatives.

WASTE REDUCTION ALTERNATIVES

The current composition of our waste is as shown in Figure 9.

Extraction and Recycling

One source of waste reduction would be material extraction and recycling. This can be done either through home separation or at a plant.

In <u>home separation</u>, residents separate glass, metal and newspapers for curbside pickup. This requires a strong commitment from the residents and a market for the materials.

Separation can also be done mechanically in a <u>plant</u>, although the cost is very high and a secure market would be required for the materials.

Even under ideal circumstances it is unlikely that a 20% reduction can be achieved in the foreseeable future through recycling, therefore, landfilling would still be the main disposal method.

<u>Incineration</u>

Based on the recent Energy-From-Waste Study, for a plant startup in 1990, landfilling would still be required for 34% of the total quantity. The ash product and the material surplus to the plant's needs must still be landfilled.

Therefore, even with recycling and/or incineration, in the foreseeable future, landfills will still be required.

IMPLEMENTATION CONSIDERATIONS

Further to the recommendation made earlier, the following are some considerations relative to implementating the District 6 Landfill as a long term solution.

Transfer Facilities

For a one site operation, the level of service, that is, distance of travel for disposal, can be maintained by providing transfer depots and or transfer stations.

A <u>transfer depot</u> refers to a drop off facility for small residential disposal, typically by homeowners. Periodically the refuse would be transferred to the landfill. The depot(s) would be located so as to provide disposal locations in the same general area as the current landfills.

A <u>transfer station</u> refers to a major drop off point for typical refuse trucks in order that the waste collected can be transferred to the landfill by a larger vehicle, thus minimizing the number of vehicles hauling to the landfill. The preliminary financial analysis for the District 6 site indicated that one transfer station would be advantageous within the 20 year planning period.

End Use

Of importance is an end use plan for a site because of the long term care requirements. The Kilcona Park (District 4) site is typical of the kind of end use to be considered, that is, some form of recreational use.

<u>Implementation Plan</u>

Figure 10 illustrates the activities for implementing the recommendation.

The existing District 2 and District 4 landfills will be completed by 1989. In order to ensure sufficient facilities for 1989, the following steps must be implemented:

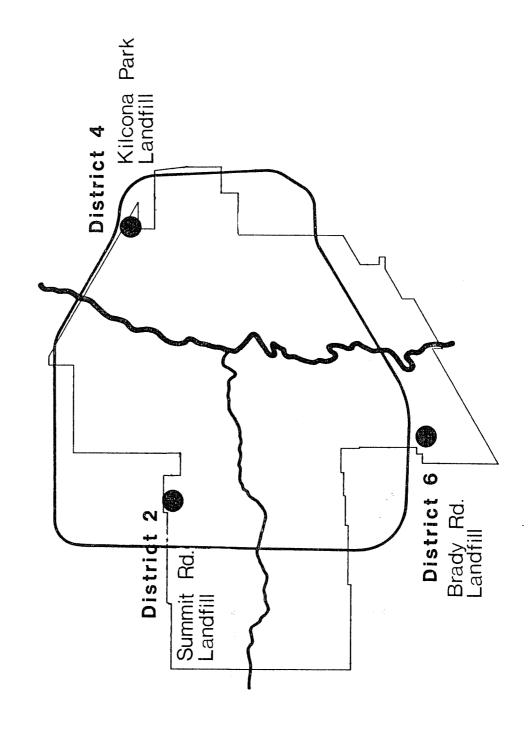
- 1.) Develop details for planned closure of the District 2 and District 4 landfills.
- 2.) Initiate land acquisition.
- 3.) Detailed engineering for development and transfer facilities.
- 4.) Establish a Citizen's Advisory Committee to work with the Administration in developing landfilling and end use concepts.

The process being recommended for implementation has been successfully used for the Kildona Park Landfill. The Citizen's Committee for the Kilcona Park Landfill provided good solid input throughout the implementation and operating phases, which has resulted in a desirable end product.

As in the Kilcona Park Landfill, consultants would be assigned to carry out detailed soil investigations and to establish specific land, transfer and operational requirements for the one site system.

TJK:jb 1985 04 01

Current Disposal Is By Sanitary Landfilling

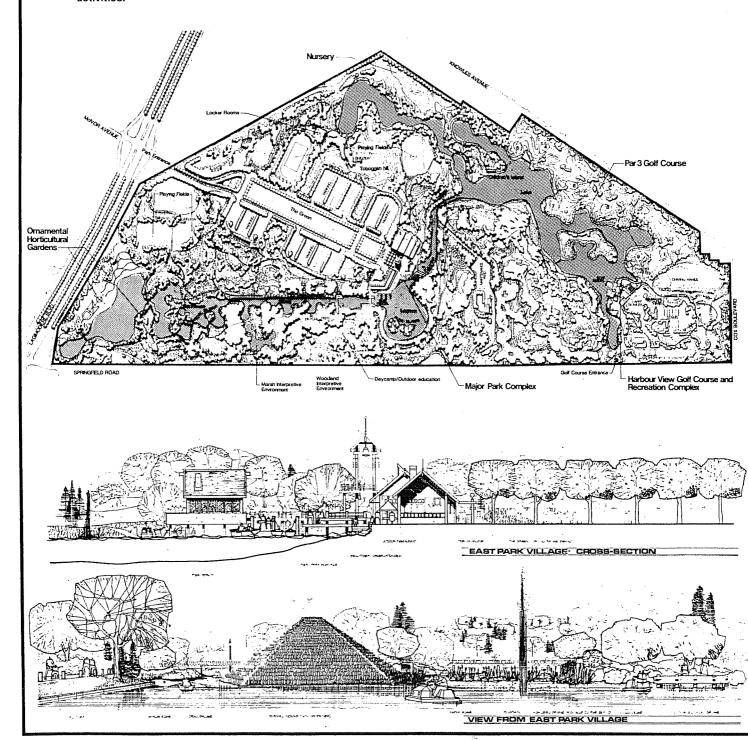


Kil-Cona Park

Winnipeg, Manitoba

Kil-Cona Park, when completed during the 1990's, will be the largest public park in the City of Winnipeg. The 182 hectare park development will in part be constructed on a 72 hectare sanitary landfill site. Unlike the development of the City's previous landfill operations for solid waste disposal, the planning of this site involves a careful integration of park needs with the requirements of solid waste disposal. The resultant terrain, comprised of rolling hills and over 6 miles of treated shoreline, will eventually disguise the former landfill operations; creating a diversified landscape, capable of accommodating a wide variety of year round recreational activities.

As prime consultants, Lombard North Group has been responsible for master planning and detailed design for most components of the park and continues to play a major role in ongoing park planning and development processes.



Select Preferred Sites Evaluate Site Alternatives & Financial Analysis **Environmental And Social Factors** Study Methodology For Alternative Sites **Establish Haul Costs Establish Disposal** -Operating Costs -Capital Costs & Transfer -Constraint Mapping Establish Disposal & -Social Carlons Considerations Establish Existing -Environmental Considerations **And Projected** Distribution Of Quantities Transfer Site Alternatives

Current And Projected
Solid Waste Quantities
(Not Including Construction,
Demolition Wastes & Clean Fill)

