

Photograph 31. Ghost Lake outflow at old rail bed, looking south (6 Sept 2007)



Photograph 32. Wetland at end of existing drill road (6 July 2010)




Photograph 33. Wetland at end of existing drill road (6 July 2010)



Photograph 34. Lichen and sphagnum to east of Lalor site (6 July 2010)



Photograph 35. Lichen and sphagnum to east of Lalor site (6 July 2010)



Photograph 36. Deep sphagnum to east of Lalor site, black spruce canopy (6 July 2010)



Photograph 37. Lichen cover on bedrock outcrop (6 July 2010)



Photograph 38. Panoramic of cleared Lalor site, numerous bedrock ridges (6 July 2010)



Photograph 39. Panoramic of cleared Lalor site, numerous bedrock ridges (6 July 2010)



Photograph 40. Panoramic of cleared Lalor site, numerous bedrock ridges (6 July 2010)



Photograph 41. Panoramic of cleared Lalor site, numerous bedrock ridges (6 July 2010)



Photograph 42. Panoramic of cleared Lalor site, numerous bedrock ridges (6 July 2010)



Photograph 43. Panoramic of cleared Lalor site, numerous bedrock ridges (6 July 2010)



Photograph 44. Panoramic of cleared Lalor site, numerous bedrock ridges (6 July 2010)



Photograph 45. Panoramic of cleared Lalor site, numerous bedrock ridges (6 July 2010)



Photograph 46. Panoramic of cleared Lalor site, numerous bedrock ridges (6 July 2010)



Photograph 47. Panoramic of cleared Lalor site, numerous bedrock ridges (6 July 2010)



Photograph 48. Panoramic of cleared Lalor site, numerous bedrock ridges (6 July 2010)




Photograph 49. Panoramic of cleared Lalor site, numerous bedrock ridges (6 July 2010)



Photograph 50. Bedrock and lichen south of site (6 July 2010)



Photograph 51. Drill road off south side of site (6 July 2010)



Photograph 52. Open canopy and treed rock to south side of Lalor site (6 July 2010)



Photograph 53. Treed muskeg to south side of Lalor site (6 July 2010)



Photograph 54. Grasses at cleared drill site at end of existing drill road (6 July 2010)




Photograph 55. Vegetation along disturbed area of Lalor access road (6 July 2010)



Photograph 56. Drill road to north of cleared alignment (6 July 2010)



Photograph 57. Disturbed area to north of Lalor access road alignment (6 July 2010)



Photograph 58. Vegetation downstream of culvert crossing 1 (former drill road) (6 July 2010)



Photograph 59. Vegetation upstream of culvert crossing 1 (former drill road) (6 July 2010)



Photograph 60. Vegetation downstream of culvert crossing 1 (former drill road) (6 July 2010)



Photograph 61. Culvert crossing 1 (Lalor access road) (6 July 2010)