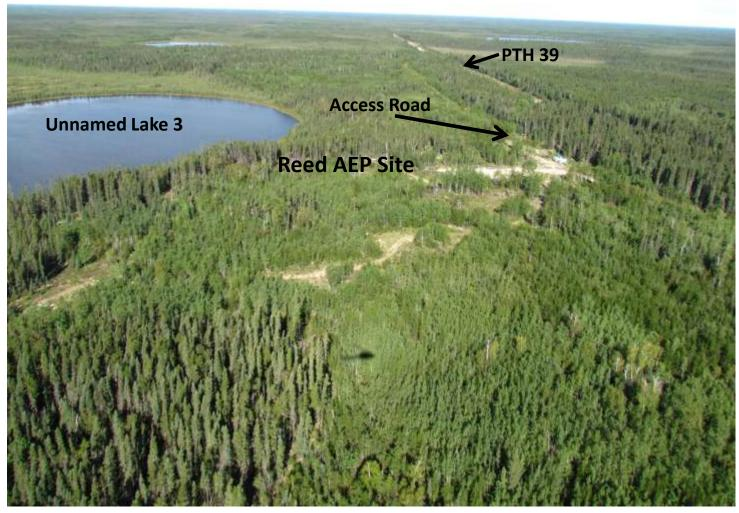
Issues Raised

- Site clearing
- Caribou protection
- Mining in parks
- Water quality
- Carbon footprint
- Noise and Traffic
- Recreation values
- Exploration approval process
- Spruce Point Mine





Before Site Clearing











After Site Clearing



Reed AEP Site and Access Road on right, PTH 39 on left, looking east (August 2012)



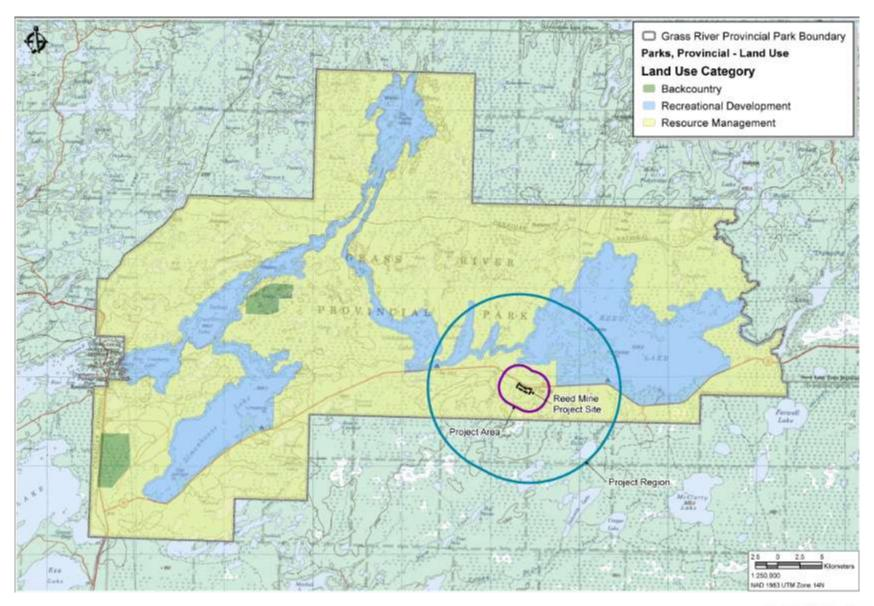


Reed AEP Site looking north, southern reach of Reed Lake approximately 3km in background (August 2012)



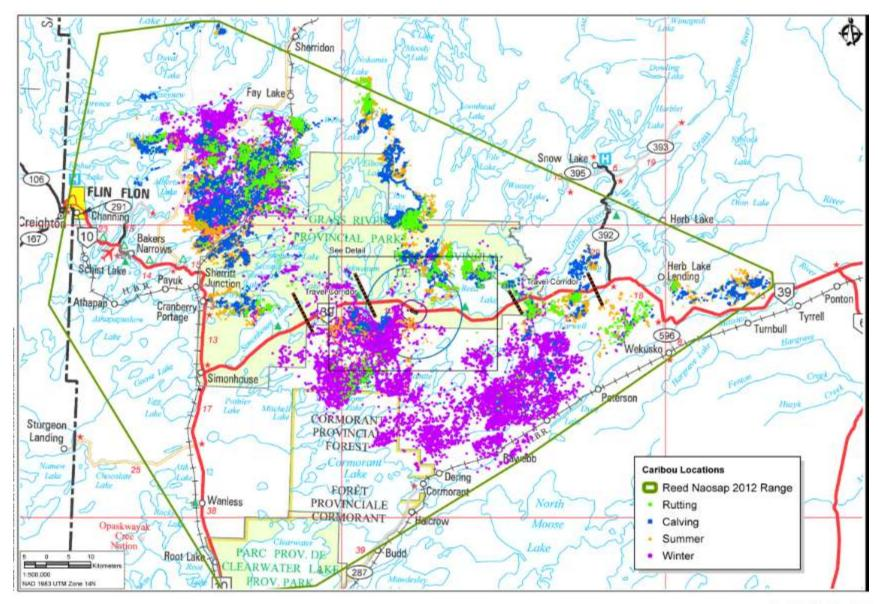






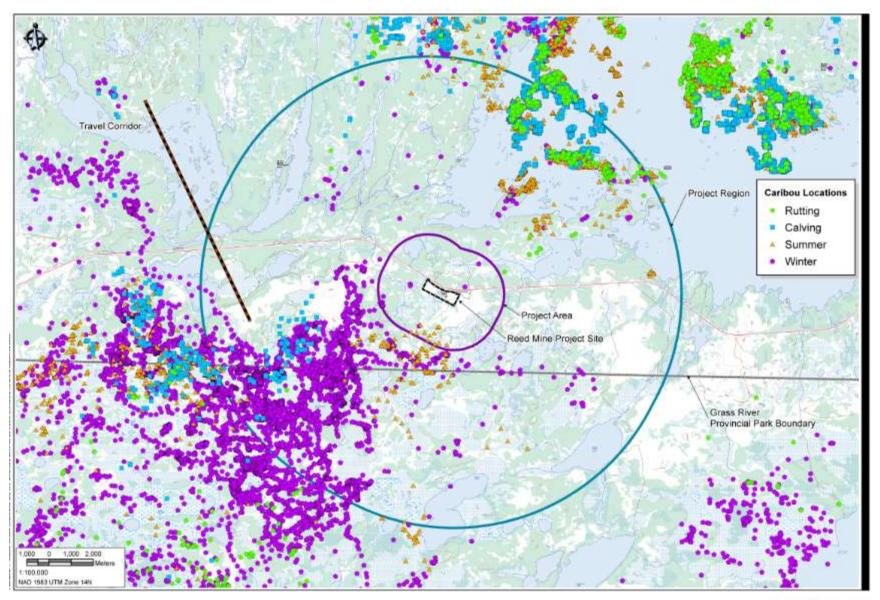




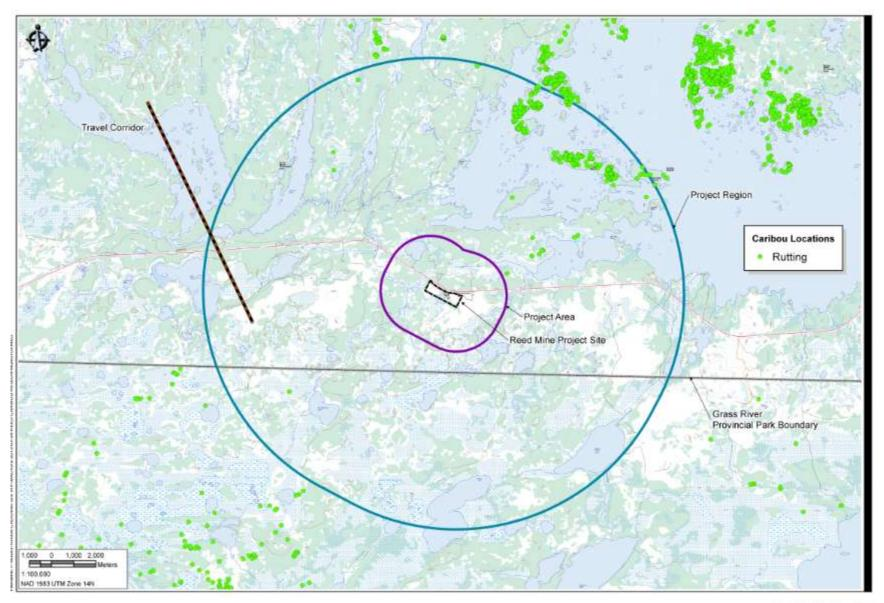






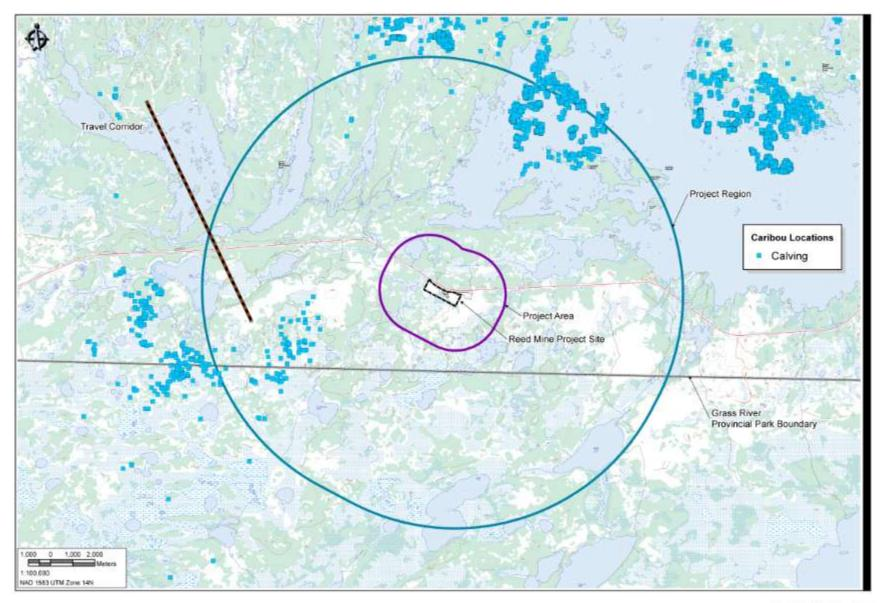






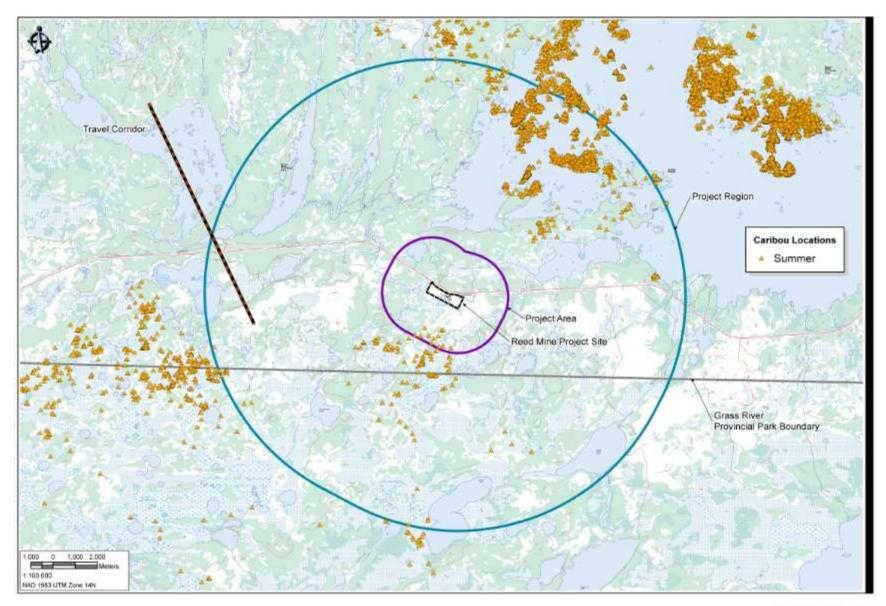






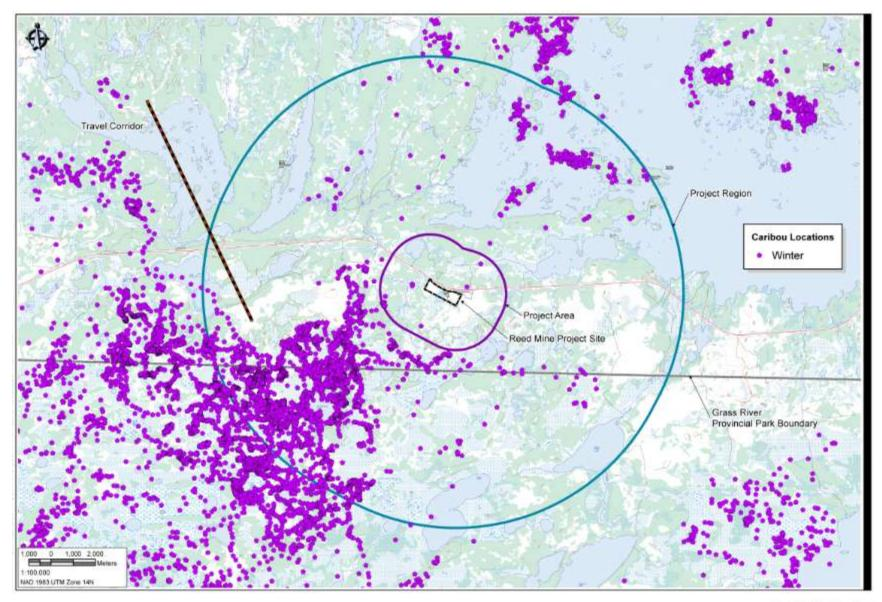






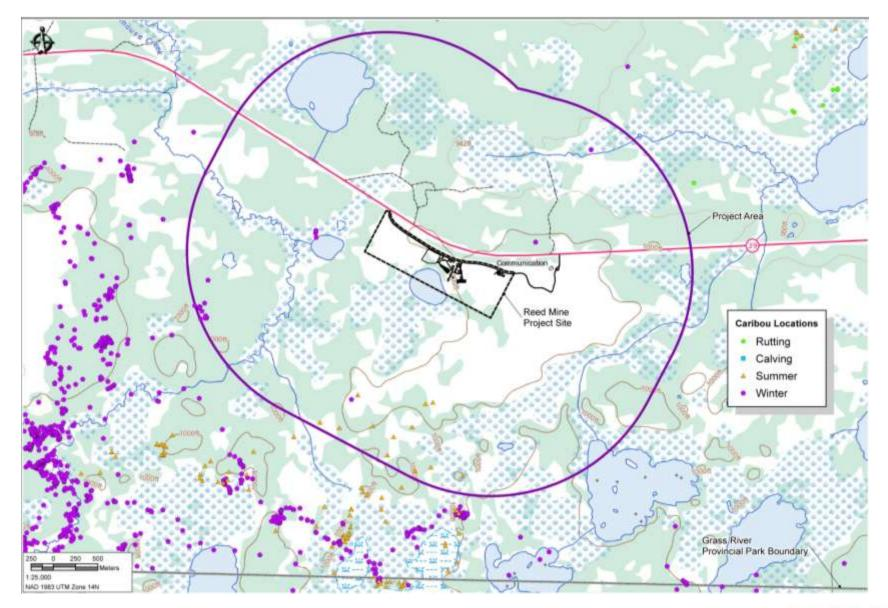








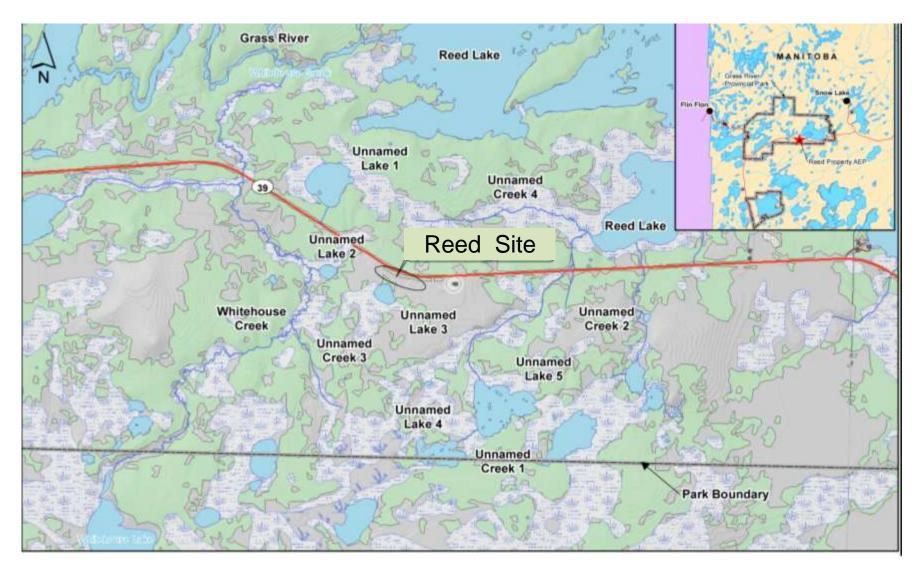









Reed Area Water Bodies









Rock storage pad





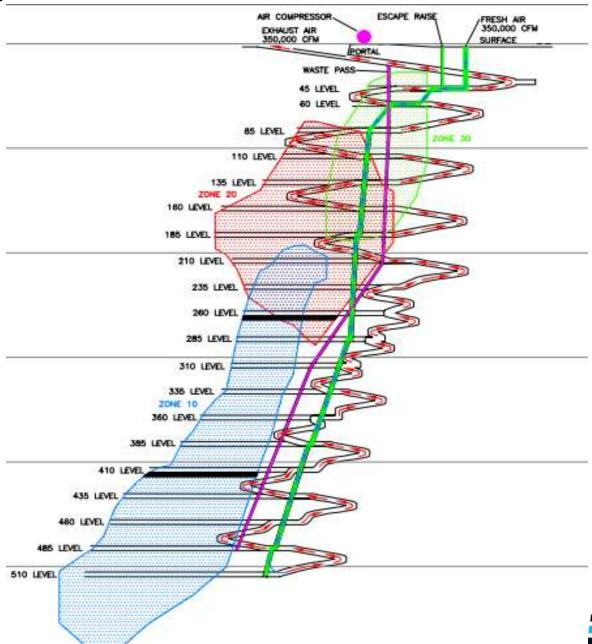


Reed AEP Site looking north, southern reach of Reed Lake approximately 3km in background (August 2012)





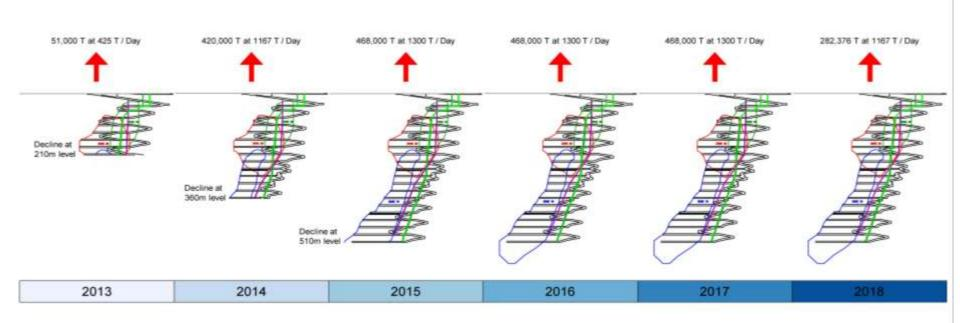
Reed AEP Longitudinal Section





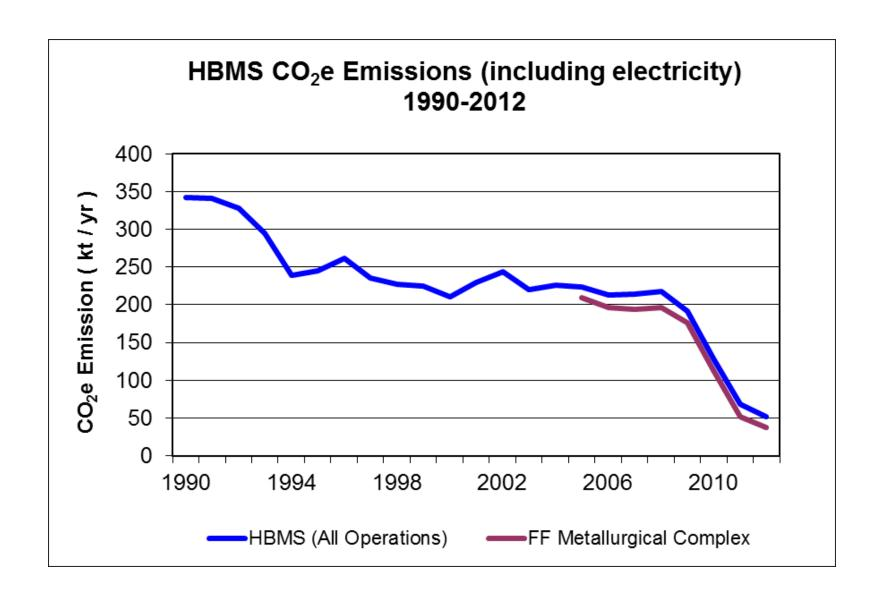


Mine Development Process



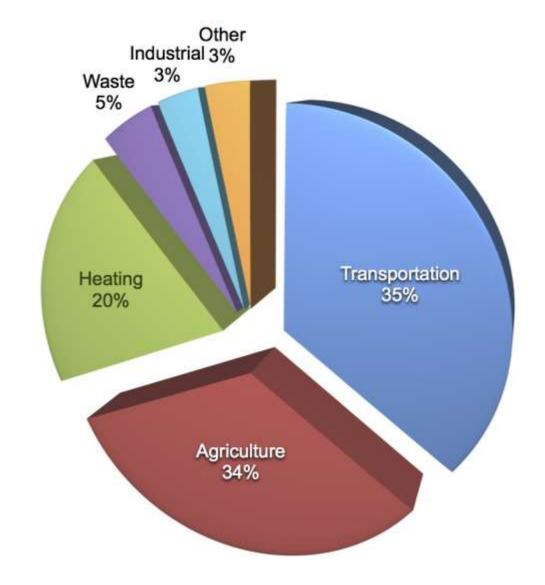












GHG by sector for the Province of Manitoba - 2010



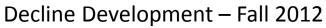



















Existing Infrastructure at Reed AEP Construction Camp











Looking East Toward AEP Site Along Existing Access Road (2011)







Looking West Along Existing Access Road (2011)











