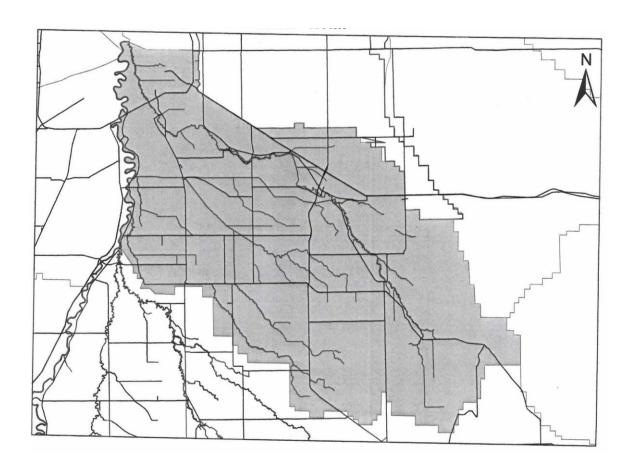
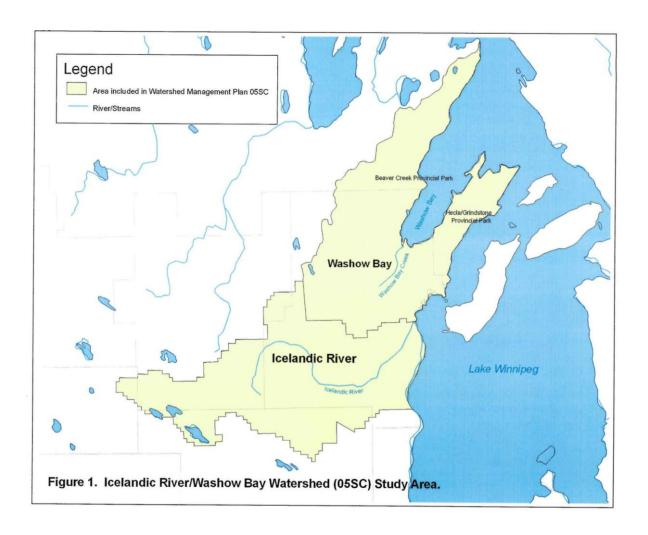


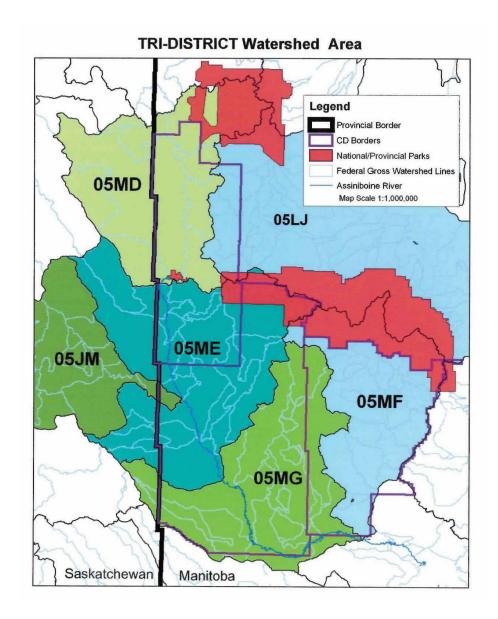
Plan 1 – East Souris River integrated watershed management plan.



Plan 2 - Seine River integrated watershed management plan.

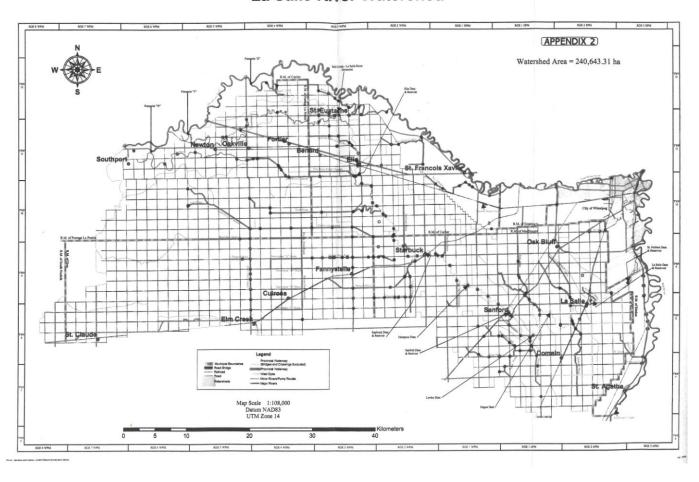


Plan 3 – Icelandic River Washow Bay Creek integrated watershed management plan (05SC)

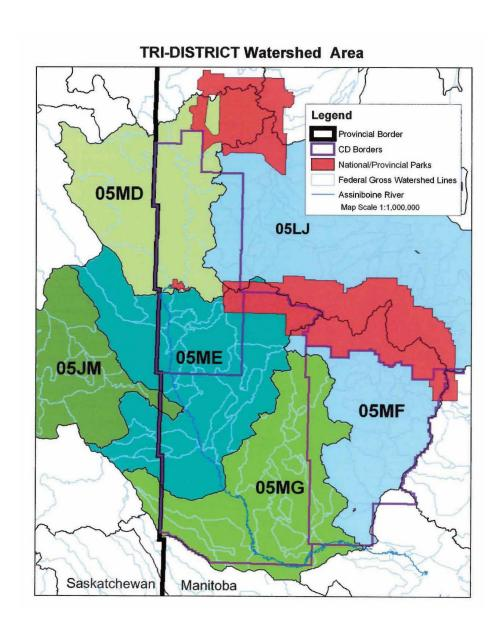


Plan 4 – Arrow-Oak River integrated watershed management plan (05MG)

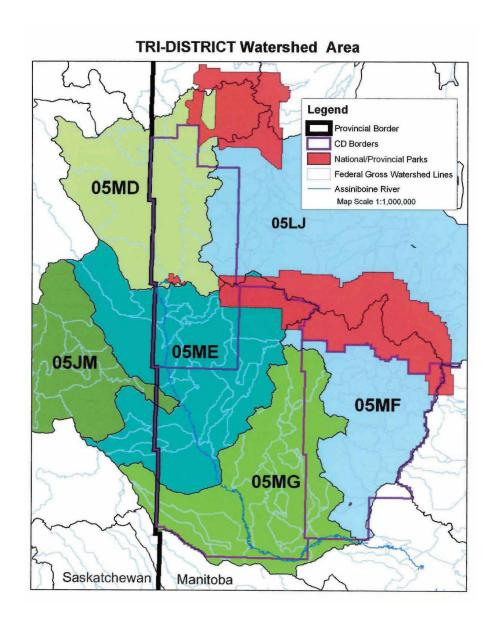
La Salle River Watershed



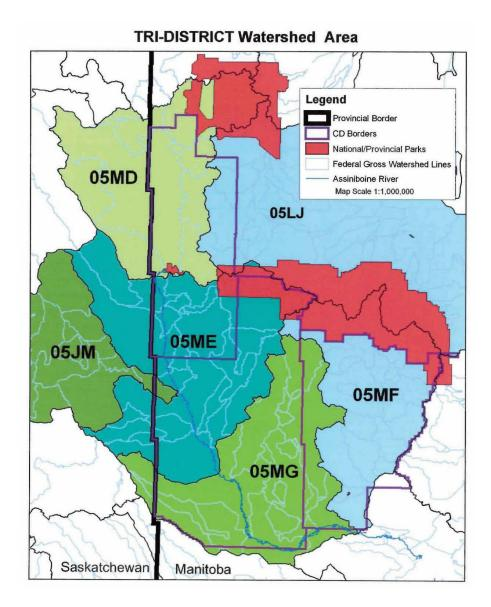
Plan 5 – La Salle River integrated watershed management plan (05OG).



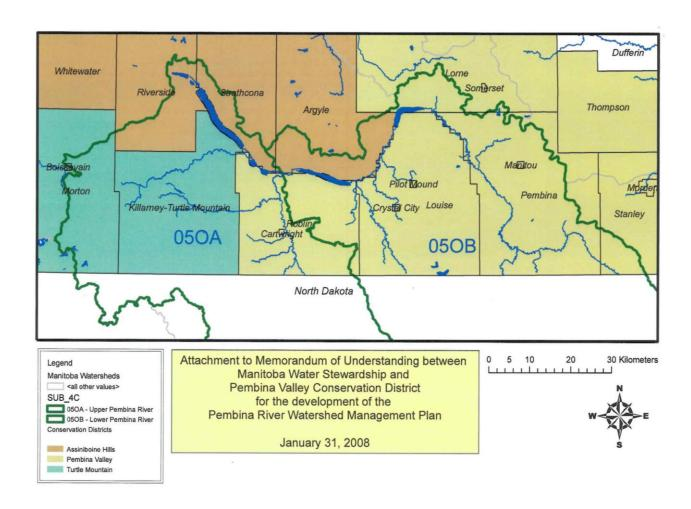
Plan 6 – Assiniboine-Birdtail integrated watershed management plan (05ME)



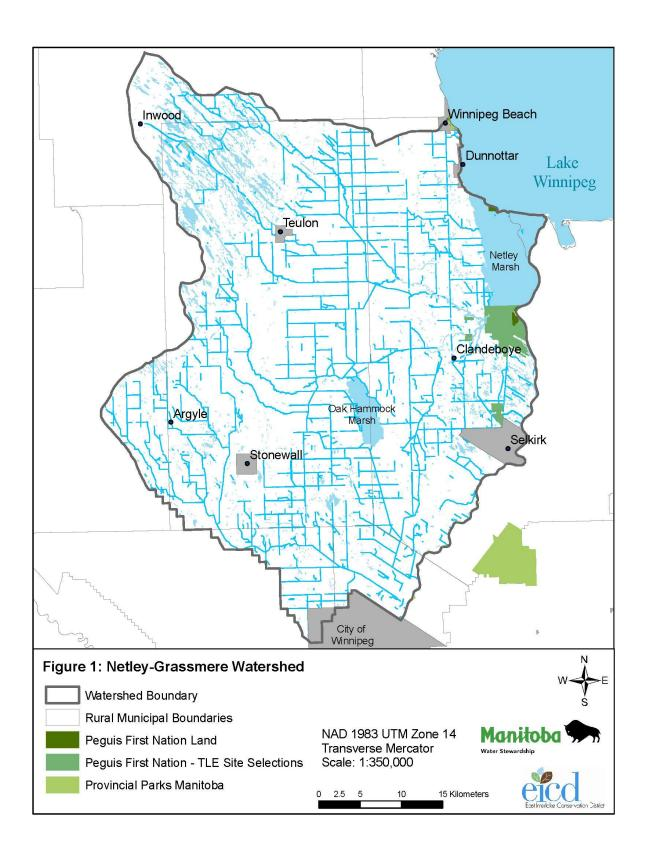
Plan 7 – Little Saskatchewan River integrated watershed management plan (05MF)



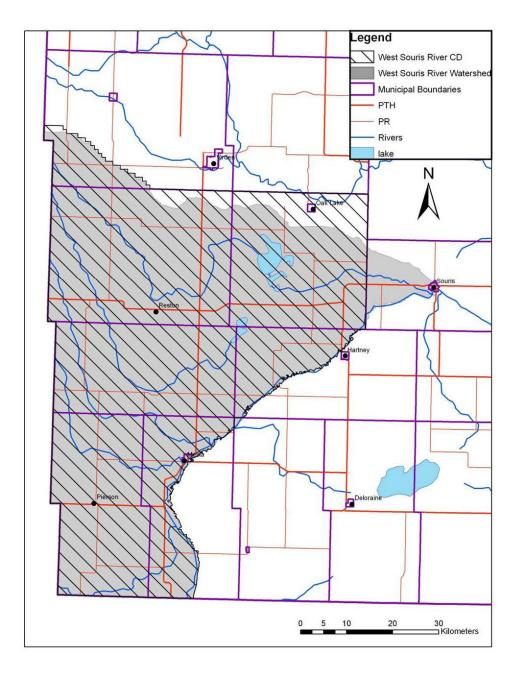
Plan 8 – Shell River integrated watershed management plan (05MD)



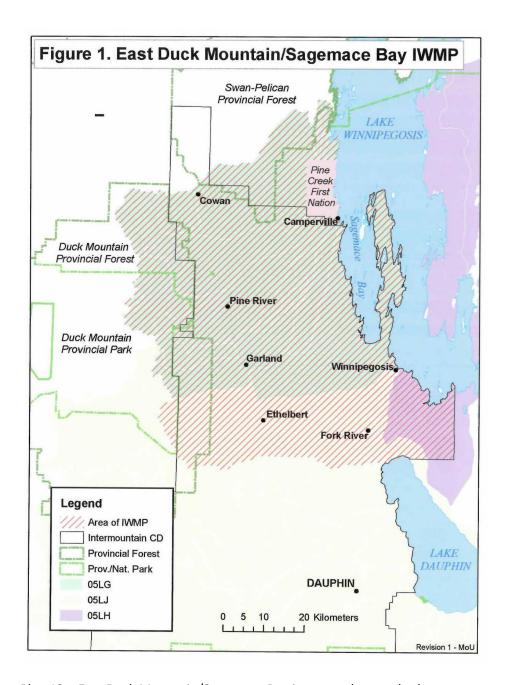
Plan 9 – Pembina River integrated watershed management plan (05OA and 05OB)



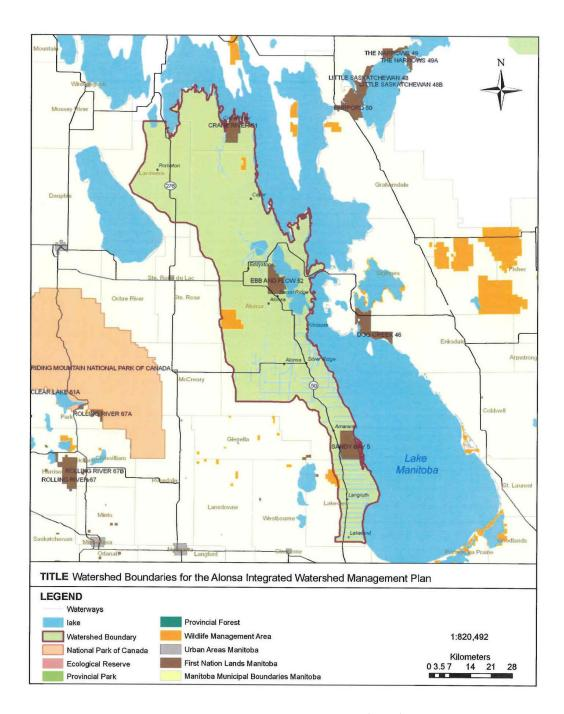
Plan 10 – Lower Interlake integrated watershed management plan (west half of 05OJ)



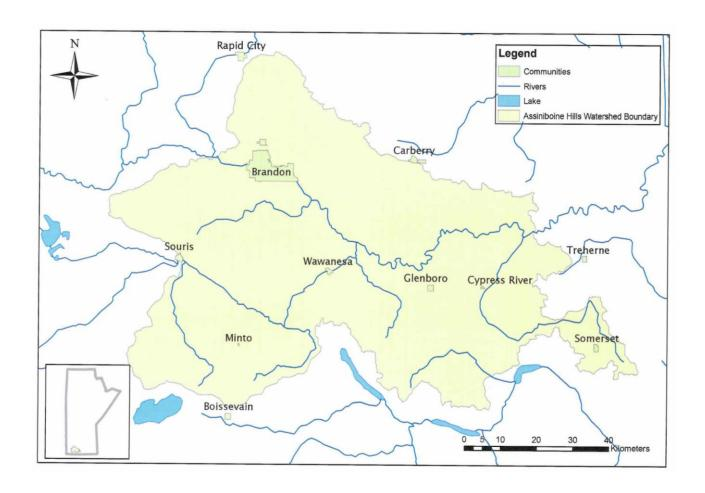
Plan 11 – West Souris River integrated watershed management plan.



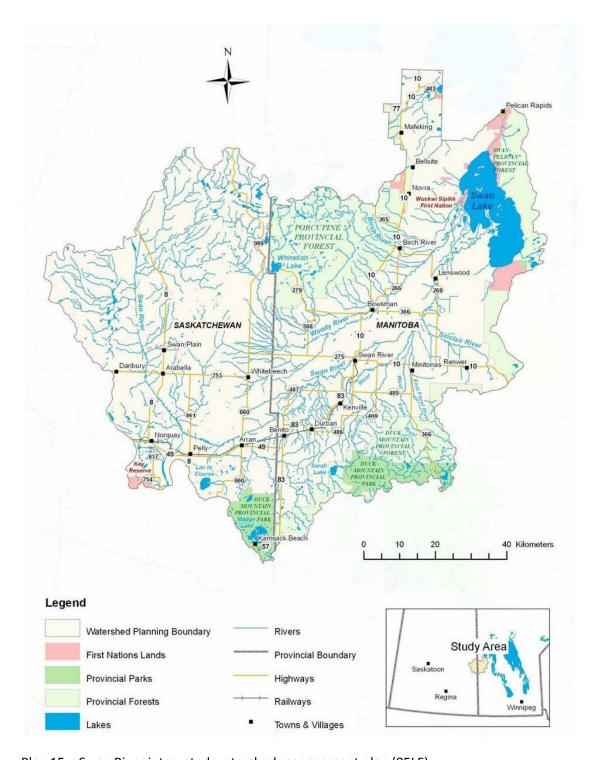
Plan 12 – East Duck Mountain/Sagemace Bay integrated watershed management plan.



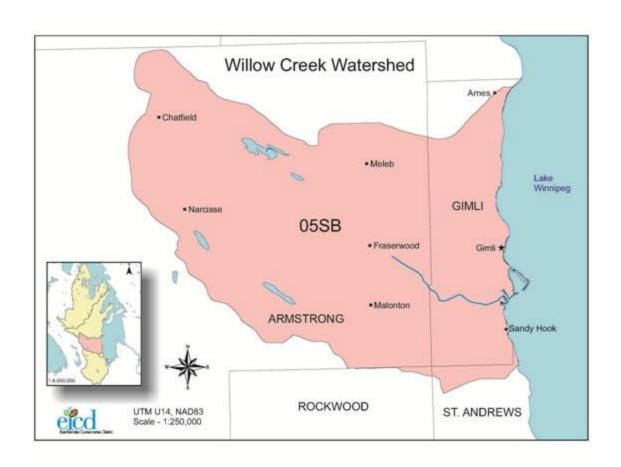
Plan 13 – Alonsa integrated watershed management plan (05LK)



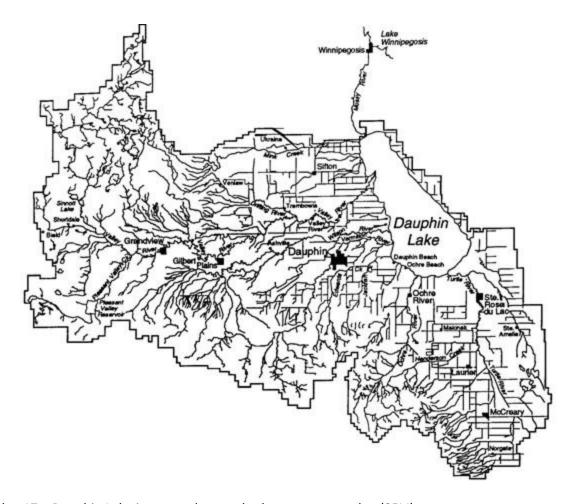
Plan 14 – Central Assiniboine and Lower Souris River integrated watershed management plan.



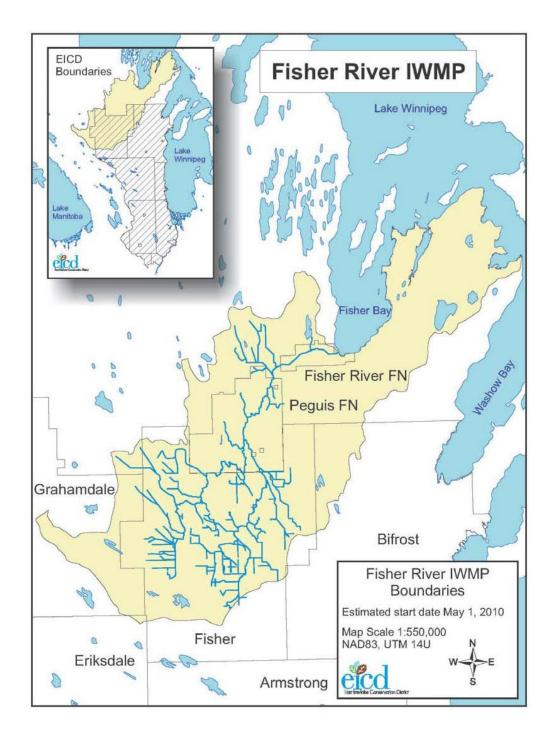
Plan 15 – Swan River integrated watershed management plan (05LE)



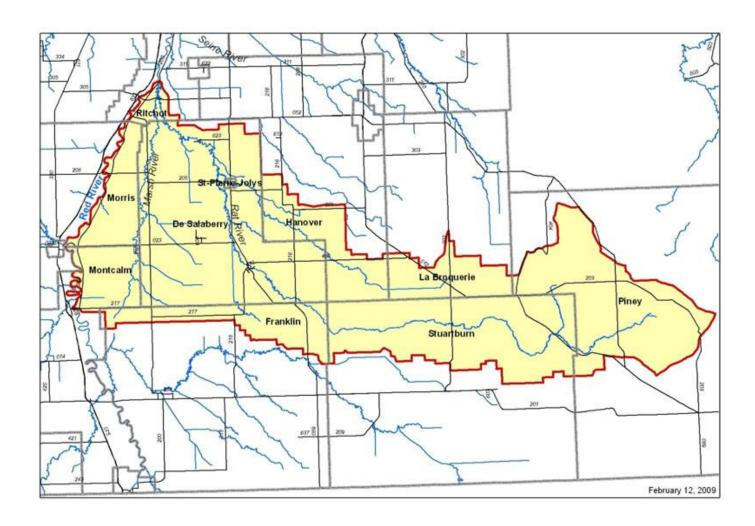
Plan 16 – Willow Creek integrated watershed management plan (05SB)



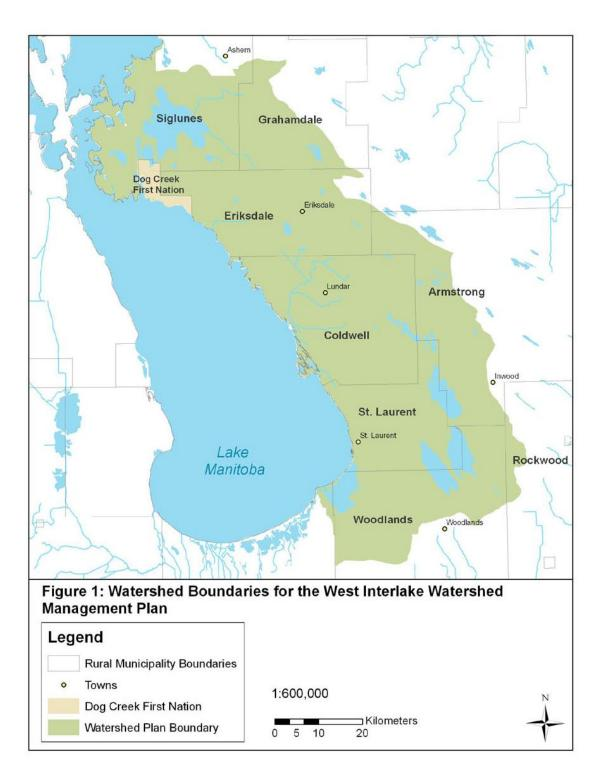
Plan 17 – Dauphin Lake integrated watershed management plan (05LJ)



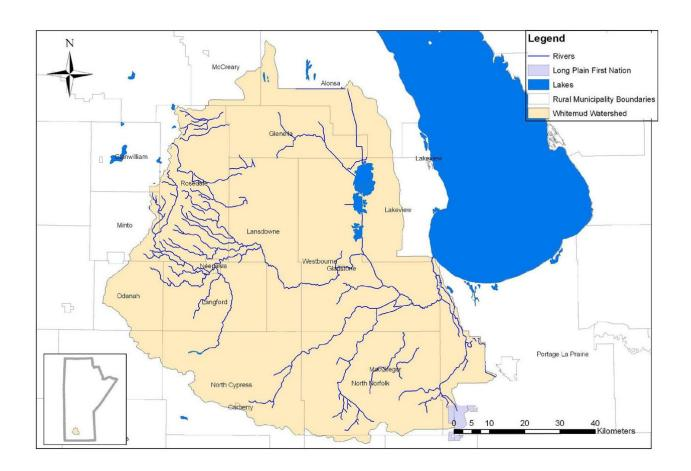
Plan 18 – Fisher River integrated watershed management plan (05SD)



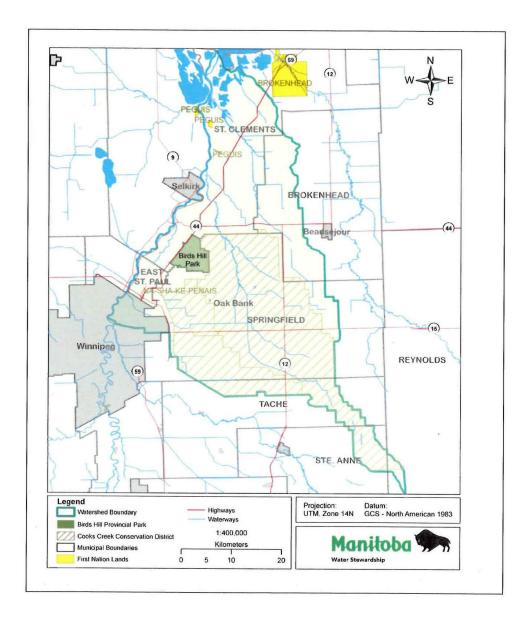
Plan 19 – Rat River integrated watershed management plan.



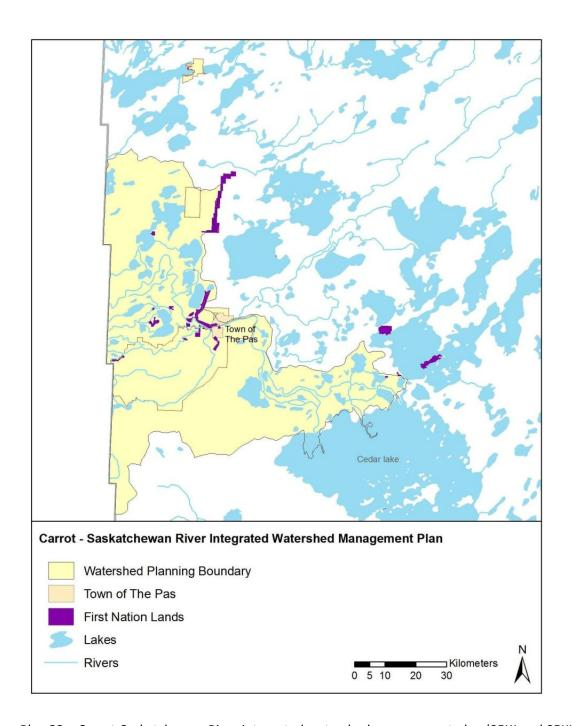
Plan 20 – West Interlake integrated watershed management plan (05LN)



Plan 21 – Whitemud River integrated watershed management plan (05LL)



Plan 22 – Cooks-Devils integrated watershed management plan (east 05OJ)



Plan 23 – Carrot-Saskatchewan River integrated watershed management plan (05KJ and 05KH)