Manitoba Environment Act Proposal Town of Manitou

August 2013



Jaimee Schmidt, P.Eng

Environment Act Proposal Form

Name of the development: Town of M	lanitou WTP a	nd Raw Water Pipeline Upgrades						
Type of development per Classes of D Transportation and Transmission, Wa		egulation (Manitoba Regulation 164/88):						
Legal name of the proponent of the development: Town of Manitou Mailing address: Box 280 Manitou, MB R0G 1G0								
Location (street address, city, town, m Town of Manitou SW 30-03-08 Name of proponent contact person for Jaimee Schmidt, P.Eng.								
Phone: 204-726-6766 Fax: 204-726-7196	Mailing addr	P.O. Box 22080, 2010 Currie Blvd. Brandon, MB R7A 6Y9						
Email address: jaimee.schmidt@	gov.mb.ca							
Webpage address:								
Date: August 19, 2013	proponent:	proponent, or corporate principal of corporate						
	Printed name	e: Jaimee Schmidt, P.Eng.						

A complete **Environment Act Proposal (EAP)** consists of the following components:

- · Cover letter
- Environment Act Proposal Form
- Reports/plans supporting the EAP (see "Information Bulletin - Environment Act Proposal Report Guidelines" for required information and number of copies)
- Application fee (Cheque, payable to Minister of Finance, for the appropriate fee)

Per Environment Act Fees Regulation (Manitoba Regulation 168/96):

Class 1 Developments\$500
Class 2 Developments\$5,000
Class 3 Developments:
Transportation and Transmission Lines....\$5,000
Water Developments\$50,000
Energy and Mining\$100,000

Submit the complete EAP to:

Director
Environmental Assessment and Licensing Branch
Manitoba Conservation
Suite 160, 123 Main Street
Winnipeg, Manitoba R3C 1A5

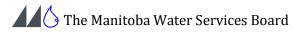
For more information:

Phone: (204) 945-7100 Fax: (204) 945-5229

Toll Free: 1-800-282-8069, ext. 7100 http://www.gov.mb.ca/conservation/eal

Table of Contents

Execu	utive Sun	nmary		1
List o	f Acrony	ms		2
1.0	Introd	uction		4
	1.1	Backgro	ound Information	4
		1.1.1	Previous Studies	4
		1.1.2	Population	5
		1.1.3	Current and Projected Water Use	5
		1.1.4	Raw Water Source	6
		1.1.5	Water Rights Act	7
		1.1.6	Water Quality	7
		1.1.7	Compliance Plan	8
2.0	Descri	ption of P	roposed Development	8
	2.1	Project	Description	8
		2.1.1	Operation and Maintenance	10
	2.2	Certific	ate of Title	10
	2.3	Existing	g and Adjacent Land Use	10
	2.4	Land U	se Designation and Zoning	10
	2.5	Project	Schedule	11
	2.6	Project	Funding	11
	2.7	Regulat	tory Approvals	11
	2.8	Public (Consultation	11
	2.9	Storage	e of Petroleum Products and Other Chemicals	11
3.0	Physic	al Environ	nment	12
	3.1	Physiog	graphic Setting and Climate	12
	3.2	Hydrog	geology	12
	3.3	Hydrolo	ogy	12
	3.4	Fish an	d Fish Habitat	13
	3.5	Wildlife	e Habitat and Vegetation	13
	3.6	Socioed	conomic	14
	3.7	Heritag	ge Resources	14
4.0	Poten	tial Enviro	nmental Effects	14
	4.1	Air Qua	ality	14
	4.2		, , , , , , , , , , , , , , , , , , ,	
	4.3	Surface	e Water, Fish and Fish Habitat	15
	4.4		Quality	
	4.5		dwater Levels	
	4.6	Vegeta	tion	18
	4.7	Wildlife	e Habitat and Vegetation	18



	4.8	Noise and Vibration	. 19
	4.9	Employment/Economy	. 19
	4.10	Human Health and Well Being	. 19
	4.11	Climate Change	. 19
5.0	Environ	mental Management Measures	. 20
	5.1	Air Quality	. 20
	5.2	Soils	. 20
	5.3	Surface Water	. 20
	5.4	Groundwater	. 21
	5.5	Vegetation and Wildlife	. 21
	5.6	Fisheries	. 21
	5.7	Noise and Vibration	. 21
	5.8	Water Conservation	. 21
	5.9	Socio-Economic Implications	. 21
6.0	Referen	ces	. 22
Append	dix A – Si	te Plans	. 23
Append	dix B – M	lembrane Flow Diagram	. 26
Append	dix C – Fi	sh Species	. 28
Append	dix D – W	/ater Rights Licence	.31
Append	dix E – M	WSB Guidelines for Watercourse Crossings	. 34
Append	dix F – Ce	ertificate of Title	.37
Append	dix G – Pı	rojected Reject Quality	.39
Append	dix H – W	/ater Quality	.43

Executive Summary

The Town of Manitou requested The Manitoba Water Services Board (MWSB) to prepare an Environment Act Proposal for a Class 1 Development License under the Manitoba Environment Act for an upgrade to the water treatment plant (WTP) and raw water pipeline. This document provides the compiled information required on Manitoba Conservation's Environment Act Proposal Report Guidelines and Supplementary Guidelines for Municipal Water Supply Systems. This Environment Act proposal includes components for a raw water pipeline and a new water treatment plant including a membrane reject line.

The Town of Manitou Water Treatment Plant (WTP) which was originally constructed in 1963/64 by the Manitoba Water Supply Board who operated it until the early 2000's. The Manitou WTP receives raw water from the Mary Jane Reservoir, which was constructed on the Mary Jane Creek by the Prairie Farm Rehabilitation Administration (PFRA), and is approximately 10 km northwest of the Town. The existing plant consists of a lime and soda ash treatment process. The Town currently operates the WTP and distribution system.

Sludge produced during the treatment process is discharged to a lift station outside the WTP that is pumped to two clay lined sludge retention ponds which are located northeast of the plant. Environment Act Licence No. 2504 issued in May 2001 permits the Town of Manitou to operate the sludge dewatering cells.

The proposed development includes the construction of 10.5 L/s ultrafiltration and reverse osmosis WTP. The treatment system will be required to have a reject pipeline whereby highly mineralized reject water will be discharged to a nearby drain which flows into the Mary Jane Creek which flows into the Pembina River. A new WTP building will be constructed to house the new treatment equipment. Construction of a new building will allow for simplified construction during the equipment upgrading process and will allow the existing plant to provide the Town with treated water.

A new 250 mm raw water pipeline will be constructed from the Mary Jane Reservoir to the WTP. The length of the new pipeline will be approximately 11.5 km. A preliminary pipeline route can be found in Appendix A.

List of Acronyms

AO Aesthetic Objective

DBP Disinfection By-Product

DWSA Drinking Water Safety Act

EAP Environment Act Proposal

GCDWQ Guidelines for Canadian Drinking Water Quality

GUDI Groundwater Under Direct Influence of Surface Water

MWSB Manitoba Water Services Board

ODW Office of Drinking Water

RM Rural Municipality

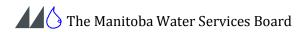
TDS Total Dissolved Solids

THM Trihalomethane

TOC Total Organic Carbon

UV Ultraviolet

WTP Water Treatment Plant



1.0 Introduction

The Town of Manitou requested The Manitoba Water Services Board (MWSB) to prepare an Environment Act Proposal for a Class 1 Development License under the Manitoba Environment Act for an upgrade to the water treatment plant (WTP) and raw water pipeline. This document provides the compiled information required on Manitoba Conservation's Environment Act Proposal Report Guidelines and Supplementary Guidelines for Municipal Water Supply Systems. This Environment Act proposal includes components for a raw water pipeline and a new water treatment plant.

1.1 Background Information

The Town of Manitou is located in southern Manitoba on Provincial Trunk Highway #3, approximately 80 km south of the City of Portage la Prairie. The Town currently has a population of approximately 800 people.

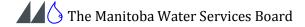
The Town of Manitou Water Treatment Plant (WTP) was originally constructed in 1963/64 by the Manitoba Water Supply Board who operated it until the early 2000's. The Manitou WTP receives raw water from the Mary Jane Reservoir, which was constructed on the Mary Jane Creek by the Prairie Farm Rehabilitation Administration (PFRA), and is approximately 10 km northwest of the Town. The existing plant contains a lime and soda ash treatment process. The Town currently operates the WTP and distribution system.

Sludge produced during the treatment process is discharged to a lift station outside the WTP and is then pumped to two clay lined sludge retention ponds which are located northeast of the plant. Sludge retention in these cells allows particulate matter to settle. Supernatant is collected in an under-drainage piping system and allowed to discharge to a nearby 1st order drain which drains into the Mary Jane Creek. Environment Act Licence No. 2504 issued in May 2001 permits the Town of Manitou to operate the dewatering sludge cells.

1.1.1 Previous Studies

An engineering assessment for the Town of Manitou was conducted by AECOM in February 2009 to assess and review the existing infrastructure and water supply system in the Town of Manitou. The engineering assessment recommended major upgrades to the WTP in order to meet regulations.

A Water Treatment Plant Upgrading Study was written by MWSB in January 2012 for the Town of Manitou, to investigate the water supply system, water quality, design considerations and cost estimates for an upgrade to the existing treatment system. A rural water pipelines feasibility study was completed by MWSB for the RM of Pembina in August 2013.



1.1.2 Population

Based on 2011 Census data, the Town of Manitou has an estimated population of 808 residents. This was up from 718 in the 2006 Census. The population has been in general decline since the mid 1970's, however there have been times of growth such as in 2001 and 2008. An assumed 0.5% annual growth rate factor over 20 years results in a future population of 893.

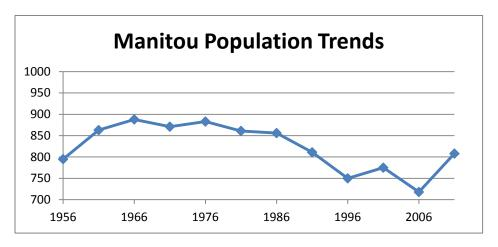


FIGURE 1 - POPULATION TRENDS

1.1.3 Current and Projected Water Use

A WTP is designed based on peak day demand. When calculating water consumption, typical average daily water usage ranges from 250 L/person/day to 300 L/person/day and peak day usage (peak day factor) is typically 1.5 to 2.0 times greater. Consumptions of 250 L/person/day and a peak day factor of 2.1 were used for this study. The projected treated water demands are summarized in Table 1.1. The projected treated water demand for the Town of Manitou is 6.51 L/s. The projected peak day water demand for the pipeline extensions in the RM of Pembina is 3.65 L/s. With a projected 25% reject for the treatment system, the total raw water demand for the town and the RM are approximately 14 L/s. This number will need to be verified when the design and connections are finalized.

TABLE 1.1 – FUTURE 20 YEAR WATER DEMANDS

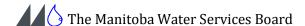
	Unit	
Manitou Population		808
Manitou 20 Year Population		893
Average Demand		
Consumption/capita/day	L/c/day	x 250
Average Day Demand = 893 x 250	L/day	223,250
Peak Demand		
Average Day Demand	L/day	223,250
Peak Day Factor		x 2.1
Peak Day Demand	L/day	468,754
Average Day Flow (20hrs)	L/s	3.1
Peak Day Flow (20 hrs)	L/s	6.51
Rural Water Peak Day Demand	L/s	3.65
Treatment Capacity (20hrs)	L/s	10.5

1.1.4 Raw Water Source

The Mary Jane Reservoir located at NE 9-4-9 W is reported to have approximately 1,150 acre-feet of storage with an average annual inflow of 295 acre-feet from the surrounding watershed. The Town has a Water Rights Act Licence to withdraw 95 acrefeet of water from the reservoir annually. Raw water from the reservoir initially flows by gravity via a 250 mm (10") diameter pipeline to a wet-well located below the raw water pumphouse. Raw water is pumped from the wet-well via two alternating submersible pumps to the WTP via a 150 mm (6") diameter asbestos cement pipeline. Two submersible pumps with a rated power of 3.7 kW (5 HP) are located in the wet-well at the pumphouse.

A concrete overflow weir is located along the south shore of the reservoir. The reservoir level is regulated as excess water flows into the overflow weir and drains to a stream on the opposite side of the berm.

The reservoir is equipped with aeration equipment that operates during the winter to keep a portion of the reservoir free of ice.



1.1.5 Water Rights Act

The Town of Manitou Water Rights Act Licence No. 2009-085 indicates the maximum rate at which water may be diverted shall not exceed 5 L/s and the total quantity of water diverted in any one year shall not exceed 117.18 cubic decametres.

It is estimated that the Town of Manitou currently uses approximately 79 dam³/year and pumps at a rate of approximately 6.3 L/s on a peak day.

In order to meet peak day demands from a rural water system in the RM of Pembina as well as the projected 20 year population for the Town of Manitou an amendment to the current Water Rights Act Licence will be required. A raw water pumping rate of 14 L/s and a yearly withdrawal of 138 dam³ will be required. These numbers will be verified when final design of the WTP is completed.

1.1.6 Water Quality

The Office of Drinking Water (ODW) currently conducts annual audits of all public water systems which includes sampling and chemistry analysis every three years for secure groundwater sources and once per year for surface water and GUDI supply systems. The following table outlines water quality parameters including hardness, iron, manganese, trihalomethanes (THM), total dissolved solids (TDS), total organic carbon (TOC), colour, and turbidity. In addition the operator tests chlorine residuals daily on the treated water.

The raw water has high hardness, turbidity, total dissolved solids and total organic carbon. The existing treatment system does not reduce all parameters below the maximum acceptable concentration or the aesthetic objective. The proposed treatment system upgrade will address all the parameters that exceed the GCDWQ. At present, treated water quality parameters exceeding the GCDWQ include THMs, total dissolved solids, and turbidity.

Unit **Treated Water** Parameter Raw Water **GCDWQ** Hardness (Total) as CaCO3 301-358 170-213 $\leq 200/500^{a}$ mg/L 0.107-0.056 < 0.02 mg/L ≤ 0.3 Manganese mg/L 0.299-0.253 0.003-0.0116 ≤ 0.05 ≤ 100^b **THMs** μg/L 149-198 **Total Dissolved Solids** mg/L 584-638 560-652 ≤ 500 Total Organic Carbon 6.4-10.5 mg/L 5.6-13.5 True Colour CU 30-60 <5.0-5.0 ≤ 15 **Turbidity** NTU 3.10-1.82 0.75-0.21 $\leq 0.3 / 0.1^{\circ}$

Table 1.2 Water Quality Results (2009-2010 ODW Sampling)

1.1.7 Compliance Plan

An engineering assessment was completed by AECOM in February 2009. The assessment concluded that the raw water source is generally good and only exceeds the potable water standards for turbidity, colour and manganese. Bacteriological standards are being met. The operating licence states that the compliance plan should be updated and re-submitted to address:

- a) total trihalomethanes and bromodichloromethane in the distribution system.
- b) 99.9% (3-log) reduction or inactivation of *Cryptosporidium* oocysts and *Giardia lamblia* cysts.
- c) turbidity

2.0 Description of Proposed Development

2.1 Project Description

The proposed development includes the construction of a 10.5 L/s ultrafiltration and reverse osmosis WTP. The treatment system will be required to have a reject pipeline whereby highly mineralized reject water will be discharged to a nearby drain. A new WTP building will be constructed to house the new treatment equipment. Construction of a new building will allow for simplified construction during the equipment upgrading process and will allow the existing plant to provide the Town with treated water. The new building will be constructed on a reinforced concrete foundation which includes an underground rapid mix tank, break tank,

^a Hardness levels greater than 200 are considered poor but tolerable. Hardness levels greater than 500 are generally considered unacceptable

^bTHM based on average of quarterly samples

^c Turbidity limits as follows: 1.0 NTU for slow sand or diatomaceous earth filtration, 0.3 NTU for chemically assisted filtration, and 0.1 NTU for membrane filtration

reject water tank, as well as treated water storage and a distribution pumping well. It is beneficial to place the mixing tank, break tank, and reject water tank under the WTP as it reduces the building's overall footprint.



FIGURE 2.1 - LOCATION OF WTP



FIGURE 2.2 - LOCATION OF SLUDGE PONDS

This EAP pertains to the storage and discharge of the membrane unit reject to the storage pond and then to a 1st order drain which drains into Mary Jane Creek. Highly mineralized reject water generated from the membrane treatment will be pumped to the existing lime sludge ponds which will no longer be needed for their current purpose. The reject water will be discharged twice per year into the adjacent drain. Based on a reject stream of 3.42 L/s and an operating day of 20 hours with 4 hours for WTP maintenance, the total pond volume required for 6 months of reject is approximately 44,940 m³. The existing sludge ponds do not provide enough capacity to hold the required volume for 180 days, and will be deepened and expanded to the east. The existing forcemain from the WTP to the reject ponds is 100 mm which will be sufficient to handle the reject water.

A new 250 mm raw water pipeline will be constructed from the Mary Jane Reservoir to the WTP. The length of the new pipeline will be approximately 11.5 km. A preliminary pipeline route can be found in Appendix A.

2.1.1 Operation and Maintenance

The Town of Manitou will be responsible for operation and maintenance of the WTP. The RM of Pembina will be responsible for maintaining the rural water pipelines. In addition, the operator will be required to submit bi-weekly water samples for bacteriological testing in accordance with the Manitoba Drinking Water Quality Standards Regulation. An operator will also be required to read water meters on a quarterly basis and respond to maintenance issues related to the system.

2.2 Certificate of Title

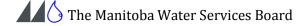
The proposed raw water pipeline will be constructed in municipal and provincial right of ways and private easements if required. The WTP will be located on municipal owned land in 30-03-08 W, at the location of the existing WTP. This land is registered under Her Majesty The Queen. The Certificate of Title for the sludge ponds are provided in Appendix F.

2.3 Existing and Adjacent Land Use

The proposed land for the development will be on municipal owned land at the existing WTP property. Adjacent land is used for agriculture. Existing and adjacent land use will not change as a result of this development. The raw water pipeline will be constructed in municipal and provincial right of ways and private easements if required.

2.4 Land Use Designation and Zoning

Zoning designation for the pipelines on municipal owned land is not applicable.



2.5 Project Schedule

The project is scheduled to commence and be completed in the 2014/2015 construction year depending on the receipt of all approvals.

2.6 Project Funding

This project is eligible for cost sharing between the MWSB and the Town of Manitou subject to all approvals in place and availability of funding.

2.7 Regulatory Approvals

The following branches/departments will be provided with copies of plans and specifications for information purposes and for the purposes of approvals and agreements:

Manitoba Conservation and Water Stewardship Office of Drinking Water Manitoba Infrastructure and Transportation

The contractor will be required to contact MTS, Hydro and gas utilities for utility locations and approvals.

2.8 Public Consultation

A public consultation will be held in the near future to discuss the proposed plant upgrades to the citizens of the Town of Manitou. It is not expected that there will be major concerns forwarded to the municipality regarding the upgrades.

2.9 Storage of Petroleum Products and Other Chemicals

Fuel will not be stored on-site at any time or location along the proposed construction route or near any water source. Fuel will be supplied by fuelling trucks which are regulated under The Storage and Handling of Petroleum Products and Allied Products Regulation. Records of fuel volumes and an emergency response plan which includes spill prevention, notification and response will be implemented. No fuelling activities will be permitted within 100 m of watercourses during construction. During construction, the contractors will be required to ensure that all equipment is properly maintained to prevent leaks of fuel and motor fluids.

There will be no storage of petroleum products or other chemicals at the reservoir during operation of the proposed development. Maintenance activities for the wells do not require refuelling on-site. Chemicals associated with the operation of the plant (sodium hypochlorite & sodium hydroxide) will be stored in designated areas within the plant complete with spill containment. General household cleaning products will also be stored at this site.

3.0 Physical Environment

3.1 Physiographic Setting and Climate

The Town of Manitou is located in southern Manitoba on Provincial Trunk Highway #3, approximately 80 km south of the City of Portage la Prairie. The Town currently has a population of approximately 800 people.

Based on Environment Canada climatic data, the mean annual temperature in the area is 5.7 degrees Celsius with below zero average daily temperatures from November through March. Mean annual precipitation as recorded at Morden, MB, the nearest weather station, is approximately 343 mm.

TABLE 3.1 ENVIRONMENT CANADA HISTORICAL WEATHER – MORDEN, MANITOBA

	Jan	Feb	Mar	Apr	May	Jun	Jul	Aug	Sept	Oct	Nov	Dec	Average
Temperature °C													
Daily Average	-8.6	-6.5	2.4	6.7	12.7	18	22.7	19.8	13.9	5	-4.8	-13.5	5.7
Daily Max	-3.9	-0.7	7.9	13.3	19	24.4	28.9	27.2	21.4	8.9	-1	-9.5	11.33
Daily Min	-13.3	-12.2	-3.1	-0.2	6.3	12	16.5	12.4	6.4	0.9	-8.5	-17.4	-0.017
Precipitation (mm)													Total
Precipitation	1.2	6.4	35.2	17.8	45.6	70	30.2	26.9	0.7	80	21	7.5	343

3.2 Hydrogeology

The investigations of the hydrogeology of the area have identified the main aquifer as Odanah shale in the Darlingford and Manitou North area. Test holes show the presence of clay, till, clay till, shale and sand. The three aquifer types in this area include bedrock shale, sand and gravel in the drift, and sand and gravel in a bedrock channel. The whole area in Manitou North is underlain by Odanah shale (Pedersen, Arnie).

3.3 Hydrology

The Little Pembina River and the Deadhorse Creek run through the RM. Within the immediate area of the reservoir and WTP site, all lands amenable to agricultural use have been cultivated.

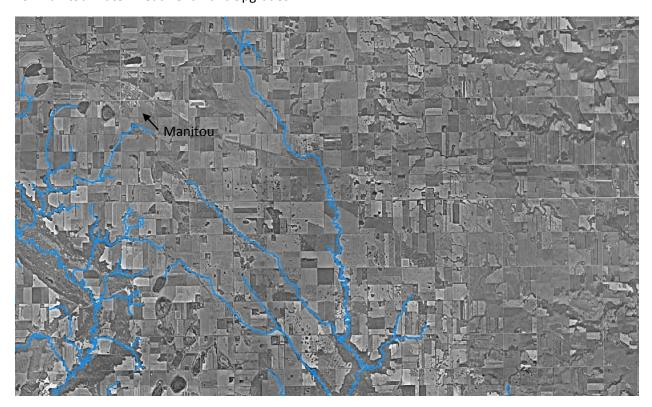


FIGURE 3.1 – HYDROLOGY FEATURES NEAR THE PROPOSED DEVELOPMENT

3.4 Fish and Fish Habitat

Potential fish habitat in the project area includes the Little Pembina River, the Deadhorse Creek and associated tributaries. A list of fish species found in the Little Pembina River and the Deadhorse Creek has been included in Appendix B.

3.5 Wildlife Habitat and Vegetation

The project area is located within the Prairie Ecoregion of the Southwest Manitoba Uplands and Aspen Parkland ecozones (Agriculture and Agri-Food Canada). The climate is continental, subhumid to semiarid with short hot summers, long cold winters, low levels of precipitation, and high evaporation. The Aspen Parkland is associated with groves of trembling aspen, balsam poplar, intermittent grasslands, and Black Chernozemic soils. The relatively high natural fertility and good moisture-holding capacity of the area's Chernozemic soils make them highly productive for agriculture. Characteristic mammals include mule deer, white tail deer, elk, coyote, pronghorn antelope, badger, white-tailed jack rabbit, Richardson's ground squirrel, and northern pocket gopher. Bird species include ferruginous hawk, Swainson's hawk, American avocet, and burrowing owl. Other birds include great blue heron, black-billed magpie, northern oriole, veery, and brown thrasher. (National Ecological Framework Report).

3.6 Socioeconomic

The project area is located within the Town of Manitou. The Town has an area of approximately 2.94 km² and a population of approximately 808 (2011 Census). The main economic base is agriculture.

3.7 Heritage Resources

Most project activities will occur in previously disturbed municipal and provincial right of ways. The proponent will work with Heritage Resources Branch to mitigate any concerns as required.

4.0 Potential Environmental Effects

An environmental effect includes any change that the project may cause to the environment. Environmental effects were identified from interactions between proposed project activities and environmental components. Mitigation measures and follow-up activities were identified for environmental effects determined to be adverse.

4.1 Air Quality

During construction, dust will be raised by construction equipment and there will be gaseous and particulate emissions from the construction equipment. Water spraying is an important, common and practical procedure that would be applied as required to alleviate potential dust problems. Emissions of gases and particulates would be minimized by keeping machinery in good working order. Any effects would be localized, temporary and insignificant. During operation of the development there will be no releases of pollutants to the air.

4.2 Soils

During construction, there is a risk of fuel or lubricant spills from heavy equipment and vehicle operation. The storage of fuel or lubricants within the area of the water supply will not be allowed. Therefore, the potential spills will be very small in size and standard construction spill clean-up procedures, including the removal of any impacted soil, will be used to prevent impact.

During operation, project activities are limited to regular monitoring and maintenance activities that have a negligible effect on soil disturbance and compaction because of low vehicle traffic and the use of established routes to access the wells and water treatment plant. Regular monitoring and maintenance activities will have a negligible effect on soil contamination since fuel trucks and other hazardous substances will not brought on-site on a regular basis. The potential adverse effect on soil quality is assessed to be minor.

4.3 Surface Water, Fish and Fish Habitat

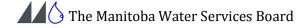
Minor and short term impacts on surface water may occur as a result of construction activity in road allowance ditches during runoff events. The impact on surface water would include sediment that may be eroded from excavation activities, minor engine leaks and potential fuel spills should runoff events occur during construction. Horizontal directional drilling will be conducted to install the pipeline at the drain and river outlets. This will eliminate excavation within the riparian zone and minimize impacts. There is potential for some loss of drilling mud to surface water. Impacts to fisheries and fish habitat are considered minor.

The Water Quality Management Section of Manitoba Conservation and Water Stewardship was contacted, and there is no water quality available for Mary Jane Creek or the Pembina River. However, raw water is taken from the Mary Jane Reservoir, which is upstream from the Mary Jane Creek where the membrane reject will be discharged. Raw Water Chemistry has been included in Appendix H.

Membrane concentrate consists mainly of hardness causing minerals such as calcium and magnesium. The projected concentrate water quality is summarized in Table 4.1 and the complete results are displayed in Appendix H. The annual estimated concentrate discharged to the 1st order drain is approximately 45,000 m³ (45 dam³). Membrane concentrate has been discharged to surface water bodies in other locations across Manitoba without having significant adverse effects to water quality. Concentrate discharged to the drain will cause slight increases in hardness to the surface water in the mixing zone at the point of discharge. The Town of Manitou will perform long term sampling of the drain water to verify water quality impacts.

Parameter	Unit	Projected Reject	Mary Jane Reservoir
Hardness	mg/L as CaCO3	1789.5	358
TDS	mg/L	3437.3	638
Sodium	mg/L	308.0	61.9
Sulphate	mg/L	1336.9	268
Fluoride	mg/L	0.8	0.31
Chloride	mg/L	295.3	20.8

Table 4.1 Water quality results



^{*2010} Raw Water Chemistry is reported as that is what reject projections were based on. 2012 Water Quality Results can be found in Appendix H.

Impacts to fisheries and fish habitat are considered minor.

No water level or inflow data was available for the drain that would be used for the disposal of reject water. The drain flows into the Mary Jane Creek which flows into the Pembina River. There is a hydrometric flow station (05OB001) located on the Pembina River near La Riviere, MB. Table 4.2 provides the monthly average flows from 1963-2011. As expected the flows are highest in April with an average flow of approximately 31,200 L/s and flows decrease in the fall and winter.

The operation of a RO membrane plant will result in minor impacts to the Pembina River as a result of concentrate being wasted during water production. The impacts are considered minor given the poor water quality of this drain and the low flow rate of the membrane concentrate. Based on the proposed design treatment capacity, the concentrate flow rate to the 1^{st} order drain is estimated as 25% of the average raw water demand (0.25 x 14 L/s) which equals 3.42 L/s.

Table 4.3 provides the impact of the RO membrane concentrate disposal on Pembina River during periods of low and high flow. The low and high flows are based on the monthly averages over a 48 year period as previously shown in Table 4.2. During high flow conditions, the impact of concentrate discharge is negligible. During low flow conditions there is a small increase in TDS, Sodium, Chloride and Potassium.

Table 4.2 Monthly Mean Discharge at Pembina River (m³/s)

Year	Jan	Feb	Mar	Apr	May	Jun	Jul	Aug	Sep	Oct	Nov	Dec	Mean
1963	-	1	0.717	3.22	3.83	3.88	2.1	2.98	1.6	0.686	0.346	0.036	-
1964	0	0	0	5.45	7.13	1.85	0.488	0.653	0.441	0.326	0.211	0.023	1.38
1965	0.002	0	0	8.7	15	10	3.2	1.45	1.67	1.84	1.17	0.603	3.65
1966	0.165	0	2.71	15.9	12.5	7.31	4.25	1.47	0.369	0.088	0.067	0.022	3.75
1967	0.047	0.081	0.438	7.88	11.1	4.61	0.954	0.286	0.119	0.075	0.092	0.032	2.15
1968	0	0	1.53	1.89	1.65	0.803	0.508	2.97	10.2	9.47	4	1.23	2.85
1969	0.282	0.334	0.68	89.1	37.8	11.9	6.72	3.6	2.35	1.47	1.12	0.532	12.9
1970	0.249	0.114	0.089	16.2	39.4	22.5	13.6	4.9	2.64	1.91	1.04	0.199	8.61
1971	0.021	0.014	0.015	30.8	27.5	9.32	7.75	6.48	3.38	2.01	1.13	0.558	7.44
1972	0.524	0.099	2.92	25.6	18.1	6.91	4.77	4.04	2.49	1.31	0.769	0.064	5.62
1973	0.003	0.002	0.515	1.9	1.18	0.797	1.42	1.47	1.24	1.33	0.88	0.611	0.951
1974	0.25	0.31	0.579	70.5	76.4	35.6	9.1	2.39	1.49	0.746	0.392	0.178	16.5
1975	0.11	0.016	0.024	4.92	33.1	13	4.97	1.74	0.93	0.668	0.348	0.186	5.04
1976	0.216	1.74	0.652	68	38.2	10.2	2.19	0.826	0.479	0.259	0.106	0.021	10.2
1977	0.013	0.013	0.037	0.158	0.925	0.303	0.046	0.007	0.221	0.085	0.033	0.022	0.156
2001	-	ı	0.524	39.8	32.2	10.5	3.76	2.07	0.877	0.44	-	-	-
2002	-	-	-	-	0.698	2.59	1.44	0.659	1.72	1.13	-	-	-
2003	-	-	0.581	2.41	2.25	0.939	0.391	0.316	0.225	0.123	-	-	-
2004	-	-	-	-	12.5	11.6	6.13	2.83	2.76	2.56	-	-	-
2005	-	-	1.22	35.4	21.1	14.8	63.6	26.7	9.18	4.53	-	-	-
2006	-	-	2.06	97.1	31.7	9.7	2.26	0.943	-	-	-	-	-
2007	-	-	-	13.4	7.52	7.15	10.7	6.41	2.22	1.03	-	-	-
2008	-	-	-	1.58	-	1.53	0.555	0.746	0.758	0.632	-	-	-
2009	-	-	1.38	89.6	36	13.5	6.45	2.93	1.24	0.923	-	-	-
2010	-	-	2.22	13.7	10.4	6.61	9.05	5.44	6.77	7.96	-	-	-
2011	-	-	3.07	106	69	60.7	32.5	13.6	4.9	1.91	-	-	-
Mean	0.135	0.194	0.998	31.2	21.9	10.7	7.65	3.77	2.41	1.74	0.78	0.287	5.8
Max	0.524	1.74	3.07	106	76.4	60.7	63.6	26.7	10.2	9.47	4	1.23	16.5
Min	0.000*	0.000*	0.000*	0.158	0.698	0.303	0.046	0.007	0.119	0.075	0.033	0.021	0.156

Table 4.3 Effects of Reject on River Quality

Parameter	Reject	Mary Jane Reservoir	Low Flow	High Flow
	(mg/L)	(mg/L)	(mg/L)	(mg/L)
Hardness	1789.5	358	393	358
TDS	3437.3	638	707	638
Sodium	308.0	61.90	68	62
Potassium	49.3	9.94	11	10
Sulphate	1336.9	268.00	294	268
Chloride	295.3	20.80	28	21
Fluoride	0.8	0.31	0	0

4.4 Water Quality

Raw water quality can be impacted by surface activities. Mitigation measures are necessary to protect water quality during construction activities. The proposed activities are unlikely to result in adverse changes to water quality.

4.5 Groundwater Levels

Since the water source is surface water, no groundwater monitoring is required.

4.6 Vegetation

Construction will occur primarily within municipal right of ways that are previously disturbed, regularly managed and comprised primarily of grasses. As the areas are already disturbed, they are unlikely to contain rare plant species. The amount of vegetation disturbance is expected to be minimal.

During operation, monitoring and maintenance activities including access to the well sites will be restricted to designated and previously disturbed areas. Potential effects to vegetation are considered to be negligible.

4.7 Wildlife Habitat and Vegetation

The construction and operation activities associated with this project will be limited to areas already developed for urban or agricultural uses. The potential adverse effects of wildlife habitat loss were assessed to be negligible to minor.

4.8 Noise and Vibration

During the construction phase of the project, there will be several sources of sound emissions including equipment used for construction. The types of noises heard due to construction are dominated by equipment engines. However, miscellaneous short term impact noises (ie: dump truck gates, back hoe buckets) are often heard. The noise will be in addition to regular community and highway activities, and the effects are considered minor.

Scheduling of various site activities can minimize the impact of noise. This would include scheduling construction for day-time hours to avoid sleep disturbance and the disruption of evening domestic activities. All equipment used on site will be fitted with appropriate mufflers and will be maintained in good working order to minimize noise levels.

4.9 Employment/Economy

Socio-economic implications are not expected as a result of environmental impacts as impacts are considered minor and short-term. Some economic implications may exist for the Town due to the costs of developing the water system, however, the Town will have a sustainable potable water supply to meet future demands. There may be some local economic benefit during construction.

The proposed project will address the issue of poor water quality and an aging WTP. The potential effects of the project on employment and the economy were assessed to be positive.

4.10 Human Health and Well Being

The potential adverse effects of the project on human health are assessed to be negligible to minor. Short term temporary increases in noise and dust emissions will occur during construction that are considered to be minor effects. During operation, there will be a minor increase in vehicular traffic associated with monitoring and maintenance activities. The potential effects are considered minor.

The project will result in the construction of a water treatment plant designed and operated to produce a treated water supply to meet current water quality standards. The effects of this on human health and well being are considered positive.

4.11 Climate Change

There are no predicted impacts to climate as a result of the project activities.

5.0 Environmental Management Measures

Environmental management practices proposed to prevent or mitigate environmental effects that were determined to be adverse are identified and described below.

5.1 Air Quality

Emissions resulting from construction and transportation equipment may be mitigated by the utilization of well maintained and operating vehicles while reducing unnecessary vehicle idling.

The impact of dust may be mitigated by the use of an approved dust suppressant, limiting construction during high wind periods, and re-establishment of vegetation as soon as possible.

5.2 Soils

Mitigation to potential impacts to soil by contamination from petroleum products include preparation of an emergency response plan for potential spills, use of spill clean-up equipment and materials, using properly maintained equipment, and using appropriate fuelling equipment.

Re-establishment of vegetation as soon as possible after disturbance will limit loss of soil due to wind or water erosion. Backfilling with soil stockpiles as soon as possible and minimizing the amount of soil disturbance can be implemented.

5.3 Surface Water

Mitigation of surface water issues may be achieved by limiting open cut trenching to within 30 m ahead or behind the pipe laying, redirecting surface water runoff, pumping accumulated water to adjacent ditches and providing erosion control practices as required.

Petroleum leaks or spills will be mitigated by use of properly maintained equipment, use of spill clean-up equipment and materials, and use of appropriate fuelling equipment. A prepared emergency response plan can be implemented in the event of a significant spill. In the event of a reportable spill, Manitoba Conservation and Water Stewardship will be notified through the emergency response line and appropriate measures will be taken according to Manitoba Conservation and Water Stewardship requirements.

A 100 m setback to watercourses will be maintained for fuelling activities. Horizontal directional drilling will be implemented at watercourse crossings. Vehicles will avoid entering the riparian zones. Re-establishment of vegetation will occur as soon as possible on areas of disturbed soil.

Chlorinated water used to disinfect pipelines will be de-chlorinated and not released to surface waters.

5.4 Groundwater

Mitigation of potential groundwater impacts from petroleum products can be mitigated as described in Section 5.3.

5.5 Vegetation and Wildlife

Re-establishment of vegetation will occur as soon as possible on disturbed areas. Impacts to wildlife habitat can be limited by minimizing the area of construction, soil disturbance and vegetation disturbance. Other impacts resulting from dust or smoke will be minimized as previously indicated. Noise disturbance will be limited by use of muffling vehicles and equipment, limiting idling and limiting the construction area.

5.6 Fisheries

Fisheries impacts will be minimized by implementing practices to reduce soil and contaminate runoff as previously mentioned in Sections 5.3 and 5.5. In addition, horizontal directional drilling will occur under all watercourses containing water. The required excavation needed to introduce the drilling equipment will be maintained outside watercourse riparian zones.

5.7 Noise and Vibration

Limiting any noise-creating activities, including regular maintenance and monitoring activities to normal working hours, and limiting unnecessary long-term idling can mitigate any potential increased noise and vibration effects.

5.8 Water Conservation

Water conservation measures include metering and pricing of water. Water conservation information in water bill mailings can be implemented. Leak detection will consist of reconciling on a quarterly basis the volume of water pumped and charged to ratepayers. Since these services are metered, abnormalities can be identified and rectified.

5.9 Socio-Economic Implications

There are no known negative environmental socio-economic impacts that need mitigation. Since the proposed development would provide a reliable healthy drinking water supply, it would be expected to enhance quality of life and economic viability for the Municipality. The proposed project may provide some economic benefits to the area for local businesses and employment opportunities during construction phase.

6.0 References

<u>Agriculture and Agri-Food Canada.</u> A National Ecological Framework for Canada 13 June 2012 http://sis.agr.gc.ca/cansis/nsdb/ecostrat/index.html

<u>Environment Canada.</u> Historical Weather, Climate Normals and Averages, Morden Manitoba. 26 July 2013. http://climate.weather.gc.ca/climateData/dailydata_e.html?StationID=29593

<u>Environment Canada.</u> Real Rime Hydrometric Data. Pembina River Near La Riviere, MB. 30 July 2013. http://www.wateroffice.ec.gc.ca/graph/graph_e.html?stn=050B001>

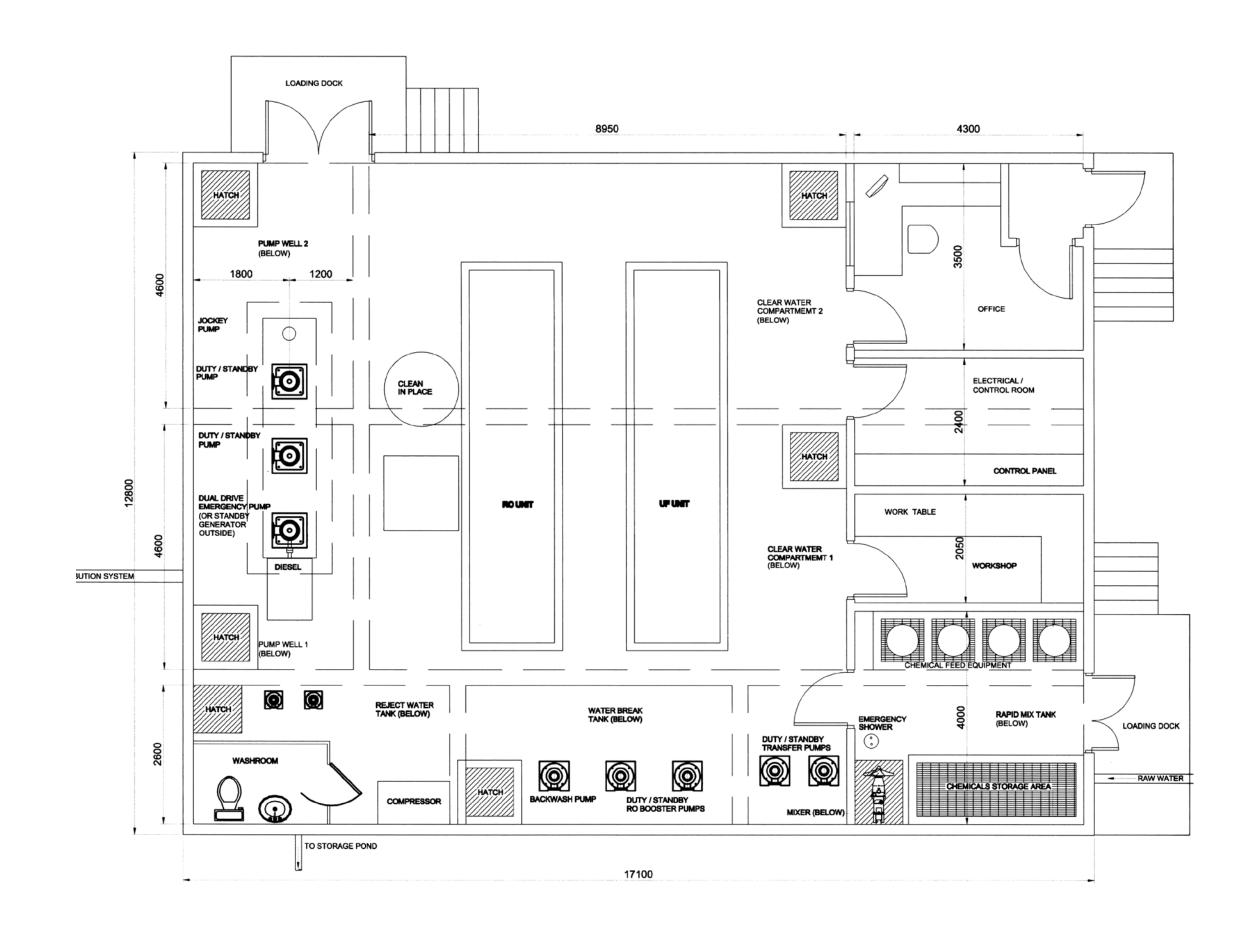
Pedersen, Arnie, P.Eng. RM of Pembina Test Drilling Report. Manitoba Water Services Board files, 2005.

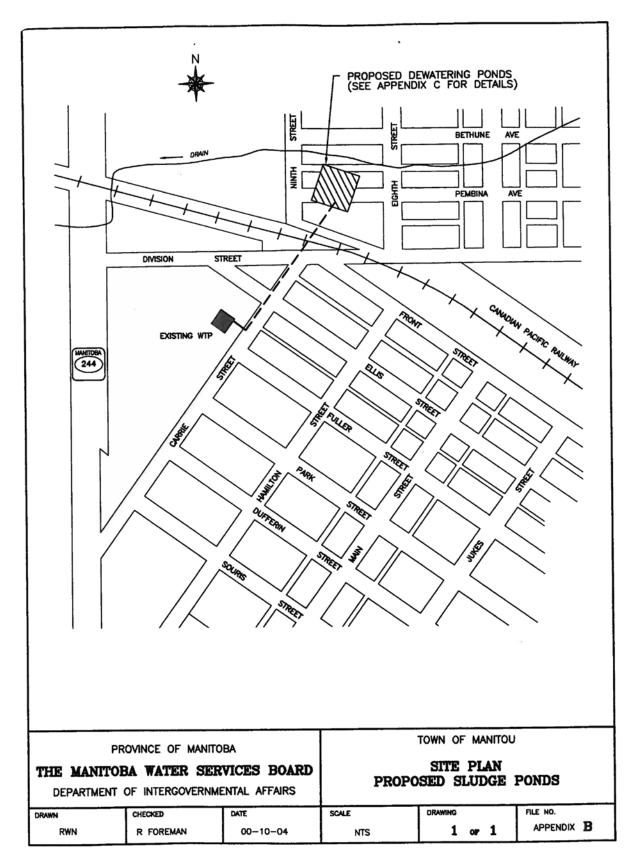
Appendix A

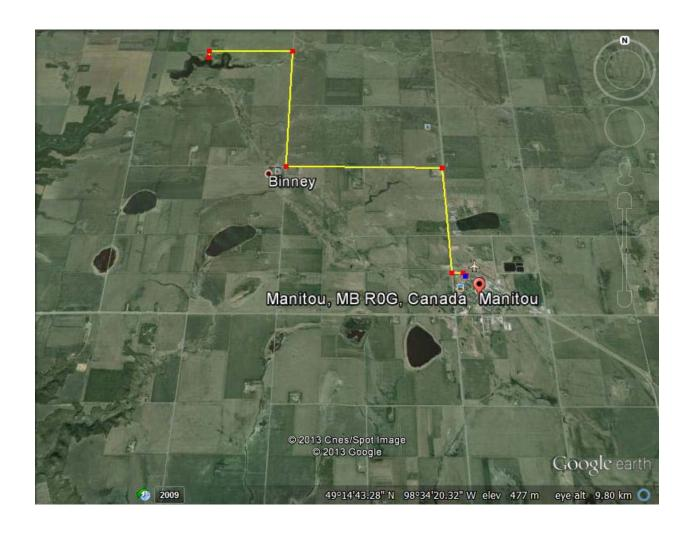
Preliminary Floor Plan

Existing Sludge Ponds Site Plan

Preliminary Raw Water Pipeline Route

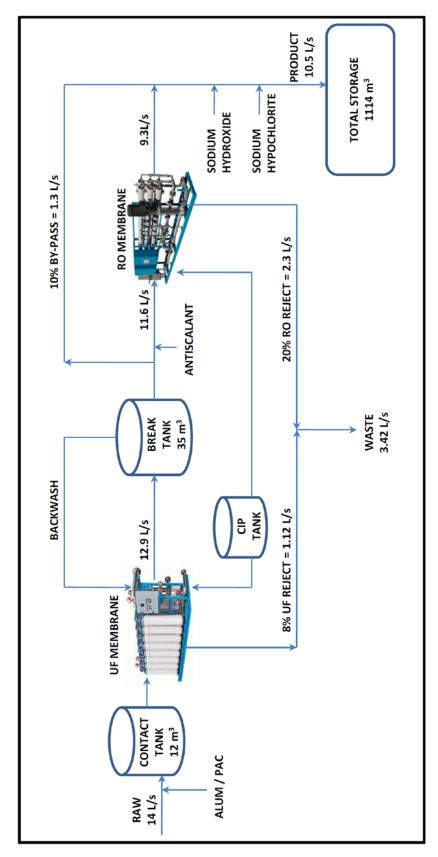






Appendix B

Membrane Flow Diagram



Manitou Proposed Treatment Process - Flow Schematic

Appendix C

Fish Species in the Little Pembina River and Deadhorse Creek

Waterbody: Deadhorse Creek

 Provincial Waterbody Id #
 Watershed
 Region
 District
 Map Sheet
 Latitude:
 49
 14
 42

 2574.00
 5OCC
 Central
 Morris
 62H03
 Longitude:
 97
 22
 50

BIOLOGY

13-05-09

BLACK CRAPPIE Pomoxis nigromaculatus	Unknown
BLACKNOSE DACE Rhinichthys atratulus	Unknown
BROOK STICKLEBACK Culaea inconstans	Common
CREEK CHUB Semotilus atromaculatus	Common
FATHEAD MINNOW Pimephales promelas	Common
LAKE CHUB Couesius plumbeus	Common
	Common
Couesius plumbeus NORTHERN PIKE	
Couesius plumbeus NORTHERN PIKE Esox lucius SILVER REDHORSE	Unknown

Creel

Year	Species	Catch/Unit Effort*

*Catch/Unit Effort = Catch/Hour

29

Waterbody: Little Pembina River

Provincial Waterbody Id # Watershed Region District Map Sheet Latitude: 49 5 1 2242.00 SOBA Western Manitou 62G01 Longitude: 98 22 36

BIOLOGY

BLACKNOSE DACE Rhinichthys atratulus	Common
BROOK STICKLEBACK Culaea inconstans	Common
CENTRAL MUDMINNOW Umbra limi	Unknown
COMMON SHINER Notropis cornutus	Unknown
CREEK CHUB Semotilus atromaculatus	Common
FATHEAD MINNOW Pimephales promelas	Common
NORTHERN PIKE Esox lucius	Unknown
PEARL DACE Semotilus margarita	Unknown
WHITE SUCKER Catostomus commersoni	Unknown

Creel

Year	Species	Catch/Unit Effort*

*Catch/Unit Effort = Catch/Hour

Water Chemistry

Code	Samples	Low	High	Average	MSWQO LO	MSWQO HI	CWQG LO	CWQG HI
Sample Dates: 2004-06-04								
<u>Inorganic</u>								
Dissolved Oxygen	1			6.7200			5.000 mg/L	9.500 mg/L
Ph (Ph Units)	1			7.5500	6.500 unit	9.000 unit	6.500 unit	9.000 unit
<u>Physical</u>								
Conductivity (mho/cm)	1			613.0000				
Tempurature (C)	1			17.1000				
urbidity (NTU Or JTU)	1			0.0000				
Sample Dates: 2003-06-05								
Inorganic								
Dissolved Oxygen	1			6.1600			5.000 mg/L	9.500 mg/L
Ph (Ph Units)	1			8.1300	6.500 unit	9.000 unit	6.500 unit	9.000 unit
<u>Physical</u>								
empurature (C)	1			16.8000				
urbidity (NTU Or JTU)	1			3.9100				
MSWQO = Manitoba CWQG = Canadian V			s					

Appendix D

Water Rights Licence

MG-14853 (English)

Licence to Use Water for Municipal Purposes



200 Saulteaux Cresc. Winnipeg, Manitoba R3J 3W3

Project: Manitou, The Town of

Issued in accordance with the provisions of The Water Rights Act and regulations made thereunder. Licence No.: **2009-085** (Original Lic. No.: 64-008) U.T.M.: Zone 14 527698 E 5459913 N

Know all men by these presents that in consideration of and subject to the provisos, conditions and restrictions hereinafter contained, the Minister of Water Stewardship for the Province of Manitoba does by these presents give full right and liberty, leave and licence to The Town of Manitoba of the Rural Municipality of Pembina in the Province of Manitoba (hereinafter called "the LICENSEE") to divert and impound water in the Mary Jane Reservoir for municipal purposes by means of a pumping installation and any other appurtenances (hereinafter called "the WORKS"), the WORKS to be placed on the following described lands:

the Northeast Quarter of Section 9, in Township 4 and Range 9, West of the Principal Meridian in

and more particularly shown on a plan file in the office of the Executive Director, Regulatory and Operational Services Division, a copy of which is hereto attached and marked Exhibit "A".

This licence is issued upon the express condition that it shall be subject to the provisions of The Water Rights Act and Regulations and all amendments thereto and, without limiting the generality of the aforesaid, to the following terms and conditions, namely:

- The water shall be used solely for municipal purposes.
- 2. The WORKS shall be operated in accordance with the terms herein contained.
- a) The maximum rate at which water may be diverted pursuant hereto shall not exceed
 cubic feet per second
 - b) The total quantity of water diverted in any one year shall not exceed 117.18 cubic decametres (95.00 acre feet)
- 4. The LICENSEE does hereby remise, release and forever discharge Her Majesty the Queen in Right of the Province of Manitoba, of and from all manner of action, causes of action, claims and demands whatsoever which against Her Majesty the LICENSEE ever had, now has or may hereafter have, resulting from the use of water for municipal purposes.
- 5. In the event that the rights of others are infringed upon and/or damage to the property of others is sustained as a result of the operation or maintenance of the WORKS and the rights herein granted, the LICENSEE shall be solely responsible and shall save harmless and fully indemnify Her Majesty the Queen in Right of the Province of Manitoba, from and against any liability to which Her Majesty may become liable by virtue of the issue of this Licence and anything done pursuant hereto.
- This Licence is not assignable or transferable by the LICENSEE and when no longer required by the LICENSEE this Licence shall be returned to the Executive Director, Regulatory and Operational Services Division, for cancellation on behalf of the Minister
- 7. Upon the execution of this Licence the LICENSEE hereby grants the Minister or the Minister's agents the right of ingress and egress to and from the lands on which the WORKS are located for the purpose of inspection of the WORKS and the LICENSEE shall at all times comply with such directions and/or orders that may be given by the Minister or the Minister's agents in writing from time to time with regard to the operation and maintenance of the WORKS.
- This Licence may be amended, suspended or cancelled by the Minister in accordance with The Water Rights Act by letter
 addressed to the LICENSEE at Box 280, Manitou, MB, ROG 1G0, Canada and thereafter this Licence shall be
 determined to be at an end.
- Notwithstanding anything preceding in this Licence, the LICENSEE must have legal control, by ownership or by rental, lease, or other agreement, of the lands on which the WORKS shall be placed and the water shall be used.
- 10. The term of this Licence shall be twenty (20) years and this Licence shall become effective only on the date of execution hereof by a person so authorized in the Department of Water Stewardship. The LICENSEE may apply for renewal of this Licence not more than 365 days and not less than 90 days prior to the expiry date.
- 11. This Licence expires automatically upon the loss of the legal control of any of the lands on which the WORKS are located or on which water is used, unless the Licence is transferred or amended by the Minister upon application for Licence transfer or amendment
- 12. The LICENSEE shall keep records of daily and annual water use and shall provide a copy of such records to the Executive Director, Regulatory and Operational Services Division, not later than February 1st of the following year.
- 13. The LICENSEE shall install and maintain, on the pumping WORKS, a water measuring device acceptable to the Executive Director, Regulatory and Operational Services Division, that will accurately measure the instantaneous water flow and the accumulated annual volume of water diverted from the water source.



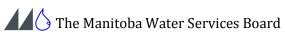
- 14. The LICENSEE shall comply with all instructions and specifications that may be issued by Fisheries and Oceans Canada under the fish habitat protection provisions of Canada's Fisheries and Oceans Act concerning the construction, maintenance, and operation of the WORKS.
- 15. The LICENSEE shall hold and maintain all other regulatory approvals that may be required and shall comply with all other regulatory requirements for the construction, operation, or maintenance of the WORKS or to divert or use water as provided by this Licence.

In witness whereof I the undersigned hereby agree to accept the aforesaid Licence on the terms and conditions set forth

the	erein and hereby set my hand and seal this	da	ay of	A.D. 20	
	GNED, SEALED AND DELIVERED the presence of				
		}		(\$	Seal
Wi	tness		Licensee		
Ca	inada, PROVINCE OF MANITOBA To Wit:				
Ι,			of the		
of.			in the Province of Manitol	oa, MAKE OATH AND SAY:	
1.	That I was personally present and did see the within named party, execute the within Instrument.				,
2.	That I know the saidand am satisfied that he/she is of the full age of eighteer				
3.	That the said Instrument was executed at aforesaid and that I am subscribing witness thereto.				
SV	VORN BEFORE me at the				
in t	the Province of Manitoba this	day of .		A.D. 20	
		}			
	COMMISSIONER FOR OATHS and for the Province of Manitoba	•	Witness		
Му	/ Commission expires				
Iss	sued at the City of Winnipeg, in the Province of Manitoba,	this	day of	A.D. 20	

Licence No.2009-085 Page 2 of 2

The Honourable the Minister of Conservation and Water Stewardship



Appendix E

MWSB Guidelines for Watercourse Crossings

WATERCOURSE CROSSINGS

Mitigation Measure

- 1. All watercourse crossings will be directionally drilled.
- 2. A minimum undisturbed buffer zone of 15 metre will be maintained between directional drill entry/exit areas and banks of watercourse.
- 3. Heavy equipment (caterpillars, tractors) shall not be allowed within the buffer zone.
- 4. Enforce measures regarding fuelling or servicing equipment within 100 metre of watercourse.
- 5. Waste drill mud and cuttings will be prevented from entering surface water.
- 6. Should erosion control measures be implemented, post construction monitoring shall be conducted to ensure effectiveness.
- 7. Further erosion control measures will be implemented as necessary.

Reclamation

- 1. Restore all disturbed areas to original contours.
- 2. Install erosion control measures, if warranted, and maintain until vegetation becomes established.


Pressure Loss/Fluid Loss Response

To avoid or minimize the potential for drilling fluids and drill cuttings from entering watercourses because of a frac-out, the following monitoring and response plan will be followed:

- 1. A record of drilling progress will be maintained to always know the location of the drill head relative to the point of entry.
- 2. A record of drilling component usage (type and quantity) will be maintained throughout each drilling operation.
- 3. A record of drilling fluid volume used and returned will be maintained to detect any significant fluid losses. Drilling fluid pump pressure will be continuously monitored. Abnormal loss of returned fluids or loss of fluid pressure that may be indicative of a frac-out will be reported immediately to MWSB/PFRA construction field supervisor.
- 4. At watercourse crossings where water clarity permits, a view of the stream bottom, an observer will continuously check for signs of mud escapement to the watercourse.

Loss of Fluid and Frac-out Response Plan

1. If an abnormal loss of fluid, drop in pressure or visible plume is observed indicating a frac-out or possible frac-out, drilling is to stop immediately.



- 2. The contractor will notify the MWSB/PFRA construction field supervisor of the frac-out condition or potential condition and decide on the appropriate action as follows:
 - a) Assign a person to visually monitor for the presence of muddy plume.
 - b) Make adjustments to the mud mixture; add lost circulation material (LCM) to the drilling fluid in an attempt to prevent further loss of fluid to the ground formation and/or watercourse.
 - c) Where conditions warrant and permit (i.e., shallow depth, clear water, low water velocity, potentially sensitive habitat) and where a frac-out has been visually detected, attempt to isolate the fluid release using a large diameter short piece of culvert.
 - d) Under circumstances where a frac-out has occurred, and where conditions do not permit containment and the prevention of drilling fluids release to the watercourse, attempts to plug the fracture by pumping LCM are not to continue for more than 10 minutes of pumping time.
 - e) If the frac-out is not contained within this time, MWSB/PFRA construction supervisor will halt any further attempts until a course of action (either abandon directional drilling or further consultation with MWSB engineers) is decided upon.

Appendix F

Certificate of Title for Sludge Ponds

DATE: 1999/10/07 TIME: 09:22

MANITOBA

TITLE NO:

1678536 PAGE:

PORT

DUPLICATE TITLE

STATUS OF TITLE...... ACCEPTED ORIGINATING OFFICE...... MORDEN REGISTERING OFFICE..... MORDEN

PRODUCED FOR: SELBY & JONES

BY: G.LILLIE

REGISTRATION DATE....... 1999/10/04 COMPLETION DATE...... 1999/10/06

LTO BOX NO:

CONSOLIDATION............ NO

LEGAL DESCRIPTION:

VILLAGE OF MANITOU

IS REGISTERED OWNER SUBJECT TO SUCH ENTRIES RECORDED HEREON IN THE FOLLOWING DESCRIBED LAND:

PARCEL I

LOTS 1 TO 38 BLOCK 68 PLAN 25 MLTO

IN SECTION 30-3-8 WPM

LOTS 1 TO 24 BLOCK 73 PLAN 25 MLTO

IN SECTION 30-3-8 WPM

CHARGES:

NO CHARGES EXIST ON THIS TITLE

ADDRESS(ES) FOR SERVICE: EFFECT NAME AND ADDRESS

POSTAL CODE FIRM NUMBER

ACTIVE

MANITOU, VILLAGE BOX 280 MANITOU MB

ROG 1GO

1018

ORIGINATING INSTRUMENT(S): REGISTRATION NUMBER TYPE REG. DATE CONSIDERATION SWORN VALUE

1023778 MOR

7000.00

7000.00

1023778 MOR T 1999/10/04
PRESENTED BY: SELBY & JONES
FROM: GARRY LEE GEORGE KESTIRKE

TO: VILLAGE OF MANITOU

FROM TITLE NUMBER(S):

1550912 MOR ALL

DUPLICATE PRODUCED FOR..... SELBY & JONES ADDRESS...... BOX 279

MANITOU MB

POSTAL CODE..... ROG 1GO

ON 1999/10/07

ACCEPTED THIS 4TH DAY OF OCTOBER, 1999 BY E.ELIAS FOR THE DISTRICT REGISTRAR OF THE LAND TITLES DISTRICT OF MORDEN.

DUPLICATE TITLE NUMBER 1678536 PRODUCED FROM THE LAND TITLES DATA STORAGE SYSTEM ON 1999/10/07

FOR THE DISTRICT REGISTRAR



Appendix G

Projected Reject Quality

ROSA Detailed Report Page 1 of 3

Reverse Osmosis System Analysis for FILMTECTM Membranes ROSA 8.0.3 ConfigDB U412142_201 Project: Manitou Case: 1 Don Burgess, DWG Process Supply Ltd. 7/25/2013

Project Information:

Case-specific:

System Details

Feed Flow to Stage 1	229.83 gpm	Pass 1 Permeate Flow	183.86 gpm	Osmotic Pressure:	
Raw Water Flow to System	229.83 gpm	Pass 1 Recovery	80.00 %	Feed	5.26 psig
Feed Pressure	257.32 psig	Feed Temperature	6.0 C	Concentrate	24.81 psig
Flow Factor	0.85	Feed TDS	622.47 mg/l	Average	15.03 psig
Chem. Dose (100% H2SO4)	0.00 mg/l	Number of Elements	36	Average NDP	209.19 psig
Total Active Area	14400.00 ft ²	Average Pass 1 Flux	18.39 gfd	Power	32.16 kW
Water Classification: Well Wa	ater SDI < 3			Specific Energy	2.92 kWh/kgal
Stage Element #PV #Ele	Feed Feed Flow Press (gpm) (psig)	Recirc Conc Flow Flow (gpm) (gpm)	Conc Perm Press Flow (psig) (gpm)	Avg Perm Flux Press (gfd) (psig)	Boost Perm Press TDS (psig) (mg/l)
1 LE-400 4 6	229.83 252.32	0.00 99.08	215.46 130.74	19.61 0.00	0.00 2.34
2 LE-400 2 6	99.08 210.46	0.00 45.97	179.93 53.11	15.93 0.00	0.00 5.77

	Pass Streams (mg/l as Ion)									
N	T d	, ,		Concentrate		Permeate				
Name	Feed	Adjusted Feed	Stage 1	Stage 2	Stage 1	Stage 2	Total			
NH4++NH3	0.00	0.00	0.00	0.00	0.00	0.00	0.00			
K	9.94	9.94	23.00	49.45	0.04	0.11	0.06			
Na	61.90	61.90	143.24	307.96	0.26	0.69	0.38			
Mg	33.50	33.50	77.60	167.00	0.08	0.22	0.12			
Ca	88.30	88.30	204.54	440.22	0.21	0.56	0.31			
Sr	0.43	0.43	0.99	2.12	0.00	0.00	0.00			
Ba	0.05	0.05	0.11	0.24	0.00	0.00	0.00			
CO3	2.89	2.89	8.84	23.10	0.00	0.00	0.00			
HCO3	167.00	167.00	382.28	813.64	1.00	2.28	1.37			
NO3	0.00	0.00	0.00	0.00	0.00	0.00	0.00			
Cl	20.80	257.68	596.90	1284.77	0.60	1.60	0.88			
F	0.31	0.31	0.72	1.54	0.00	0.00	0.00			
SO4	0.00	0.00	0.00	0.00	0.00	0.00	0.00			
SiO2	0.00	0.00	0.00	0.00	0.00	0.00	0.00			
Boron	0.07	0.07	0.14	0.24	0.03	0.05	0.03			
CO2	0.89	0.86	1.87	3.97	1.01	2.30	1.38			
TDS	385.60	622.47	1439.05	3091.45	2.34	5.77	3.33			
pН	8.54	8.54	8.51	8.46	6.38	6.37	6.37			

^{*}Permeate Flux reported by ROSA is calculated based on ACTIVE membrane area. DISCLAIMER: NO WARRANTY, EXPRESSED OR IMPLIED, AND NO WARRANTY OF MERCHANTABILITY OR FITNESS FOR A PARTICULAR PURPOSE, IS GIVEN. Neither FilmTec Corporation nor The Dow Chemical Company assume any obligation or liability for results obtained or damages incurred from the application of this information. Because use conditions and applicable laws may differ from one location to another and may change with time, customer is responsible for determining whether products are appropriate for customer's use. FilmTec Corporation and The Dow Chemical Company assume no liability, if, as a result of customer's use of the ROSA. membrane design software, the customer should be sued for alleged infringement of any patent not owned or controlled by the FilmTec Corporation nor The Dow Chemical Company.

 $file://Z:\Projection\ Software\Rosa\MyProjects\Manitou01Detail.html$

7/25/2013



ROSA Detailed Report Page 2 of 3

Reverse Osmosis System Analysis for FILMTECTM Membranes Project: Manitou Don Burgess, DWG Process Supply Ltd.

ROSA 8.0.3 ConfigDB U412142 201 Case: 1 7/25/2013

Design Warnings

-None-

Solubility Warnings

Langelier Saturation Index > 0 Stiff & Davis Stability Index > 0 CaF2 (% Saturation) > 100%

Antiscalants may be required. Consult your antiscalant manufacturer for dosing and maximum allowable system recovery.

Stage Details

Stage 1 Element	Recovery	Perm Flow (gpm)	Perm TDS (mg/l)	Feed Flow (gpm)	Feed TDS (mg/l)	Feed Press (psig)
1	0.10	5.84	1.60	57.46	622.47	252.32
2	0.11	5.65	1.81	51.62	692.59	243.16
3	0.12	5.48	2.08	45.97	777.36	235.34
4	0.13	5.35	2.41	40.48	882.23	228.75
5	0.15	5.23	2.85	35.14	1015.89	223.30
6	0.17	5.14	3.45	29.91	1192.84	218.90
Stage 2 Element	Recovery	Perm Flow (gpm)	Perm TDS (mg/l)	Feed Flow (gpm)	Feed TDS (mg/l)	Feed Press (psig)
Stage 2 Element	Recovery 0.10					
Stage 2 Element 1 2		(gpm)	(mg/l)	(gpm)	(mg/l)	(psig)
1	0.10	(gpm) 4.93	(mg/l) 3.82	(gpm) 49.54	(mg/l) 1439.05	(psig) 210.46
1 2	0.10 0.11	(gpm) 4.93 4.73	(mg/l) 3.82 4.40	(gpm) 49.54 44.61	(mg/l) 1439.05 1597.56	(psig) 210.46 203.02
1 2 3	0.10 0.11 0.11	(gpm) 4.93 4.73 4.53	(mg/l) 3.82 4.40 5.12	(gpm) 49.54 44.61 39.88	(mg/l) 1439.05 1597.56 1786.28	(psig) 210.46 203.02 196.64

Permeate Flux reported by ROSA is calculated based on ACTIVE membrane area. DISCLAIMER: NO WARRANTY, EXPRESSED OR IMPLIED, AND NO WARRANTY OF MERCHANTABILITY OR FITNESS FOR A PARTICULAR PURPOSE, IS GIVEN. Neither FilmTec Corporation nor The Dow Chemical Company assume any obligation or liability for results obtained or damages incurred from the application of this information. Because use conditions and applicable laws may differ from one location to another and may change with time, customer is responsible for determining whether products are appropriate for customer's use. FilmTec Corporation and The Dow Chemical Company assume no liability, if, as a result of customer's use of the ROSA membrane design software, the customer should be sued for alleged infringement of any patent not owned or controlled by the FilmTec Corporation nor The Dow Chemical Company.

file://Z:\Projection Software\Rosa\MyProjects\Manitou01Detail.html

7/25/2013



ROSA Detailed Report Page 3 of 3

Scaling Calculations

	Raw Water	Adjusted Feed	Concentrate
pH	8.54	8.54	8.46
Langelier Saturation Index	0.70	0.70	1.92
Stiff & Davis Stability Index	1.36	1.36	1.91
Ionic Strength (Molal)	0.01	0.01	0.07
TDS (mg/l)	385.60	622.47	3091.45
HCO3	167.00	167.00	813.64
CO2	0.89	0.89	3.97
CO3	2.89	2.89	23.10
CaSO4 (% Saturation)	0.00	0.00	0.00
BaSO4 (% Saturation)	0.00	0.00	0.00
SrSO4 (% Saturation)	0.00	0.00	0.00
CaF2 (% Saturation)	1.13	1.13	138.86
SiO2 (% Saturation)	0.00	0.00	0.00
Mg(OH)2 (% Saturation)	0.14	0.14	0.48

To balance: 236.88 mg/l Cl added to feed.



Appendix H

Water Quality Results



Office of Drinking Water ATTN: JARED MCNABB 25 Tupper Street N Portage la Prairie MB R1N 3K1 Date Received: 27-JUL-12

Report Date: 18-AUG-12 14:40 (MT)

Version: FINAL

Client Phone: 204-239-3880

Certificate of Analysis

Lab Work Order #: L1185156
Project P.O. #: 15990

Job Reference: MANITOU - PWS 131.00

C of C Numbers: Legal Site Desc:

Q Xiii

Gail Hill Account Manager

[This report shall not be reproduced except in full without the written authority of the Laboratory.]

ADDRESS: 1329 Niakwa Road East, Unit 12, Winnipeg, MB R2J 3T4 Canada | Phone: +1 204 255 9720 | Fax: +1 204 255 9721

ALS CANADA LTD | Part of the ALS Group | A Campbell Brothers Limited Company

Environmental 🔈

www.alsglobal.com

RIGHT SOLUTIONS RIGHT PARTNER



L1185156 CONTD.... PAGE 2 of 8 18-AUG-12 14:40 (MT)

Physical Tests (WATER)

			ALS ID	L1185156-1	L1185156-2
		Sampl	led Date	26-JUL-12	26-JUL-12
			ed Time	11:00	11:15
		Sa	mple ID	MANITOU 1 -	MANITOU 2 -
Analyte	Unit l	Guide _imit #1 l	Guide Limit #2	RAW	TREATED
Colour, True	CU	15	-	30.1	<5.0
Conductivity	umhos/cm	-	-	1030	1130
Langelier Index (4 C)	No Unit	-	-	0.91	0.20
Langelier Index (60 C)	No Unit	-	-	1.7	0.96
pH	pH units	6.5-8.5	-	8.21	8.02
Total Dissolved Solids	mg/L	500		865	825
Transmittance, UV (254 nm)	% T	-	-	37.9	74.9
Turbidity	NTU	-	-	4.24	0.41

Federal Guidelines for Canadian Drinking Water Quality (JAN, 2011) #1: GCDWQ - Aesthetic Objective

#2: GCDWQ - Maximum Acceptable Concentrations (MACs)

Anions and Nutrients (WATER)

			ALS ID	L1185156-1	L1185156-2
		Sampled Date		26-JUL-12	26-JUL-12
			ed Time	11:00	11:15
			mple ID	MANITOU 1 - RAW	MANITOU 2 - TREATED
		Guide Limit #1 [Guide	KAW	IREATED
Analyte	Unit	Lilling #1 [_IIIIII #2		
Alkalinity, Total (as CaCO3)	mg/L		-	247	163
Ammonia, Total (as N)	mg/L		-	1.05 DLA	0.021
Bicarbonate (HCO3)	mg/L		-	302	199
Bromide (Br)	mg/L	-	-	<0.10	<0.10
Carbonate (CO3)	mg/L		-	<12	<12
Chloride	mg/L	250	-	17.2	38.2
Fluoride	mg/L	-	1.5	0.260	0.706
Hydroxide (OH)	mg/L	-	-	<6.8	<6.8
lodide (I)	mg/L	-	-	<2.0	<2.0
Nitrate and Nitrite as N	mg/L	-	10	0.0298	0.0394
Nitrate-N	mg/L		10	0.0138	0.0394
Nitrite-N	mg/L	-	1	0.0160	<0.0010
Total Kjeldahl Nitrogen	mg/L	-	-	2.75	0.62
Total Nitrogen	mg/L	-	-	2.78	0.66
Sulfate	mg/L	500	-	365	354
Anion Sum	me/L	-	-	13.0	11.7
Cation Sum	me/L	-	-	13.0	12.5
Cation - Anion Balance	%			0.0	3.0

Federal Guidelines for Canadian Drinking Water Quality (JAN, 2011)

#1: GCDWQ - Aesthetic Objective

#2: GCDWQ - Maximum Acceptable Concentrations (MACs)

Detection Limit for result exceeds Guide Limit. Assessment against Guide Limit cannot be made.

Analytical result for this parameter exceeds Guide Limit listed on this report.

* Please refer to the Reference Information section for an explanation of any qualifiers noted.



L1185156 CONTD.... PAGE 3 of 8 18-AUG-12 14:40 (MT)

Organic / Inorganic Carbon (WATER)

		Samr	ALS ID	L1185156-1 26-JUL-12	L1185156-2 26-JUL-12
		Samp	led Time	11:00	11:15
Analyte	Unit	Guide Limit #1	Guide	MANITOU 1 - RAW	MANITOU 2 - TREATED
Dissolved Organic Carbon	mg/L	-	-	15.0	8.9
Total Inorganic Carbon	mg/L	-	-	58.0	38.9
Total Organic Carbon	mg/L		-	15.7	9.4

Federal Guidelines for Canadian Drinking Water Quality (JAN, 2011)

#1: GCDWQ - Aesthetic Objective

#2: GCDWQ - Maximum Acceptable Concentrations (MACs)

Detection Limit for result exceeds Guide Limit. Assessment against Guide Limit cannot be made.

Analytical result for this parameter exceeds Guide Limit listed on this report.

* Please refer to the Reference Information section for an explanation of any qualifiers noted.



L1185156 CONTD.... PAGE 4 of 8 18-AUG-12 14:40 (MT)

Total Metals (WATER)

		Samp	ALS ID led Date led Time ample ID	L1185156-1 26-JUL-12 11:00 MANITOU 1 -		L1185156-2 26-JUL-12 11:15 MANITOU 2 -	
Analyte	Unit	Guide Limit #1	Guide Limit #2	RAW	1	TREAT	ED
Aluminum (AI)-Total	mg/L	0.1	-	<0.050	DLM	0.081	DLM
Antimony (Sb)-Total	mg/L		0.006	<0.0020	DLM	<0.0020	DLM
Arsenic (As)-Total	mg/L	-	0.01	0.0057	DLM	0.0032	DLM
Barium (Ba)-Total	mg/L	-	1	0.145	DLM	0.0212	DLM
Beryllium (Be)-Total	mg/L	-	-	<0.0020	DLM	<0.0020	DLM
Bismuth (Bi)-Total	mg/L	-	-	<0.0020	DLM	<0.0020	DLM
Boron (B)-Total	mg/L	-	5	0.11	DLM	<0.10	DLM
Cadmium (Cd)-Total	mg/L		0.005	<0.00010	DLM	<0.00010	DLM
Calcium (Ca)-Total	mg/L		-	121	DLM	52.7	DLM
Cesium (Cs)-Total	mg/L		-	<0.0010	DLM	<0.0010	DLM
Chromium (Cr)-Total	mg/L		0.05	<0.010	DLM	<0.010	DLM
Cobalt (Co)-Total	mg/L	-	-	<0.0020	DLM	<0.0020	DLM
Copper (Cu)-Total	mg/L	1	-	<0.0020	DLM	0.0045	DLM
Iron (Fe)-Total	mg/L	0.3	-	0.189	DLM	<0.010 <1.0	DLM
Lead (Pb)-Total	mg/L		0.01	<0.00090	DLM	<0.00090	DLM
Lithium (Li)-Total	mg/L			0.080	DLM	0.079	DLM
Magnesium (Mg)-Total	mg/L			37.8	DLM	18.2	DLM
Manganese (Mn)-Total	mg/L	0.05		6.09	DLM	0.0268	DLM
Molybdenum (Mo)-Total	mg/L		-	0.0022	DLM	0.0024	DLM
Nickel (Ni)-Total	mg/L			<0.020	DLM	<0.020	DLM
Phosphorus (P)-Total	mg/L			1.4	DLM	<1.0	DLM
Potassium (K)-Total	mg/L			9.64	DLM	9.86	DLM
Rubidium (Rb)-Total	mg/L		-	0.0028	DLM	0.0034	DLM
Selenium (Se)-Total	mg/L		0.01	<0.010	DLM	<0.010	DLM
Silicon (Si)-Total	mg/L		-	8.78	DLM	5.65	DLM
Silver (Ag)-Total	mg/L		-	<0.0010	DLM	<0.0010	DLM
Sodium (Na)-Total	mg/L	200	-	82.2	DLM	186	DLM
Strontium (Sr)-Total	mg/L		-	0.601	DLM	0.300	DLM
Tellurium (Te)-Total	mg/L			<0.0020	DLM	<0.0020	DLM
Thallium (TI)-Total	mg/L		-	<0.0010	DLM	<0.0010	DLM
Thorium (Th)-Total	mg/L		-	<0.0010	DLM	<0.0010	DLM
Tin (Sn)-Total	mg/L			<0.0020	DLM	<0.0020	DLM
Titanium (Ti)-Total	mg/L	-		0.0198	DLM	0.0081	DLM

Federal Guidelines for Canadian Drinking Water Quality (JAN, 2011)

#1: GCDWQ - Aesthetic Objective #2: GCDWQ - Maximum Acceptable Concentrations (MACs)

Detection Limit for result exceeds Guide Limit. Assessment against Guide Limit cannot be made.

Analytical result for this parameter exceeds Guide Limit listed on this report.

* Please refer to the Reference Information section for an explanation of any qualifiers noted.



L1185156 CONTD.... PAGE 5 of 8 18-AUG-12 14:40 (MT)

Total Metals (WATER)

			ALS ID	L118515	6-1	L118515	56-2
		Sampl	ed Date	26-JUL	-12	26-JUL	-12
		Sampled Time		11:00)	11:15	5
		Sa	mple ID	MANITO	J1-	MANITO	J 2 -
Analyte	Unit	Guide Limit #1	Guide Limit #2	RAW	'	TREAT	ED
Tungsten (W)-Total	mg/L	-	-	<0.0010	DLM	<0.0010	DLM
Uranium (U)-Total	mg/L	-	0.02	0.0075	DLM	0.0023	DLM
Vanadium (V)-Total	mg/L		-	0.0053	DLM	<0.0020	DLM
Zinc (Zn)-Total	mg/L	5	-	<0.020	DLM	<0.020	DLM
Zirconium (Zr)-Total	mg/L	-	-	<0.0040	DLM	<0.0040	DLM

Federal Guidelines for Canadian Drinking Water Quality (JAN, 2011)

#1: GCDWQ - Aesthetic Objective #2: GCDWQ - Maximum Acceptable Concentrations (MACs)

Dissolved Metals (WATER)

Analyte	Unit	ALS ID Sampled Date Sampled Time Sample ID Guide Guide Limit #1 Limit #2	L1185156-1 26-JUL-12 11:00 MANITOU 1 - RAW	L1185156-2 26-JUL-12 11:15 MANITOU 2 - TREATED
Aluminum (AI)-Dissolved	mg/L	0.1 -	<0.0020	0.0553

Federal Guidelines for Canadian Drinking Water Quality (JAN, 2011) #1: GCDWQ - Aesthetic Objective

#2: GCDWQ - Maximum Acceptable Concentrations (MACs)

Trihalomethanes (WATER)

Analyte	Unit	Sampl	ALS ID led Date led Time imple ID Guide Limit #2	L1185156-3 26-JUL-12 12:00 MANITOU 3 - DIST (END)
Bromodichloromethane	mg/L	-	-	0.0600
Bromoform	mg/L		-	<0.00050
Chlorodibromomethane	mg/L		-	0.00772
Chloroform	mg/L		-	0.230
Total THMs	mg/L		0.1	0.298
Surrogate: Toluene-d8 (SURR)	%	-	-	101.5

Federal Guidelines for Canadian Drinking Water Quality (JAN, 2011)

#1: GCDWQ - Aesthetic Objective

#2: GCDWQ - Maximum Acceptable Concentrations (MACs)

Detection Limit for result exceeds Guide Limit. Assessment against Guide Limit cannot be made.

Analytical result for this parameter exceeds Guide Limit listed on this report.

^{*} Please refer to the Reference Information section for an explanation of any qualifiers noted.

L1185156 CONTD.... PAGE 6 of 8 18-AUG-12 14:40 (MT)

Reference Information

Qualifiers for Individual Parameters Listed:

Qualifier Description DLA Detection Limit Adjusted For required dilution DLM Detection Limit Adjusted For Sample Matrix Effects

Methods Listed (if applicable):

ALS Test Code Matrix Test Description Method Reference**

ALK-TOT-WP Water Alkalinity **APHA 2320B**

Alkalinity of water is a measure of its acid neutralizing capacity. Alkalinity is imparted by bicarbonate, carbonate and hydroxide components of water. It is determined by titration with a standard solution of strong mineral acid to the successive HCO3- and H2CO3 endpoints indicated electrometrically.

BR-IC-WP Water Bromide by Ion Chromatography EPA 300.1 (modified)

Anions in aqueous matrices are analyzed using ion chromatography with conductivity and/or UV absorbance detectors.

C-TC.TIC.TOC-WP Water Carbons APHA 5310 B-INSTRUMENTAL

This method is applicable to the analysis of ground water, wastewater, and surface water samples. The form detected depends upon sample pretreatment: Unfiltered sample = TC, 0.45um filtered = TDC. Samples are injected into a combustion tube containing an oxidation catalyst. The carrier gas containing the combustion product from the combustion tube flows through an inorganic carbon reactor vessel and is then sent through a halogen scrubber into a sample cell set in a non-dispersive infrared gas analyzer (NDIR) where carbon dioxide is detected. For total inorganic carbon and dissolved inorganic carbon, the sample is injected into an IC reactor vessel where only the IC component is decomposed to become carbon dioxide.

The peak area generated by the NDIR indicates the TC/TDC or TIC/DIC as applicable. The total organic carbon content of the sample is calculated

by subtracting the TIC from the TC.
TOC = TC-TIC, DOC = TDC-DIC, Particulate = Total - Dissolved.

C-TDC,DIC,DOC-WP Water Carbons Dissolved APHA 5310 B-INSTRUMENTAL

This method is applicable to the analysis of ground water, wastewater, and surface water samples. The form detected depends upon sample pretreatment: Unfiltered sample = TC, 0.45um filtered = TDC. Samples are injected into a combustion tube containing an oxidation catalyst. The carrier gas containing the combustion product from the combustion tube flows through an inorganic carbon reactor vessel and is then sent through a halogen scrubber into a sample cell set in a non-dispersive infrared gas analyzer (NDIR) where carbon dioxide is detected. For total inorganic carbon and dissolved inorganic carbon, the sample is injected into an IC reactor vessel where only the IC component is decomposed to become

The peak area generated by the NDIR indicates the TC/TDC or TIC/DIC as applicable. The total organic carbon content of the sample is calculated by subtracting the TIC from the TC.

TOC = TC-TIC, DOC = TDC-DIC, Particulate = Total - Dissolved

CL-L-IC-WP Water Chloride by Ion Chromatography EPA 300.1 (modified)

Anions in aqueous matrices are analyzed using ion chromatography with conductivity and/or UV absorbance detectors.

COLOUR-TRUE-WP Water Colour, True **APHA 2120C**

True colour in water is analyzed by discrete analyzer using the platinum-cobalt colourimetric method. Colour is pH dependant; unless otherwise indicated, reported colour results pertain to the pH of the sample as received to within +/- 1 pH unit.

EC-WP Water Conductivity **APHA 2510B**

Conductivity of an aqueous solution refers to its ability to carry an electric current. Conductance of a solution is measured between two spatially fixed and chemically inert electrodes

ETL-LANGELIER-4-WP Langelier Index 4C Calculated Water ETL-LANGELIER-60-WP Water Langelier Index 60C Calculated ETL-N-TOT-ANY-WP Water Total Nitrogen Calculated Calculated

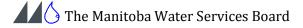
F-L-IC-WP Water Fluoride by Ion Chromatography EPA 300.1 (modified)

Anions in aqueous matrices are analyzed using ion chromatography with conductivity and/or UV absorbance detectors

FE-T-L-ICP-ED Water Total Fe in Water by ICPOES (Low APHA 3120 B-ICP-OES

Level)

I-IC-AD Water lodide in Water - Datachem Ohio SEE SUBLET LAB RESULTS



L1185156 CONTD....
PAGE 7 of 8

ion 18-AUG-12 14:40 (MT)

Reference Information

Methods Listed (if applicable):

ALS Test Code Matrix Test Description Method Reference**

IONBALANCE-OP03-WP Water Ion Balance Calculation APHA 1030E

MET-D-L-MS-WP Water Dissolved Metals by ICP-MS U.S. EPA 200.8-DL

Dissolved Metals by ICP-MS: This analysis is carried out using sample preparation procedures adapted from Standard Methods for the Examination of Water and Wastewater method 3030B for filtration through a 0.45 um filter and analytical procedures adapted from U.S EPA Method 200.8 for analysis of metals by inductively coupled-mass spectrometery.

MET-T-L-MS-WP Water Total Metals by ICP-MS U.S. EPA 200.8-TL

Total Metals by ICP-MS: This analysis is carried out using sample preparation procedures adapted from Standard Methods for the examination of Water and Wastewater Method 3030E and analytical procedures adapted from U.S EPA Method 200.8 for analysis of metals by inductively coupled-mass spectrometery.

N-TOTKJ-WP Water Total Kjeldahl Nitrogen Quickchem method 10-107-06-2-E Lachat

Samples are digested with a sulphuric acid solution, cooled, diluted with water, and analyzed for ammonia. Total Kjeldahl nitrogen is the sum of free-ammonia and organic nitrogen compounds which are converted to ammonium sulphate through this digestion process. Analysis is performed by Flow Injection

Analysis (FIA). The pH of the digested sample is raised to a known, basic pH by neutralization with a concentrated buffer solution. This neutralization converts the ammonium cation to ammonia. The ammonia produced is heated with saliclyate and hypochlorite to produce blue colour which is proportional to the ammonia concentration.

NH3-COL-WP Water Ammonia by colour APHA 4500 NH3 F

Ammonia in water samples forms indophenol when reacted with hypochlorite and phenol. The intensity is amplified by the addition of sodium nitroprusside and measured colourmetrically.

CALCULATION

NO2+NO3-CALC-L-WP Water Nitrate+Nitrite

NO2-L-IC-WP Water Nitrite as N by Ion Chromatography EPA 300.1 (modified)

Anions in aqueous matrices are analyzed using ion chromatography with conductivity and/or UV absorbance detectors.

NO3-L-IC-WP Water Nitrate as N by Ion Chromatography EPA 300.1 (modified)

Anions in aqueous matrices are analyzed using ion chromatography with conductivity and/or UV absorbance detectors.

PH-WP Water pH APHA 4500H

The pH of a sample is the determination of the activity of the hydrogen ions by potentiometric measurement using a standard hydrogen electrode

and a reference electrode.

SO4-IC-WP Water Sulfate by Ion Chromatography EPA 300.1 (modified)

Anions in aqueous matrices are analyzed using ion chromatography with conductivity and/or UV absorbance detectors

SOLIDS-TDS-WP Water Total Dissolved Solids APHA 2540 C (modified)

Total dissolved solids in aqueous matrices is determined gravimetrically after evaporation of the filtrate at 180 °C.

THM-PRES-WP Water THM preserved EPA 8260C / EPA 5030C (PRES)

THM concentration is determined using purge and trap techniques.

THM-SUM-CALC-WP Water Total Trihalomethanes (THMs) CALCULATION

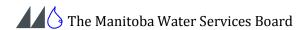
Total Trihalomethanes (THMs) represents the sum of bromodichloromethane, bromoform, chlorodibromomethane and chloroform. For the purpose

of calculation, results less than the detection limit (DL) are treated as zero.

TRANSM-UV-WT Water Transmittance, UV (254 nm) APHA 5910 B-Spectrophotometer

TURBIDITY-WP Water Turbidity APHA 2130B (modified)

Turbidity in aqueous matrices is determined by the nephelometric method.



^{**}ALS test methods may incorporate modifications from specified reference methods to improve performance

L1185156 CONTD.... PAGE 8 of 8 18-AUG-12 14:40 (MT)

Reference Information

Chain of Custody Numbers: The last two letters of the above test code(s) indicate the laboratory that performed analytical analysis for that test. Refer to the list below:	
ED	ALS ENVIRONMENTAL - EDMONTON, ALBERTA, CANADA
WT	ALS ENVIRONMENTAL - WATERLOO, ONTARIO, CANADA
AD	ALS DATACHEM LABORATORIES
WP	ALS ENVIRONMENTAL - WINNIPEG, MANITOBA, CANADA

GLOSSARY OF REPORT TERMS

Surrogates are compounds that are similar in behaviour to target analyte(s), but that do not normally occur in environmental samples. For applicable tests, surrogates are added to samples prior to analysis as a check on recovery. In reports that display the D.L. column, laboratory objectives for surrogates are listed there.

mg/kg - milligrams per kilogram based on dry weight of sample mg/kg wwt - milligrams per kilogram based on wet weight of sample mg/kg lwt - milligrams per kilogram based on lipid-adjusted weight mg/L - unit of concentration based on volume, parts per million.
< - Less than.

D.L. - The reporting limit.

N/A - Result not available. Refer to qualifier code and definition for explanation.

Test results reported relate only to the samples as received by the laboratory.

UNLESS OTHERWISE STATED, ALL SAMPLES WERE RECEIVED IN ACCEPTABLE CONDITION.

Analytical results in unsigned test reports with the DRAFT watermark are subject to change, pending final QC review.

Application of guidelines is provided "as is" without warranty of any kind, either expressed or implied, including, but not limited to fitness for a particular purpose, or non-infringement. ALS assumes no responsibility for errors or omissions in the information.

