SITE ASSESSMENT

FOR LARGE LIVESTOCK OPERATION PROPOSALS (300 ANIMAL UNITS OR MORE)



Submission Received:

1.0 Purpose

The establishment or expansion of a livestock operation that has 300 Animal Units or more is subject to Part 7 of <u>The Planning Act</u>. When such proposals are considered a conditional use by a municipal council or planning district board, approval of a conditional use permit is required. This includes a review by the Technical Review Committee (TRC) appointed by the Minister of Indigenous and Municipal Relations. The <u>Technical Review Committee Regulation</u> requires a site assessment be undertaken by the proponent to help the committee complete its review and allow the public affected by the livestock operation to comment on the proposal.

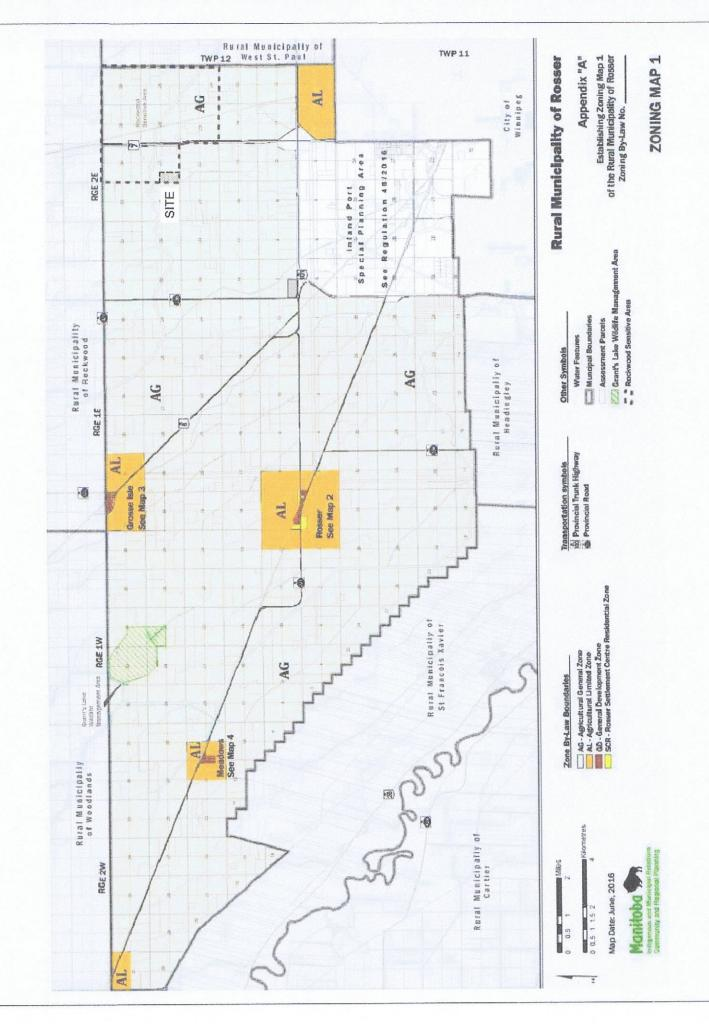
2.0 Assistance

For assistance in completing the Site Assessment Form, the following resources are available:

- Glossary of Terms for definitions
- Manitoba Agriculture for animal unit and suitable spread field acreage calculations
- Manitoba Sustainable Development for information on regulatory requirements
- Government agencies to obtain any required reports. For example, a
 Conservation Data Centre report is required as per Section 12.0 of the Site Assessment
- Contact the <u>Technical Review Coordination Unit</u> for additional help.

3.0 Description of Livestock Operation

Operation legal name, if other than the owner's name:
David Abas / Abas Girls Ranch Ltd.
Operation location (project site) ¹ :
9022 E Road 70N
Rural Municipality (RM):
Rosser
Legal description: quarter, section, township, range, meridian or river lot(s):
Sw 27-12-2E
Manitoba Premises Identification Number:
MB 105 3870
Municipal Tax Roll Number(s):
113050.00
Illustrate the location of the operation (project site) on a map. (See <u>Location Map</u> for example).
☑ Location Map Attached
4.0 Nature of Project ²
Please indicate if the proposal is for a new or expanding livestock operation. If the operation is expanding, please identify when the operation was established.
□ New Operation☑ Expansion of Existing Operation
Date Established: Feeder cattle feed of established in 1995
Describe what is being proposed:
Existing feeder cattle feedlot to be converted to replacement
ewe breeding facility. Bred ewes will be distributed to lambing farm



State if any existing buildings will be replaced or demolished. If existing buildings will be reused or expanded, state how they will be reused or expanded.

Existing buildings will be used for sorting and processing bred animals with only slight modification and area expanded to accompdate animal group numbers.

5.0 Current and Proposed Type and Size of Operation³

Using the Manitoba Agriculture <u>Animal Units Calculator</u>, indicate the total number of animals and animal units for each animal category associated with the <u>current</u> and <u>proposed</u> operation (if applicable).

Table 5-1: Current and Proposed Operation Animal Unit Summary

	Current Operation		Proposed Operation	
Animal Categories (Column B from Animal Units Calculator)	Current Number of Animals (Column D)	Current Number of Animal Units (Column E)	Proposed Number of Animals (Column F)	Proposed Number of Animal Units (Column G)
Feeder cattle (avg. wt 90016)	2500	1923	0	0
Replacement Eves (avg wt 45kg, 11hd/Au)			21,153	1923
	Total Current	1923	Total Proposed	1923

Manitoba Agriculture Animal Units Calculator attached

6.0 Animal Confinement⁴

Based on the nature of the proposed project indicate the type of animal confinement. (Note: Please check more than one category if applicable)

Animal Confinement Facility – means a barn or an outdoor area where livestock are confined by fences or other structures, and includes a seasonal feeding area but does not include a feedlot or a grazing area.

Animal Units Calculator

			Current Operation		Proposed Operation	
Α	В	C	D	E	F	G
Operation Type	Animal Categories	Animal Units per Head	Current Number of Animals ¹	Current Animal Units	Proposed Number of Animals ²	Proposed Number of Animal Unit
	Mature cows (lactating and dry) including associated livestock	2		-		
	Mature cows (lactating and dry)	1.35		-		
	Heifers (0 to 3 months)	0.16		-		
Dairy 3	Heifers (4 to 13 months)	0.41		-		
	Heifers (> 13 months)	0.87		-		
	Bulls	1.35		-		
	Veal calves	0.13		-		
	Beef cows including associated livestock	1.25		-		
	Backgrounder	0.5		-		
Beef	Summer pasture / replacement heifers	0.625		-		
	Feeder cattle	0.769	2,500	1,923		
	Sows - farrow to finish (234-254 lbs)	1.25		-		
	Sows - farrow to weanling (up to 11 lbs)	0.25		-		
Pigs	Sows - farrow to nursery (51 lbs)	0.313		-		
	Boars (artificial insemination units)	0.2		-		
	Weanlings, Nursery (11-51 lbs)	0.033		-		
	Growers / Finishers (51-249 lbs)	0.143		-		
	Broilers	0.005		•		
	Roasters	0.01		-		
	Layers	0.0083		-		
Chickens	Pullets	0.0033				
	Broiler breeder pullets	0.0033		-		
	Broiler breeder hens	0.01		-		
	Broilers	0.01		-		
Turkeys	Heavy Toms	0.02		- 0		
	Heavy Hens	0.01		-		
Horses	Mares	1.333				
	Ewes	0.2		- 1		
Sheep	Feeder lambs	0.063		-		
011 11 11	Replacement Ewes (11 head/AU based on 45 kg average weight)	0.0909		-	21,153	1
Other Livestock	Type:			-		

Footnotes:

For all other livestock or operation types please inquire with the Manitoba Agriculture Contacts

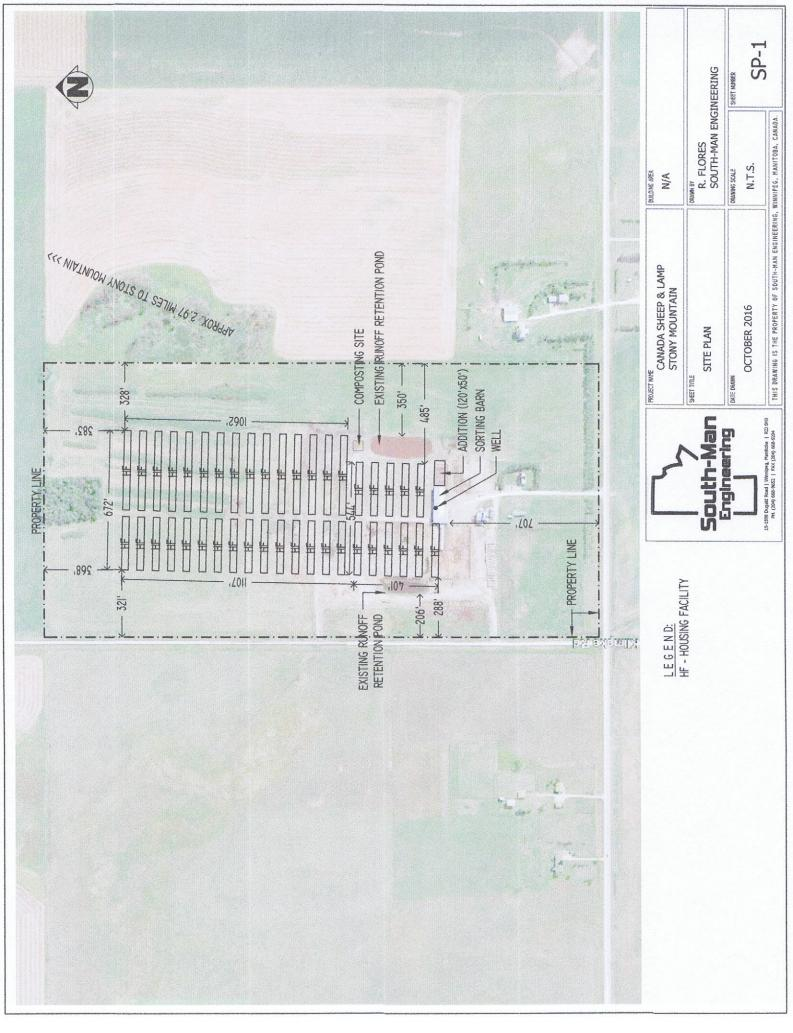


¹Enter the current number of animals on the farm based on the operation's capacity (animal places) or previous Conditional Use Approval.

² Enter the total number of animals associated with the operation post construction or expansion.

³ There are 2 methods for calculating animal units for dairy (Farm Practices Guidelines for Dairy Producers in Manitoba, 1995). You can enter the total number of mature cows in the milking herd under the "Mature cows (lactating and dry) including associated livestock" category and the animal units will be calculated by multiplying this number by 2. This calculation assumes 85 lactating, 15 dry, 12 heifers (0 to 3 months), 36 heifers (4 to 13 months) and 50 heifers (> 13 months) for an operation with 100 mature cows. "Associated livestock" includes all of the heifer calves and replacement heifers. Alternatively, you can enter animal numbers in the individual categories (mature cows, heifers (0 to 3 months), heifers (4 to 13 months) and heifers (> 13 months)) and they will be summed at the bottom of the table. Bulls and veal calves are always calculated separately.

Confined Livestock Area ⁵ – means an outdoor, non-grazing area where livestock are confined by fences or other structures, and includes a feedlot, paddock, corral, exercise yard, holding area and hoop structures.
Other (Describe what is being proposed)
Does the operation currently use a confined livestock area: Yes No
If yes, what is the current capacity (livestock places and animal units)?
2500 Feeder cattle, 1923 AU
To ensure the proposed livestock operation can be built in a way the environment is protected, a permit is required for construction and expansion of confined livestock area(s) for operations with 300 Animal Units or more. Permits are required by the <u>Livestock Manure and Mortalities Management Regulation</u> (M.R. 42/98), under <u>The Environment Act</u> .
A permit under the <u>Livestock Manure and Mortalities Management Regulation</u> (M.R. 42/98) is not required for an indoor housing area or barn unless there is a manure storage facility within the building (an under barn storage capable of storing manure for 30 days or more).
Note that agricultural buildings such as barns over 600 meters (6,458 sq ft) require a building permit from the Fire Commissioner's Office under <i>The Building and Mobile Home Act</i> and the Manitoba Building Code. Show all existing, proposed buildings and additions to existing buildings on the project site plan. See Project Site Plan example and the Project Site Plan Guide for help creating your site plan ⁶ .
Project Site Plan attached
7.0 Water
7.1 Project Sites Unsuitable for Development
To protect water quality, the <u>Nutrient Management Regulation</u> (M.R. 62/2008), under The Water Protection Act, prohibits the construction or expansion of nutrient generating facilities in Nutrient Management Zone 4 (Agriculture Capability Class 6, 7 and unimproved organic soils) and Nutrient Buffer Zones. Nutrient generating facilities include barns, confined livestock areas and manure storage facilities.
A <u>Nutrient Buffer Zone</u> , as defined in section 3(3) of the regulation, includes areas of land along water bodies such as rivers, lakes, streams and drains.
The proposed indoor housing area, barn, confined livestock area and/or manure storage facility: will will not be located within Nutrient Management Zone 4 (Class 6, 7 and unimproved organic soils) or any Nutrient Buffer Zone.



Determine the agriculture capability class(es), including their limitations, of the soils for the project site.

Individuals with GIS mapping software can access information through <u>Manitoba Land Initiative</u> (MLI) website. In addition, information from MLI can also be viewed on Google Earth. Both the download for Google Earth and the registration for MLI are free.

Click <u>here</u> for instructions under the MLI website.

7.2 Water Source⁷

To be sustainable, a livestock operation must have access to a sufficient quantity and quality of water for livestock.

Water source for operation:					
☐ Pipeline (public) ☐ Proposed well ☐ River ☐ Dugout - dimensions:xx	□ Water cooperative☑ Existing well□ Lake				
If using an existing well, provide a copy of the water well log ⁸ and logs for other wells on the property. Logs can be obtained from Manitoba Sustainable Development by calling (204) 945-6959 in Winnipeg; 1-800-214-6497 toll free.					
7.3 Source Water Analysis Reports					
Annual <u>livestock source water quality monitoring research</u> Sustainable Development for any operations of 30					
Has the operation submitted an annual source water	er monitoring report?				
☐ Yes ☐ No	N/A (new operation or existing operation <300 AU currently)				
If yes, please indicate year of last submission:					
Will livestock have direct access to surface water (not including dugouts)? ☐ Yes ☐ No					
If yes, identify the name of the surface water feature:					
List any steps that will be taken to prevent direct access of livestock to the water body:					

LOCATION: SW27-12-2E

Well_PID: 73407

Owner: STONEY MTN FEEDERS
Driller: Maple Leaf Enterprises LTd.

Well Name:

Well Use: PRODUCTION
Water Use: Domestic
UTMX: 625540.013
UTMY: 5544354.99

Accuracy XY: UNKNOWN

UTMZ: Accuracy Z:

Date Completed: 1991 Oct 21

WELL LOG

From To Log

(ft.) (ft.)

0 4.0 FILL

4.0 22.0 SILTY CLAY, BROWN

22.0 25.0 SILT TILL, TAN

25.0 32.0 SILT TILL SAND AND BOULDERS, TAN

32.0 41.0 RED TILL SILTY

41.0 43.0 GREY TILL SILTY

43.0 55.0 RED TILL SILTY

55.0 73.0 RED CLAY SOME SHALE

73.0 89.9 LIMESTONE

89.9 92.9 SHALE

92.9 134.9 LIMESTONE

WELL CONSTRUCTION

From To Casing Inside Outside Slot Type Material

(ft.) (ft.) Type Dia.(in) Dia.(in) Size(in)

0 75.0 casing 5.00 INSERT PVC

75.0 134.9 open hole 4.80

Top of Casing: 2.5 ft. above ground

PUMPING TEST

Date:

1991 Oct 21

Pumping Rate:

50.0 Imp. gallons/minute

Water level before pumping: ft. below ground

Pumping level at end of test: ?? ft. below ground

Test duration:

hours, minutes

Water temperature:

?? degrees F

7.4 Water Requirements

Protecting the interests of domestic users and the environment, in addition to existing licensees, is the intended purpose of the water rights licensing scheme.

In order to protect the sustainability of water sources, all operations using more than 25,000 litres (5,499 imperial gallons) per day must possess a Water Rights License required by the Water Rights Regulation (MR 126/87) under The Water Rights Act.

For more information on the Water Rights Licensing process, contact the Water Use Licensing Section at (204) 945-3983 in Winnipeg; 1-800-214-6497 toll free.

Water Use9

To calculate the total water use for non-dairy operations, go to the <u>Water Requirement</u> Calculator.

For dairy operations, go to the Dairy Barn Water Requirement Estimator.

Maximum daily use for the operation:	42,306		
☑ imperial gallons	□ litres		
Maximum annual use for the operation: _	15,441,690		
imperial gallons	cubic decameters		
☑ Water Requirement Calculator attache	ed		
☐ Dairy Barn Water Requirement Estima	tor attached		

7.5 Groundwater (Contamination Risk Protection)

Improper storage and handling of manure or mortalities increases the risk of contaminating groundwater. Beneficial management practices (BMP), mitigation measures and requirements for the permit process reduce this risk. Soil testing, manure management planning and proper engineering, along with construction and management of manure storage structures, reduce the risk of contaminating groundwater.

All unused or abandoned well(s) on site and spread fields should be properly sealed and a seal well report filed with the Groundwater Management Section of Manitoba Sustainable Development. Information on well sealing is available from Manitoba Sustainable Development at (204) 945-6959 or refer to the <u>technical information document</u>. It is recommended that all but the most basic wells should be sealed by a well drilling professional.

Water Requirement Calculation Table

Livestock	Number	IG/day per animal in winter	IG/day per animal in summer	IG/day (Imperial gallons per day)
Beef/Dairy/Bison				
Feeder/heifer/steer (600 lb.)		5	9	-
Feeder (900 lb.)		7	12	-
Feeder (1250 lb.)		10	15	-
Cow/calf pair		12	15	-
Dry cow		10	12	-
Milking cow		25	30	-
Bison		8	10	-
Horses				
Horses		8	11	-
Hogs				
Sow (Farrow/wean)		6	3.5	-
Dry Sow/Boar			4	-
Feeder			3	
Nursery (33 lb.)			2	-
Chickens				
Broilers			035	-
Roasters/Pullets			.04	-
Layers		THE RESERVE OF THE PARTY OF THE	055	-
Breeders		0	.07	-
Turkeys				
Turkey Growers		The second secon	.13	-
Turkey Heavies		0).16	-
Sheep/Goats	数 据			10.000
Sheep/Goats	21,153		2	42,306
Ewes/Does			3	
Lambs/Kids (90 lb.)			1.6	-
		TOTAL	_ (IG/day)	42,306

For beet, dairy, bison and horse enterprises:

Use summer numbers if appropriate for the operation. Otherwise base projections on winter values.

Always use the greater of the two values.

Enter this number on page 7 of Application Form.

Other consumption values:

Normal household consumption: 40-55 IG/day per person or (180-250 I/day/person)

Hydrant flow: 10 imperial GPM (45 l/min)

U	nit Conversion	S
Total per day	Total per year	Unit
42,306	15,441,690	IG
192,323	70,197,923	litres
0.192	70	cubic decametres (dam³)

Enter this number on page 7 of Application Form.

Conversion Factor: 1 IGPM = 4.546 I/m

Check off the mitigation measures used for the existing components of the operation that may pose a risk of contamination. Also check off any measures that may be used with the proposed components for this expansion, if applicable:

	Existing	Proposed	Applicable
Manure is stored in a storage facility built by permit or is registered by Manitoba Sustainable Development	V		
Storage includes leak detection system			
Earthen storage has between 400 and 500 days storage			V
Steel/concrete tank has between 250 and 500 days storage			√
Manure storage facility meets required setbacks	\checkmark		
Field storage (solid manure) locations are changed annually		V	
Field storage meets required setbacks			
All fields to receive manure are soil tested annually for nitrate-N and Olsen phosphorus		$\overline{\checkmark}$	
All manure is applied according to a registered manure management plan		\checkmark	
Licensed commercial manure applicator is used to apply manure			V
Operator applies manure			
Abandoned wells have been properly sealed			V
Other: Animal confinement	area	will be	e completely
under roof elimina	ting o	eny pod	ential for
runoff from pen			

7.6 **Building in Flood Areas:**

The Livestock Manure and Mortalities Management Regulation prohibits an operator from constructing a manure storage facility within the boundaries of the 100-year flood plain elevation. Manure storage facilities that are constructed with protection for a flood-water level at least 0.6 meters higher than the 100-year flood water level are exempt.

The Designated Flood Area Regulation under The Water Resources Administration Act requires a Designated Flood Area Permit before a proposed structure (such as a barn) can be built within a Designated Flood Area

The flood protection level for structures located within a Designated Flood Area is the site specific design flood level plus freeboard, as provided by the Hydraulic Forecasting Branch of Manitoba Infrastructure. Contact the Hydrologic Forecasting Branch at (204) 945-2121 in Winnipeg; 1-800-214-6497 toll free, for more information.

The pr	posed site: ☐ is ☐ is not					
	in a Designated Flood Area: <u>Upper Red River Valley Designated Flood Area</u> or <u>led River Designated Flood Area</u> .					
Note:	At the time of permit issuance, verification is needed to ensure any proposed structure(s) are located within the 100-year flood plain elevation; or at an elevation set by Manitoba Infrastructure.					
7.7	Watershed Management Planning					
stakel	ted watershed management planning is a co-operative effort by local residents, blders and governments to create a long term plan to manage water and land-based es for watersheds.					
What	What are the names of the watershed and sub-watershed where the livestock operation and the fields identified for manure application are located?					
Name	Name of watershed(s): Red River					
	of sub-watershed(s):					
Name of Integrated Watershed Management Plan for the proposed project site, if applicable: Netley - Grassmere Integrated whp For more on Integrated Watershed Management Planning, call Watershed Planning and						
For n Progr	ore on Integrated Watershed Management Planning, call Watershed Planning and ms at (204) 945-7408 in Winnipeg; 1-800-214-6497 toll free.					
8.0	Manure					

The Livestock Manure and Mortalities Management Regulation (M.R. 42/98) sets requirements for the use, management and storage of livestock manure in agricultural operations, to ensure it is handled in an environmentally sound manner. For more information on this, call Manitoba Sustainable Development at (204) 945-4384 in Winnipeg. Improper storage, handling and/or land application of manure can contaminate water and soil, as well as potentially cause unacceptable odours for neighbours. The following is used to assess the manure management system.

c mama.	5		
8.1	Manure Type		
	e of manure generated and application options availa		nfluences storage, handling
What to	ype(s) of manure will be ger lid	nerated? Semi-solid	☐ Liquid
8.2	Manure Volume or Weig	ht	
of the accord and co earthe concrete facility	manure storage is the responsance with the Livestock Manstruction of a manure storal manure storage facilities at estorage tank must have be a sufficient capacity elimitation.	onsibility of the operator nure and Mortalities Ma rage facility is dependent must have between 400 petween 250 and 500 datinating the need for win	and 500 days capacity, a steel or ys capacity. This ensures the ter application of manure.
	ck operation?		
A So	quid volume:	tlyr (based on	40 lb/1000 lb live wt) uta for steep)
	Nanure Production Calculate	or attached (No do	ita for sheep)
	Manure Storage Type and		
	of storage system used wil r field storage area.	l affect the capacity requ	irements for the manure storage
s the op existing	peration planning to construm manure storage facility?	uct, modify or expand a	manure storage facility or use an
	☐ Construct ☐ Expand		☐ Use existing (run off refertion pon☐ Not applicable

☐ Modify

Solid manure, field stored.

What type of manure storag	e will be used by the	operations
Concrete tank(s) man	ure storage	■ Molehill manure storage
facility	6	facility
Earthen manure stor		Steel tank(s) manure storage
Engineered solid mar	ture storage	facility
facility Field storage		Under-barn concrete manure storage facility
rieid Storage		Storage racinty
new manure, indicate the co	onstruction permit r	ze an existing manure storage facility for the number or facility registration number:
Existing runoff ret	ention ponds	to be re-used LR79-03
Provide the dimensions of the	ne existing and/or pi the proposed opera	roposed manure storage facilities that will be tion or expansion. (See <u>Existing and Proposed</u>
If an existing manure storag proposed expansion has a lo sampling and reporting to N	e facility that will be eak detection syster Manitoba Sustainable ubmitted to Manitol	e used to store any of the manure from the m (monitoring wells or sump pit), annual e Development is required. Has the system to a Sustainable Development? Yes
		logically sensitive area, a leak detection
For more information on ob Manitoba Sustainable Deve	otaining a manure st elopment, Environm	orage facility permit, please contact ental Approvals Branch at (204) 945-5081.
8.4 Odour Control Me	asures (project site)	
Barns and manure storage f manure storage covers and vicinity of the operation.	acilities can be signi shelterbelts can red	ficant sources of livestock odours. The use of luce this, particularly for neighbours in the
What odour control measu	res are you planning	to use?
Manure storage cover:		_
☐ Yes	☐ No	✓ Not Applicable
If yes, type of cover:		
Shelterbelt planting:		
¥Yes	☐ No	Existing shelterbelt

Other measure (specify):
Past experience with other established sheep operations
is that adour production is minimal due to dry manure system.
8.5 Manure Treatment
Pig operations:
Under <i>The Environment Act</i> , the director must not issue a permit for the modification, expansion, or construction of a manure storage facility accommodating an increase in the number of animal units for pigs , unless the manure is treated using anaerobic digestion or another environmentally sound treatment that is similar to, or better than, anaerobic digestion, according to Manitoba Sustainable Development. Environmentally sound treatment has been defined in the Hog Production Pilot project. For more information on new or expanding hog operations and the requirements of the Hog Production Pilot project, please contact the Manitoba Pork Council.
Under the Hog Production Pilot project, in addition to existing regulatory requirements, new
 Subject the manure to treatment using anaerobic digestion or mechanical or gravity separation including multi-celled manure storage structures and settling tanks; Have access to sufficient suitable land to accommodate all of the phosphorus generated by the operation; Maintain soils below 60 ppm Olsen P; and Inject or immediately incorporate pig manure on tilled land. Perennial forages, in-
season applications and no-till lands are excluded.
New and expanding pig operations should also consider odour control practices.
If this Site Assessment is for a pig operation, does your proposal meet all the criteria outline in the Hog Production Pilot Protocol? Yes No
If this Site Assessment is for a pig operation, have you included a letter from the Manitoba Pork Council under the Hog Production Pilot Protocol? Yes No
Li res
Letter from Manitoba Pork Council attached (if applicable)
Manure treatment:
Is manure treatment proposed for the operation?

If yes, please describe treatment process, including intended end use of treated manure:

manure will be composted at field storage locations by turning.

Some manure treatment systems will trigger the requirement for an Environment Act License depending on the type of treatment or intended use of the treated products. The requirement for a license is determined by Manitoba Sustainable Development during their review of the permit application for the construction, modification or expansion of a manure treatment facility.

If treated manure is directed to a retailer, additional approvals may be required in advance of establishing the treatment process. Producers should note that no discharge or burning of treated manure products is allowed.

Manitoba Sustainable Development may require additional supporting documentation to be completed by the operator with respect to the treatment facility. Please contact (204) 945-4384 to determine what information will be required.

8.6 Manure Application Method

The <u>Livestock Manure and Mortalities Management Regulation</u> requires the registration of annual manure management plans for new or expanding operations with 300 Animal Units or more.

Does the operation currently file an annual Man Sustainable Development? Yes No	wre Management Plan (MMP) with Manitoba ✓ N/A (new operation or existing operation <300 AU currently)
If yes, please indicate most recent MMP Regist	ration #:
Manure application methods and the season in nutrient availability, crop response, land base recontamination.	which manure is applied affect odour, equirements and the risk of water
Proposed application method: Broadcast (forage acres) Broadcast and incorporate within 48 hours (cultivated acres)	☐ Injection

8.7 Land Available for Manure Application

Using the Manure Application Field Characteristics Table provide the information requested.
Total land available for manure application: 1889.5 acres
Suitable Land:
Sufficient <u>suitable</u> land must be available for all of the manure generated by the operation that is to be land applied. Suitable land can be owned, leased or under agreement.
Under the <u>Livestock Manure and Mortalities Management Regulation</u> and the <u>Nutrient Management Regulation</u> , application of nutrients is not permitted on Agriculture Capability Class 6, 7 and unimproved organic soils (Nutrient Management Zone 4) and within Nutrient Buffer Zones. In addition, only fields with less than 60 parts per million (ppm) Olsen phosphorus (P) in the top six inches (15 centimeters) of soil will be considered suitable.
The Nutrient Buffer Zones and manure application setback requirements are outlined in the Nutrient Management Regulation (62/2008) and the Livestock Manure and Mortalities Management Regulation (42/98). They have been consolidated in the <u>Setback Requirements from Water Features Table</u> .
Have the setback areas for all water features been observed and excluded from land base calculations for this operation? Yes No
Total <u>suitable</u> area available for manure application: 1426 acres
For all suitable lands, copies of <u>soil test reports</u> that are no more than 12 months old and that demonstrate that soil phosphorus levels are below 60 ppm Olsen P in the top six inches (15 centimeters) of soil must be included with this submission.
Manure Application Field Characteristics Table attached Soil test reports for the required land base for manure application attached
8.8 Land Required for Manure Application
Long term land base requirements for manure application are calculated based on estimates of the quantity of nutrients (nitrogen and phosphorus) excreted by livestock and the utilization or removal of nutrients by the proposed crops.
The quantity of nitrogen and phosphorus excreted by the livestock depends on the type, number and size of livestock, the quantity and availability of nitrogen and phosphorus fed to the livestock, the amount retained by the livestock and the amount contained in milk and eggs.

The utilization of nitrogen and removal of phosphorus by crops depends on the crops grown and the historical crop yield averages. (See Crop Rotation Table).



MANURE APPLICATION FIELD CHARACTERISTICS TABLE

	A	8	o	O	ш	ш	g	Ŧ		٦
73	Field Legal Description	Rural Municipality	O/C/L/	Total Acreage	Setbacks, including features	Net Acreage for Manure Application	Agriculture Capability Class and Subclass	Soil Phosphorus (ppm Olsen P) 0-6 inches	Development Plan Designation	Zoning
	NE 12.12.0E	Rochwood	C	160	property line	155	2W, 3W, 3NW, 4W, 5W	8	By-law 03/10 : A	By-law 17/09 :AL
	SE 24-12-2E	Rosser	0	160	property line	155	2W, 3N, 3NW	21	By-law 03/10 : A	By-law 15-14 : AG
	SW 21-12-2E	Rosser	7	65	property line	62	2W	7		
	SW 21-12-2E	Rosser	0	42.5	property line	41	2W	7		
	SW 21-12-2E	Rosser	0	25	property line	24	2W	22		
	NW 21-12-2E	Rosser	0	30	property line	29	2W	11		
	NE 21-12-2E	Rosser	0	80	property line	79	2W, 3N, 3NW	10		
	SF 22-12-2E	Rosser	A	150	property line	148	3N, 3NW	7		
	NE 22-12-2E	Rosser	A	75	property line	74	3N, 3NW	16		
10	NW 23-12-2E	Rosser	0	107	property line	105	3N, 3NW	41		
	NW 26-12-2F	Rosser	-	25	property line, Grassmere Creek	23	3N, 3NW	20		
	NE 15-12-2E	Rosser	A	100	property line	86	3N, 3NW	11		
1 6	NW 15-12-2E	Rosser	A	160	property line	158	2W, 3N, 3NW	15		
	SW 28-12-2E	Rosser	7	80	property line, Grassmare Creek	78	2W	28		
. r	NF 28-12-2F	Rosser		65	property line, Grassmere Creek	64	2W	60		
19	SE 28-12-2E	Rosser	7	135	property line	133	2W, 3W, 3NW	11	By-law 03/10 : A	By-law 15-14: AG
00										
19										
20										
					Total Net Acreage for Manure Application:	1426				

Enter the legal description for each parcel of land that will receive manure: Sec, Twp, Rge or River Lot (including parish).

Identify the Rural Municipality in which the parcel is located.

Indicate how the land has been secured for manure application: O – Own / C-Crown / L – Lease / A – Agreement. Multiple designations may be used as appropriate (ex. C/A for Crown lands that are under a spread agreement with the producer that holds the agricultural Crown land lease).

Enter the total acreage for the parcel. Enter setbacks from surface water or groundwater features that reduce the land available for manure application; include identification of type of feature (ex. 8m, Order 3 drain).

Enter the net acreage available for manure application for the parcel after taking into account setbacks and excluding Class 6, 7 and unimproved organic soils.

Enter the agriculture capability class and subclass ratings for the acreage available for manure application.

Enter the agriculture capability class and subclass ratings for the acreage available for manure application.

Provide soil test results for phosphorus in ppm Olsen P for soil samples taken at the 0-6 inch depth. Soil test results must be no more than 12 months old and must be completed by ひほぼは出 K B C

Indicate the Development Plan and its by-law number in addition to the map designation for each field (ex. By-law #1/2008: AG). Indicate the Zoning By-law and its by-law number in addition to the zoning for each field (ex. By-law 12/2009: AG 80). an accredited soil-testing laboratory



MANURE APPLICATION FIELD CHARACTERISTICS TABLE

	Α Α	В	2	0	ш	L	ŋ	Ŧ		ſ	-
ield	Legal Description	Rural Municipality	O/C/L/	Total	Setbacks, including features	Net Acreage for Manure Application	Agriculture Capability Class and Subclass	Soil Phosphorus (ppm Olsen P) 0-6 inches	Development Plan Designation	Zoning	ACTION AND DESCRIPTION OF THE PARTY.
,	**************************************		<	50	property line	49	3N, 3NW	not tested	By-LAw 03/10 :A	By-Law 15-14: AG	
-	NW 22-12-2E	Rosser		120	property line	128	3N, 3NW	not tested	By-Law 03/10: A	By-Law 15-14: AG	
7	SE 27-12-2E	Kosser	4	130	Property line	138	3N, 3NW	not tested	By-Law 03/10 : A	By-LAw 15-14: AG	
3	SW 26-13-2E	Kosser		041	and and a	400	DIA 3NI 3NIN AN FIN	not tested	Bv-Law 03/10 : A	By-Law 17/09: AL	
4	SE 12-13-2E	Rockwood	0	110	property line	601	ZAV, OTV, JIMY, TIV, 5V				T
2								And the latest of the latest o	A STATE OF THE PROPERTY OF THE		T
9									And the second s	A CONTRACTOR OF THE PROPERTY AND ADDRESS OF THE PROPERTY OF TH	T
7											T
. 0							e marie de la compansa de la compans			and the second of the second o	
0											
0 5					And the second section and the second					mayor mayor mayor desirable desirable superior de promise de constitución de superior de profession de missa de constitución d	1
2				and the second s							met pas
77											
12				The state of the s							T
13									denima e delimi fisi www.ereama/www.derpeldenithfildeldeldeldepywereamawakie.erefempleleministraleministralemi		T
14		Andrews and the second district of the second									T
15					a in a stantant party technology technology of temples and an interpretation of the plant temples from the						T
16											
17									And the second s		T
20									es en esta en la relación de la completa del la completa de la completa del la completa de la completa del la completa della della completa della compl	A CONTRACTOR OF THE PROPERTY O	T
19					e para de la mente del la mente de la mente della ment						T
20					a de la companya del companya de la companya de la companya del companya de la companya del la companya de la c					and the second second control of the second	7
					Total Net Acreage for Manure Application:	424	← REPRESEN INCLUDE PLAN AS	REPRESENTS ADDITION INCLUDE IN FUTURE PLAN AS RECUIRED.	REPRESENTS ADDITIONAL ACRES ANALLABLE TO INCLUDE IN FUTURE MANURE MANAGEMENT PLAN AS REGUIRED.	ABLE TO SEMENT	

Enter the legal description for each parcel of land that will receive manure: Sec, Twp, Rge or River Lot (including parish).

Identify the Rural Municipality in which the parcel is located.

Indicate how the land has been secured for manure application: O — Own / C-Crown / L — Lease / A — Agreement. Multiple designations may be used as appropriate (ex. C/A for Indicate how the land has been secured for manure application: O — Own / C-Crown / L — Lease / A — Agreement. Multiple designations may be used as appropriate (ex. C/A for Enter the total acreage for the parcel.

Enter the total acreage for the parcel.

Enter the total acreage available for manure application for the parcel after taking into account setbacks and excluding Class 6, 7 and unimproved organic soils.

Enter the agriculture capability class and subclass ratings for the acreage available for manure application.

Enter the agriculture capability class and subclass ratings for the acreage available for manure application. Soil test results must be no more than 12 months old and must be completed by Provide soil test results for phosphorus in ppm Olsen P for soil samples taken at the 0-6 inch depth. Soil test results must be no more than 12 months old and must be completed by K B O 口目にはH

Indicate the Development Plan and its by-law number in addition to the map designation for each field (ex. By-law #1/2008: AG). Indicate the Zoning By-law 12/2009: AG 80). an accredited soil-testing laboratory.

"Certain Areas":

The <u>Livestock Manure and Mortalities Management Regulation</u> requires the proponent demonstrate sufficient land is available, to the satisfaction of the director, in order to implement an appropriate manure management plan before Manitoba Sustainable Development will issue a permit for a manure storage facility or confined livestock area. Sufficient suitable land must be available for the manure nitrogen and phosphorus that will land applied.

"Certain Areas" are defined by the Livestock Manure and Mortalities Management Regulation (M.R. 42/98) as areas where the amount of phosphorus in the manure produced annually by livestock in an area of not less than 93.24 km² is greater than two times the annual crop removal rate of P_2O_5 in that area.

In "certain areas" it is Manitoba Sustainable Development's policy to consider a manure storage facility permit if the operation can demonstrate it has access to sufficient suitable land, within a reasonable distance 10, to apply manure at a rate equivalent to one times the crop removal rate of phosphorus. In areas which are not considered to be "certain areas", Manitoba Sustainable Development may consider a manure storage facility or confined area permit, subject to all applicable legislation, if the operation demonstrates it has access to sufficient suitable land to apply manure at a rate equivalent to two times the crop removal rate of phosphorus.

Currently the rural municipalities of Hanover and La Broquerie are considered to be "certain areas". A livestock operation is considered to be located within a "certain area" if any part of the operation is located within the defined area. This may include, but not limited to, barn(s), confined livestock area(s), field storage location(s), manure storage facility(ies), and/or spread field(s).

Is the livestock operation located in "certain are	
Yes	☑ No

Land Base Requirement Calculation:

It is recommended that proponents use Manitoba Agriculture's Land Base Calculator to calculate the minimum area required for manure application and contact Manitoba Agriculture at (204) 945-3869 in Winnipeg for assistance with the land base calculator prior to submitting their site assessments.

Table 8-1: Land Base Requirements

Total acres required for crop utilization of the manure N ^a	1316	acres
Total acres required for two times crop P ₂ O ₅ removal ^a	1343	acres
Total acres required for one times crop P₂O₅ removal ^{b,c}	2686	acres

 $^{^{\}circ}$ All operations must demonstrate sufficient suitable land for crop N utilization and two times crop P_2O_5 .

^bDue to high livestock density and reduced land availability for manure application, all livestock operations proposed in "certain areas" (i.e. Hanover and La Broquerie) must demonstrate

Sheep/Operation Type	Storage Type	Volatifization	Animal	3	Weight Out	Ave Weight	Days on Feed	Cycles per Year	N Excreted per Flock adjusted for Loss Ib/flock/yr	P205 Excreted Per Flock Ib/flocklyr
	operator Sterin	40%	0	120	170	145	365	-	0	0
EWes		40%	21153	66.15	110.25	88	365	1	183831	109141
Replacement Ewes	Field Storage	40%	0	100	200	150	365	~	0	0
Kams	Field Storage	40%	0	80	45	27	70	1.4	0	0
	0 2 3 3 3 3 3 3	A0%.	C	e/u	n/a	n/a	n/a	n/a	0	0
Ewes, plus assoc ilvestock	rield Storage	40%		45	100	7.3	365	-	0	0

	0	lovid	Ilmtaka					Removal	oval	Uptake
	Kemovai		Optano	24:41	Vield	Units	Acreage	P205	Z	z
Crop	P205	z	Z	SIIIO)	0	(qI)	(qI)	(qj)
Alfalfa	13.8	58	58	lb/ton	2.243	ton/ac	1004	31077	130614	130614
Barley Grain	0.42	0.97	1.39	nq/qI		bu/ac		1	•	
Barley Silage	11.8	34.4	34.4	lb/ton		ton/ac		(1	•
Canola	1.04	1.93	3.19	nq/qI		bu/ac			1	
Corn Grain	0.44	0.97	1.53	nq/qI	102.9	pn/ac	422	19106	42121	66438
Corn Silage	12.7	31.2	31.2	lb/ton	4.64	tons/ac	424	24985	61382	61382
Dry Edible Beans	1.39	4.17		lb/cwt		cwt/ac			•	
Fababeans	1.79	5.02	8.4	lb/cwt		cwt/ac			•	•
Flax	0.65	2.13	2.88	nq/qI		pn/ac		•		ı
Grass Hav	10	34.2	34.2	lb/ton		tons/ac				•
l entils	1.03	3.39	5.08	lb/cwt		cwt/ac			-	1
Oats	0.26	0.62	1.07	nq/qI		pn/ac			•	•
Pasture (grazed)	10	34.2	34.2	lb/ton	0.5	ton/ac		1	1	
Peas	69.0	2.34	3.06	nq/qI		pn/ac		ı	•	•
Potatoes	0.09	0.32	0.57	lb/cwt		cwt/ac		1		
Rve	0.45	1.06	1.67	nq/qI		pn/ac				
Sovbeans	0.84	3.87	5.2	nq/qI		pn/ac			1	
Sunflower	1.1	2.8		lb/cwt		cwt/ac		•		
Wheat - Spring	0.59	1.5	2.11	nq/ql		pn/ac				
Wheat - Winter	0.51	1.04	1.35	nq/qI		bu/ac		ı		
						Sub Total	1850	75169	234117	258434
			Estimate	Estimated Average Removal/Uptake (lb/ac)	temoval/Up	otake (Ib/ac)		40.6	126.5	139.7
					Add	Additional Acres				
				Crop Planr	ned on Add	Crop Planned on Additional Acres				
					Ė	Total Acreage	1850			
	1 4 4 114.1 - 1	uloui sonor	olo ocroc fo	and some second sounds somes for which crop removal or soil data is limited or unavailable.	removal o	r soil data is	limited or u	navailable.		
Note:	Additional	acres inclu	וחב מרוביו							

NOTE: YIELDS ADOPTED FROM RHOF ROSSER.
YIELDS IN RHOF ROCKWOOD COMPARABLE,

Last revised August 20, 2014

pecies	Animal Category/Operation type	N (lb/year)	P2O5 (lb/year)
	0	(ID) year)	(ib) year)
igs	Gestating Sow	0	0
	Nursing Sow	0	0
	Nursing Litter	0	0
	Live Cull Sows	0	0
	Bred Gilts		
	Gilts	0	0
	Boars	0	0
	Weanlings	0	0
	Growers/finishers	0	0
	Sows, farrow to 5 kg	0	0
	Sows, farrow to 23 kg	0	0
	Sows, farrow to finish	0	0
leef	Mature Cows (>2 years old)	0	0
	Bred Heifer (14 mo - 2 years)	0	0
	Replacement Heifers (7 mo-14 mo)	0	0
	Unweaned Calves (0-7 mo)	0	0
	Bulls	0	0
	Mature Cows and Bred Heifers, plus associated livestock	0	0
	Feedlot Cattle - long keep	0	0
	Feedlot Cattle - short keep	0	0
	Backgrounders - pasture	0	0
	Backgrounders - confined	0	0
Dairy	Lactating cow	0	0
	Dry cow	0	0
	Calf, 0-3 months	0	0
	Calf, 4-13 months	0	0
	Replacements, >13 months	0	0
	Mature Cows, plus assoc livestock	0	0
Sheep	Ewes	0	0
	Replacement Ewes	183831	109141
	Rams	0	0
	Lambs	0	0
	Ewes, plus assoc livestock	0	0
	Feeder	0	0
Chickens	Broilers	0	0
Cinckens	Broiler Breeder Pullets	0	0
	Broiler Breeder Hens	0	0
Louises	Layer Pullets	0	0
Layers	Layer Hens	0	0
	Breeder Pullets	0	0
	Breeder Hens	0	0
Tunkous	Broiler Hens (0-9 wks)	0	0
Turkeys	Hens (0-11 wks)	0	0
	Heavy Hens (0-14 wks)	0	0
	Light Toms (0-12 wks)	0	0
	Toms (0-13 wks)	0	0
	Heavy Toms (0-15 wks)	0	0
	Breeding Hen Growers (0-30 wks)	0	0
		0	0
	Breeding Hens (30-60 wks)	0	0
	Breeding Tom Grower (0-18 wks)	0	0
	Breeding Tom Grower (0-30 wks)	0	0
	Breeding Tom (30-60 wks)	tal 18383	1 10914

Be sure all livestock species on your farm are represented in this table, not just the livestock in the proposed expansion.

Nutrients Excreted	lbs
Nitrogen	183831
P205	109141
Crop Nutrient Use	lb/ac
Nitrogen Uptake	139.7
P2O5 Removal	40.6
Land Base Requirements	acres
Acres for Nitrogen Uptake	1316
Acres for 2 x P2O5 Removal	1343
Acres for 1 x P2O5 Removal	2686

sufficient suitable land to balance phosphorus over the long-term (one times crop P_2O_5). Cunder the Hog Production Pilot Project, pig operations must also demonstrate enough land to balance phosphorus over the long-term (one times crop P_2O_5). Crop Rotation Table attached Manitoba Agriculture's Land Base Calculator attached
8.9 Land Base Requirement Summary
By comparing the total suitable land available for manure application with the land required for manure application, state whether sufficient suitable land for manure application:
☐ has not been identified
has been identified to meet nitrogen utilization
has been identified for two times the crop removal rate of phosphorus

8.10 Long-Term Environmental Sustainability

The Government of Manitoba has included phosphorus as a nutrient by which applications of manure, synthetic fertilizer and municipal waste sludge to agricultural lands may be limited.

has been identified for one times the crop removal rate of phosphorus (for pig operations and operations in "certain areas" [i.e. Hanover and La Broquerie])

Over the short-term for fields with low phosphorus, regulations allow manure to be applied to meet the nitrogen requirements of the crop. This often results in over- application of phosphorus and a build-up of phosphorus in soils. When soil test phosphorus levels reach 60 ppm Olsen P, manure application rates must consider how much phosphorus will be removed in the harvested portion of the crop. At 60 ppm, but less than 120 ppm Olsen P, the amount of phosphorus that can be applied cannot exceed twice (two times) what the crop can remove in order to slow the build-up of soil phosphorus. Once soil test phosphorus levels reach 120 ppm Olsen P, applications of phosphorus are restricted to no more than what the crop can remove (one times) in order to stop further soil test phosphorus build-up. At 180 ppm Olsen P, no additional phosphorus may be applied.

It should be noted that soil-test phosphorus levels of 60 ppm Olsen P or greater are agronomically very high and at these levels most crops will not benefit from additional phosphorus beyond starter phosphorus. As phosphorus levels build up in soils, the concentration of phosphorus in runoff to waterways increases.

Therefore, to remain environmentally sustainable over a long-term planning horizon of 25 years or more, phosphorus applications from applied manure and other nutrient sources such as commercial fertilizers must be balanced with crop removal to avoid further build-up in soils. Consequently, sufficient land must be available in relatively close proximity to the operation so that manure can be applied at no more than one times the crop removal rate.

I acknowledge that up to 1964 acres (one times crop P_2O_5 removal from table above) may be required for the long term environmental sustainability of the operation.
9.0 Mortalities (Dead Animal) Disposal
The <u>Livestock Manure and Mortalities Management Regulation</u> establishes requirements for the use, management and storage of livestock mortalities in agricultural operations. This helps ensure livestock mortalities are handled in an environmentally sound manner. Winter application, between November 10 of one year and April 10 of the following, of composted mortalities is prohibited.
Type of Disposal: Rendering Composting Burial Incineration (in approved incinerator only)
Does the proposal include a permanent site for composting mortalities? ✓ Yes □ No
If yes, a permit to construct a manure treatment facility is required if the composting process utilizes a substantial amount of manure (>15% by weight) as a primary substrate. Please contact Manitoba Sustainable Development at (204) 945-5081 for more information.
9.1 Mass Mortalities
A plan for mass mortalities is in place
What steps will be taken in the case of mass moralities?
Due to the various causes of mass mortality MB sustainable
Development and MAFRD will be contacted to determine
the most appropriate means of disposal. Soil conditions on site would facilitate burial if required. Alternately, disposal at approved landfill would be utilized.

10.0 Project Site Description: Land Use Planning Considerations

For assistance contact your Community and Regional Planning Regional Office.

10.1 Development Plan and Zoning Bylaw

The Planning District or Municipal Development Plan and Zoning By-law adopted under <u>The Planning Act</u>, set policy and regulations for the use and development of land. A proposed livestock operation must comply with the requirements of both documents. In the absence of such documents, the <u>Provincial Planning Regulation</u> under <u>The Planning Act</u> applies.

10.2 Development Plan

Every Development Plan must contain a livestock operation policy (LOP) that identifies areas where new or expanded livestock operations may be allowed. It must also set general standards for the location and setback of livestock operations. Identifying the Development Plan's land use designation and policies (for the planning district or municipality that affect the site) will help confirm the project site's compliance. The Development Plan designations for the spread fields (if something other than agricultural) will indicate the potential loss of the fields in the future due to possible development.

Table 10-1: Development Plan

Name of Planning District	South Interlake Planning Distric
Development Plan by-law number	03/10
Land use designation of project site	"A" Agricultural Rural Area
Livestock operation policies – quote supportive policy numbers	6a, 6b, 6f
Other Development Plan policies – quote supportive policy numbers	
Non-supportive Development Plan policies	

The Development Plan livestock operation policies support the size and location of the proposed operation.

The Development Plan designations support the long term use of the proposed spread fields.

10.3 Zoning By-law

Identifying the zoning for the project site, the proposed spread fields and the related zoning provisions, helps determine the project's compliance and the minimum separation distances needed between the operation and property boundaries and other natural features and land uses. The Zoning By-law contains specific regulations that govern location and setback of livestock operations.

Identify the minimum project site requirements stated in the Zoning By-law.

Table 10-2: Zoning By-law

	Project Site Dimensions	Minimum Zoning By-Law Site Requirements
Minimum Site Area	80 acres	80 acres
Minimum Site Width	1320 ft,	600 ft
Minimum Front Yard	707 ft.	125 ft
Minimum Side and Rear Yard	288 ft.	25ft

If any project (front, side or rear) yard site dimensions are less than the Zoning Bylaw minimum, a Variation Order from the Municipality will be required.

10.4 Separation Distances (Zoning By-law or Provincial Planning Regulation)¹¹

Using the proposed size of the operation (see <u>Animal Units Calculator</u>) and the type of animal housing and manure storage facility, complete the following table.

Indicate the distance from:

A. earthen manure storage facility OR B. feedlot and

C. animal confinement facility OR D. non-earthen manure storage facility...

Table 10-3: Separation Distances

to the following land use features (if	distance requi By-law or Pro Regulation	imum separation red in the Zoning ovincial Planning (If applicable) opriate box(es)	the minimo distance requ By-law or Pro	ature is less than um separation ired in the Zoning ovincial Planning ulation
applicable)	□ A □ B	ॼ c □ b	Provide actual distance	Provide location or name of feature (e.g. Red River)
Residence/ dwelling		1148ft	900 ft	Residence SE27-12-2E
Designated area 12(non- agricultural)		6135 ft	15,680 ft	Stony Mountain
Livestock operation	N/A			
Other significant features/land uses	n/A			

In cases where minimum separation distances are not stated in the Zoning By-law or Development Plan, the minimum separation distances in the Provincial Planning Regulation apply. If any separation distance is less than the Zoning By-law minimum, a Variation Order will be required from the Municipality.

Indicate on a Land Use and Spread Field Map (See Land Use and Spread Field Map Example 13):

- a) location of the project site, location and ownership of spread fields
- b) land uses and significant features including dwellings
 - i) within a 1 mile radius of the project site
 - ii) within and adjacent to each spread field.

10.5 Buffer Area from Crown Lands

Indicate in the table below if the proposed <u>livestock operation</u> (project site and spread fields) is located **within 1 mile** of any designated parcel of Crown land which would include: Provincial Park, Wildlife Management Area, Ecological Reserve, Provincial Forest, and Wildlife Refuge/Sanctuary. If applicable, also indicate the name of the Designated Crown Land.

Please complete the following table.

Table 10-4: Buffer Areas

Type of Designated Crown Land	Distance from perimeter of Designated Crown Land	Name of Designated Crown Land (e.g. Spruce Woods Provincial Park)
Provincial Park	☐ 1 mile or less ☐ Greater than 1 mile	Birds Hill Park
Wildlife Management Area	☐ 1 mile or less ☑ Greater than 1 mile	Oak Hammock Marsh
Ecological Reserve	☐ 1 mile or less ☑ Greater than 1 mile	Oak Hammock Marsh
Provincial Forest	☐ 1 mile or less ☑ Greater than 1 mile	Birds Hill Park
Wildlife Refuge/Sanctuary	☐ 1 mile or less ☑ Greater than 1 mile	Oak Hammock Marsh

If any Crown land parcel is to be utilized as part of the proposed planned works where the proposed works will involve the installation of infrastructure (e.g., pipe/hose) that will be placed on the surface of the land, the appropriate Crown land disposition may be required (e.g., General Permit/Work Permit¹⁴). The proponent is encouraged to contact the Regional Lands Manager with Manitoba Sustainable Development for further discussion. Contact the Crown Lands and Property Agency at http:\clp.gov.mb.ca or toll free at 1-866-210-9589 or 1-204-239-3510.

10.6 Setback Distances

Use the following table to indicate setback distances, as required under the <u>Livestock Manure</u> and <u>Mortalities Management Regulation</u> (M.R. 42/98).

Table 10-5: Setback Distances

Feature	Structures	Minimum setback distance required (m)	Actual Setback distance (m)	Provide location or name of feature (e.g. Red River)
	Manure storage facility	100 m	62.8m existing	runoff retention porc
Surface watercourses,	Field storage	100 m	> 100m	municipal drainage
sinkholes, spring or well	Composting site	100 m	>100m	well
	Confined livestock area	100 m	62.8m existing	side road ditch
Accepted the State of the State	Manure storage facility	100 m	62.8m existing	remoff retention pond
Property Line	Composting site	100 m	> 100m	all property lines
	Confined livestock area	100 m	62.8m existing	west property line

If any setback distances have not been met, please provide explanation below:

Existing runoff retention pond & feedlot constructed within required setback distance to water courses and property lines prior to requirement for these regulatory setbacks. Proposed additions will meet required setbacks where practical to maintain functionality of facility. Where setback can not be met request for variance will be made.

11.0 Truck Haul Routes and Access Points¹⁵

One consideration with new or expanding livestock operations is the potential impact on existing public roads (municipal and provincial), access and the need for improvements or mitigation. Complete the following table.

Table 11-1: Truck Haul Routes and Access Points

	Number of	d Average Times per cessing	site v Left	ss from will mai or Righ Please cl	nly req t Hand	uire a Turn	site v Left	ss onto I will main or Right Please ch	nly req t Hand	uire a Turn
Vehicle Type	Provincial Trunk Highway		Provincial Trunk Highway (PTH)		Provincial Road (PR)		Provincial Trunk Highway (PTH)		Provincial Road (PR)	
	(PTH)		LEFT	RIGHT	LEFT	RIGHT	LEFT	RIGHT	LEFT	ne vincial
Truck	2		V					V		
Tractor Trailer	2		✓					~		
Other, specify	4		V ₂	1/2			1/2	V2		

employee traffic

Identify what roads and access points will be used for the proposed operation? (See <u>Truck Haul</u> <u>Routes and Access Points Map</u> for an example).

Truck Haul Routes and Access Point Map attached

12.0 Conservation Data Centre Report

A Conservation Data Centre Report must be requested and the response attached to this site assessment. The request may be submitted electronically at: www.gov.mb.ca/conservation/cdc.

Were rare species identified in the Conservation Data Centre	Report?
☐ Yes	₩ No



Peter Grieger <peter.southmaneng@gmail.com>

Canada Sheep & Lamb Farms Ltd.

1 message

Friesen, Chris (SD) < Chris.Friesen@gov.mb.ca>
To: "peter@southmaneng.com" < peter@southmaneng.com>

Wed, Oct 19, 2016 at 9:05 AM

Peter

Thank you for your information request. I completed a search of the Manitoba Conservation Data Centre's rare species database and found no occurrences at this time for your area of interest.

The information provided in this letter is based on existing data known to the Manitoba Conservation Data Centre at the time of the request. These data are dependent on the research and observations of CDC staff and others who have shared their data, and reflect our current state of knowledge. An absence of data in any particular geographic area does not necessarily mean that species or ecological communities of concern are not present; in many areas, comprehensive surveys have never been completed. Therefore, this information should be regarded neither as a final statement on the occurrence of any species of concern, nor as a substitute for on-site surveys for species as part of environmental assessments.

Because the Manitoba CDC's Biotics database is continually updated and because information requests are evaluated by type of action, any given response is only appropriate for its respective request. Please contact the Manitoba CDC for an update on this natural heritage information if more than six months pass before it is utilized.

Third party requests for products wholly or partially derived from Biotics must be approved by the Manitoba CDC before information is released. Once approved, the primary user will identify the Manitoba CDC as data contributors on any map or publication using Biotics data, as follows as: Data developed by the Manitoba Conservation Data Centre; Wildlife & Fisheries Branch, Manitoba Sustainable Development.

This letter is for information purposes only - it does not constitute consent or approval of the proposed project or activity, nor does it negate the need for any permits or approvals required by the Province of Manitoba.

We would be interested in receiving a copy of the results of any field surveys that you may undertake, to update our database with the most current knowledge of the area.

If you have any questions or require further information please contact me directly at (204) 945-7747.

Chris Friesen
Coordinator
Manitoba Conservation Data Centre
204-945-7747
chris.friesen@gov.mb.ca
http://www.manitoba.ca/conservation/cdc/

----Original Message-----

From:

Sent: October-17-16 3:27 PM To: Friesen, Chris (SD)

Subject: WWW Form Submission

Below is the result of your feedback form. It was submitted by WWW Information Request () on Monday, October 17, 2016 at 15:26:45

DocumentID: Manitoba_Conservation

Project Title: Canada Sheep & Lamb Farms Ltd.

Date Needed: 2016/10/18

Name: Peter Grieger

Company/Organization: South-Man Engineering

Address: 15-1599 Dugald Rd.

City: Winnipeg

Province/State: Manitoba

Phone: (204) 668-9652

Fax: (204) 668-9204

Email: peter@southmaneng.com

Project Description: The information will be used to determine the impacts on species by a proposed livestock operation. Currently there is a beef feedlot that is intended to be converted to sheep housed within confinement facilities.

Information Requested: Would like to know if there are any species at risk or endangered in region that may be impacted by the livestock operation.

Format Requested: Microsoft Word Doc.

Email

Location: W 1/2 of SW 27-12-2E in the RM of Rosser.

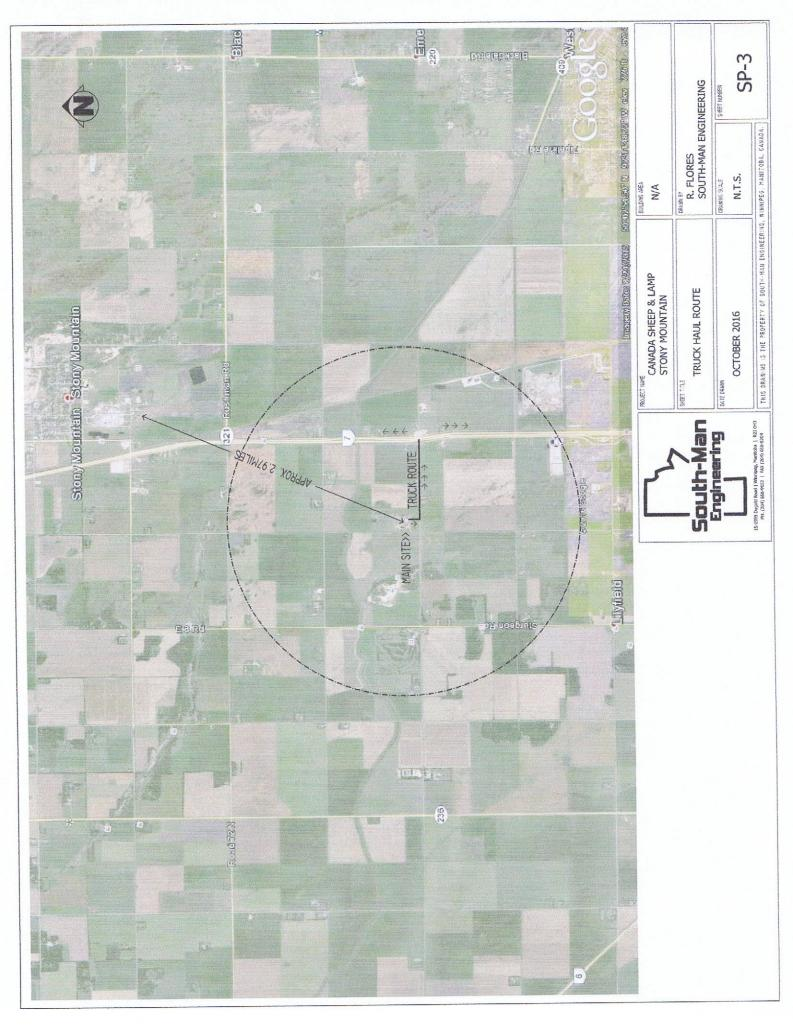
Area of development would encompass the full 80 acres.

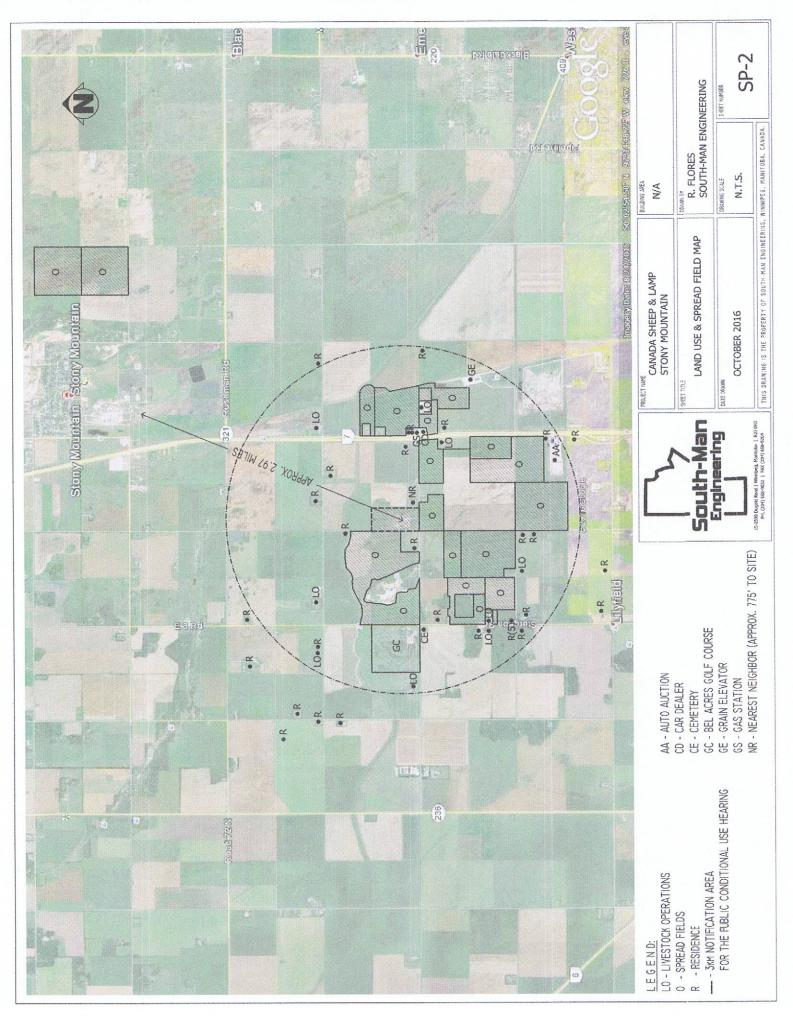
action: Submit

13.0 Supporting Documents

Check the supporting documents included in this submission:

	V	Contact Information and Privacy and Publication Notice
	V	Location Map (shows proposed project within rural municipality)
	V	Project Site Plan (proposed operation showing current and proposed structures)
	V	Animal Units Calculator
	V	Water Requirement Calculator
N/A		Dairy Barn Water Requirement Estimator
		Manure Production Calculator (Estimated calculator does not include shee
N/A	parameter.	Existing and Proposed Manure Storage Facility Dimension Tables (if applicable)
N/A		Manure Treatment Supporting Documentation (if applicable)
	V	Manure Application Field Characteristics Table
	V	Crop Rotation Table
	V	Recent manure application field soil sample results (Olsen Phosphorus – ppm at 0-6 inch depth)
	V	Manitoba Agriculture Land Base Calculator
N/A	onl	Letter from the Manitoba Pork Council under the Hog Production Pilot Protocol (pigs y)
	V	Land Use and Spread Field Map (location and ownership of operation, location and distance to non-agricultural uses, development plan designation, zoning for project site and spread fields)
	V	Truck Haul Routes and Access Points Map (with routes and access points on municipal/provincial roads and/or provincial trunk highways)
	V	Response from the Conservation Data Centre
		Other, please specify:





14.0 Additional Information:

Please include any additional information you deem necessarily in order for the Technical Review Committee to review your proposal.

The proposed application involves the conversion
of an existing 2500 hd cattle feedlot (1923 AU)
to facilitate a 21,153 hd ewe replacement facility
(1923 AU). Consequently there will be no change
in animal units.
To facilitate the number of animals proposed
the footprint of the facility will need to be
increased. This increase will be coordinated
through MB Sustainable Development as a permit
for a confined livestock area is applicable.
Sufficient landbase has been identified for
manure application to meet the nitrogen and
2 x phosphorus application rates. Additional
land is also available in the future in the
event that phosphorus levels in the soil are
found to be increasing beyond acceptable levels.
Completely covered pen areas will mitigate potential
environmental hazards associated with feedlot runoff.

15.0 Declaration

required supp	porting Documents, are accurate and complete to my knowledge.	8
Date:	Zo16/10/29 (YYYY/MMM/DD)	
Name:	Peter Grieger (Please Print Clearly)	
Signature:	PLD:	

If a plan is required, the proponent may attach the acceptance letter from the director of Manitoba Sustainable Development in an appendix to the Site Assessment as supporting documentation, demonstrating compliance with section 12.2(1) of the Livestock Manure and Mortalities Management Regulation (M.R. 42/98). For more information, contact Manitoba Sustainable Development at (204) 945-4384.

¹¹" Agricultural operations are a source of traffic, noise, dust and odours. One of the key elements to successful siting of a livestock operation is to observe appropriate separation distances between potentially conflicting land uses. This is particularly important for the effective dispersion and dilution of odours from pig production facilities. When deciding where to build a new livestock operation, it is best to choose a site with as few neighbours as possible."

Section 6.2 Setbacks and Other Steps to Avoid Conflicts - Farm Practice Guidelines for Pig Producers in MB (April 2007)

Identifying the distance to the nearest land use features such as a neighbouring agricultural operation or non-agricultural designated uses (such as residential or recreational designated areas in the Development Plan), sensitive areas such as wildlife management areas or critical habitat, individual dwellings and various water bodies and drains

¹ Identifying the location of the project is needed to determine the compliance with zoning and other by-laws. The inclusion of a location map helps to identify the project site within the municipality.

² Indicating if the operation is new or expanding helps determine what regulation requirements are needed to be met for the proposal.

³ The regulatory requirements such as municipal by-laws and provincial regulations will vary with type and size of a livestock operation.

⁴ The regulatory requirements such as provincial regulations will vary with the type of housing.

⁵ Confined livestock areas most commonly refer to outdoor, open livestock facilities such as beef feedlots or cowcalf operation facilities ("open confined livestock areas"). The LMMMR includes covered structures, open to the elements, used for the rearing of livestock that feature a floor design that constitutes an effective water barrier, such as concrete ("Covered Confined Livestock Areas"). For example biotech shelters for feeder pig production and hoop structures.

⁶ The site plan is needed to ensure that required yard and other requirements can be met. Noting other features such as dwellings, shelterbelts, water source locations, drainage patterns, access points and the property dimensions enable the applicant to ensure proper site planning and sufficient separation distances between features to meet provincial regulations.

⁷ The province regulates the use of surface and ground water. Identifying the source of water will be required for resource management and licensing purposes.

⁸ A water well log is a report completed by the well driller after the construction of the well. Copies of the report are left with the well owner, the well drilling contractor and the Water Science and Management Branch of Manitoba Sustainable Development. Water well logs provide useful information on the geology of the well site and can be used to assess the potential vulnerability of the site to groundwater contamination.

⁹ The Province regulates the use of surface and ground water. Identifying the amount of water needed will be required for resource management and licensing purposes.

¹⁰New or expanding livestock operations **in certain areas** must have access to additional lands suitable for the application of livestock manure located within a reasonable distance, in the opinion of the director of Manitoba Sustainable Development. Reasonable distance is considered to be within a 10 mile radius of the operation for liquid manure. If land is identified beyond the 10 mile radius, a producer must submit a plan to the director of Manitoba Sustainable Development for approval describing the action taken and proposed to be taken to achieve and maintain soil phosphorus levels below 60 ppm.

enable the applicant to ensure that minimum separation distances are maintained between those various uses and the proposed animal confinement facility and manure storage facilities.

Any clearing activity, related construction activity, or works associated with the manure spreading application will also require the appropriate permitting under applicable legislation (e.g., The Crown Lands Act, The Forestry Act etc. Please contact the Regional Lands Manager or Conservation Officer for additional information.

¹²Is an area identified on a Development Plan Map based on its current or future use?

¹³ The mapping of the project site, neighbouring designated residential areas, individual residences and surface water features enables the applicant to describe the geographic setting and general suitability of the area for the project. This may also assist the applicant in determining appropriate setbacks for field storage of manure, composting manure, and composting mortalities. By identifying a 3-kilometer area around the project site, the applicant is made aware of all land owners that will be notified regarding the public Conditional Hearing that will take place as part of the review process.

¹⁴ If undesignated Crown lands will be used for manure spreading purposes; including the laying of pipe, including draglines, or clearing activity, it will require the proponent to obtain a Crown Lands General Permit disposition that will authorize the use and access of the subject Crown Land(s).

¹⁵Identifying truck haul routes and access points on municipal and Provincial Roads and/or Provincial Trunk Highways assists the province and municipality in planning and identifies any potential required access permits. The information also allows other stakeholders to determine potential impacts on existing roads and adjacent land uses.