

Hydrologic Forecast Centre - Manitoba Transportation and Infrastructure

| Last Reading Date | Red River Main Flows and Levels | | |
|-------------------|--|------------|--------------|
| | Hydrometric Stations | Flow (cfs) | Level (feet) |
| 28-Apr-24 | Red River at Emerson | 3,822 | |
| 28-Apr-24 | Red River near Ste. Agathe | 4,445 | |
| 28-Apr-24 | Red River at James Ave | | 734.07 |
| 28-Apr-24 | Red River at James Ave - Datum 727.57 ft | | 6.50 |
| 28-Apr-24 | Red River at Selkirk | 16,478 | |
| 28-Apr-24 | Pembina River near Windygates | 152 | |
| 28-Apr-24 | Roseau River near Dominion City | 458 | |

Note: Please go to the next pages to view the historical and current flow hydrographs for these rivers

* Flow and level readings could be ice affected

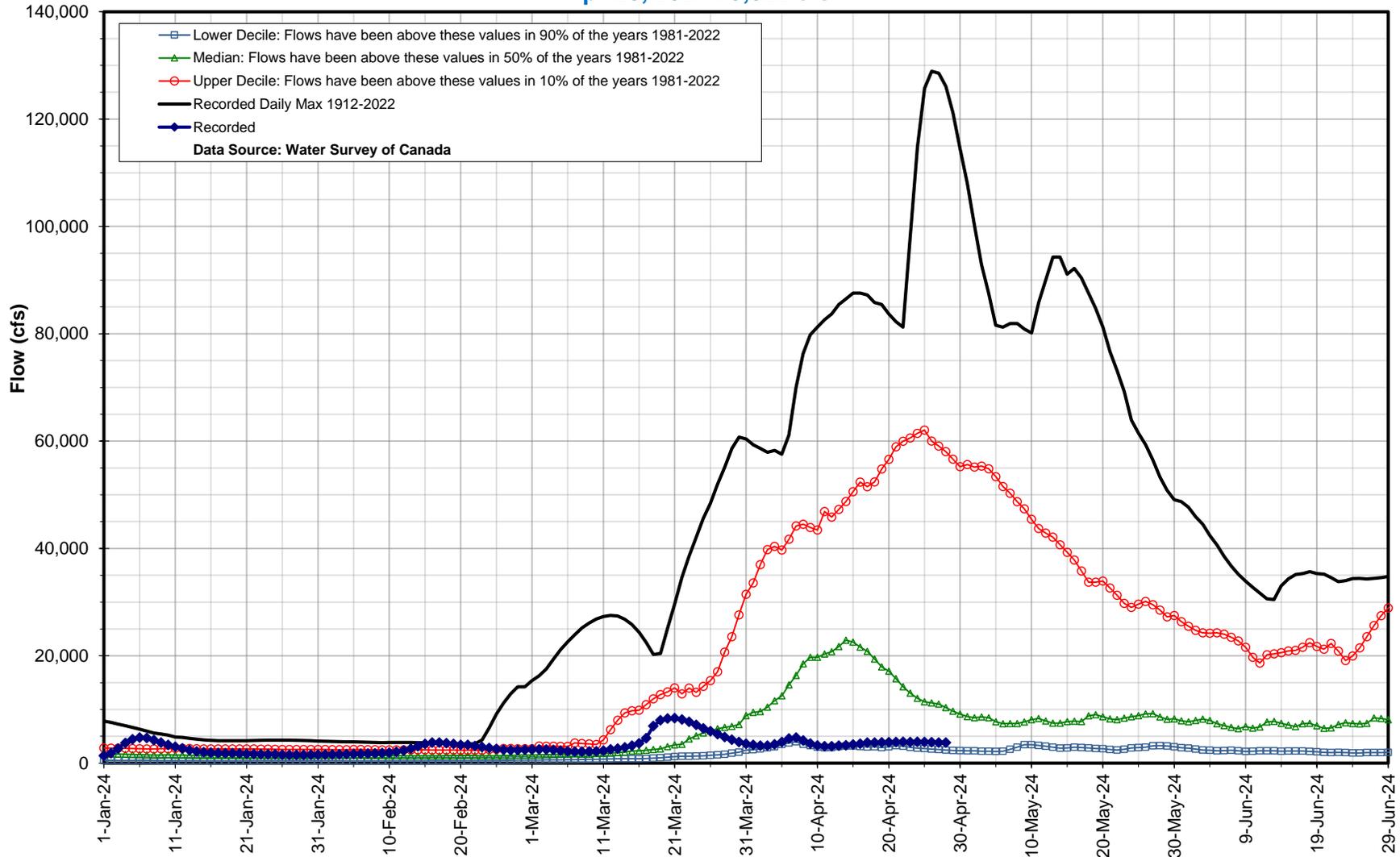
* Real-time flow and level data is provisional and subject to change. Data provided by Water Survey of Canada/Environment Canada

Hydrologic Forecast Centre - Manitoba Transportation and Infrastructure

Red River at Emerson

Apr 28, 2024 : 3,822 cfs

050C001

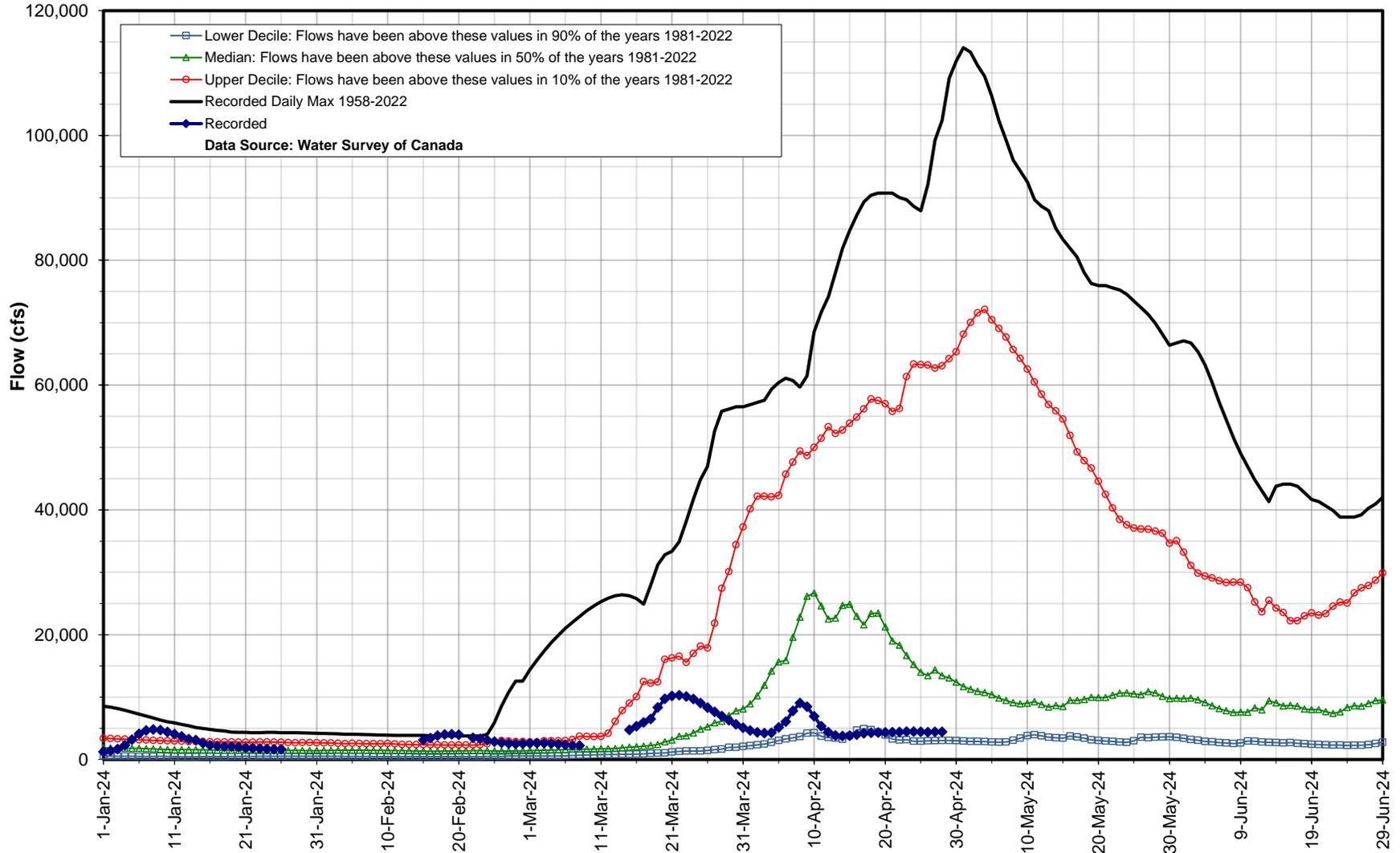


Hydrologic Forecast Centre - Manitoba Transportation and Infrastructure

Red River near Ste. Agathe

Apr 28, 2024 : 4,445 cfs

05OC012

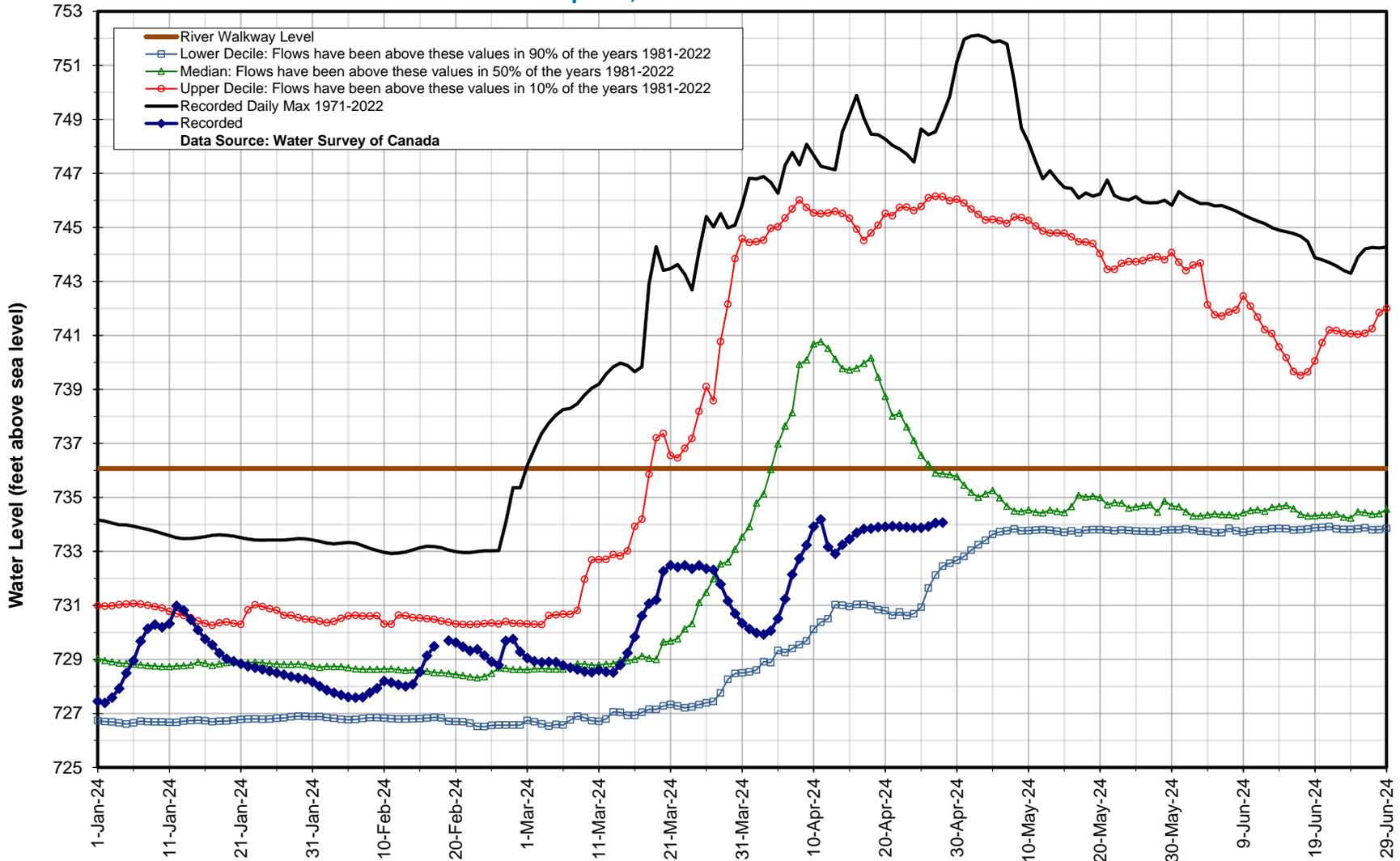


Hydrologic Forecast Centre - Manitoba Transportation and Infrastructure

Red River at James Avenue

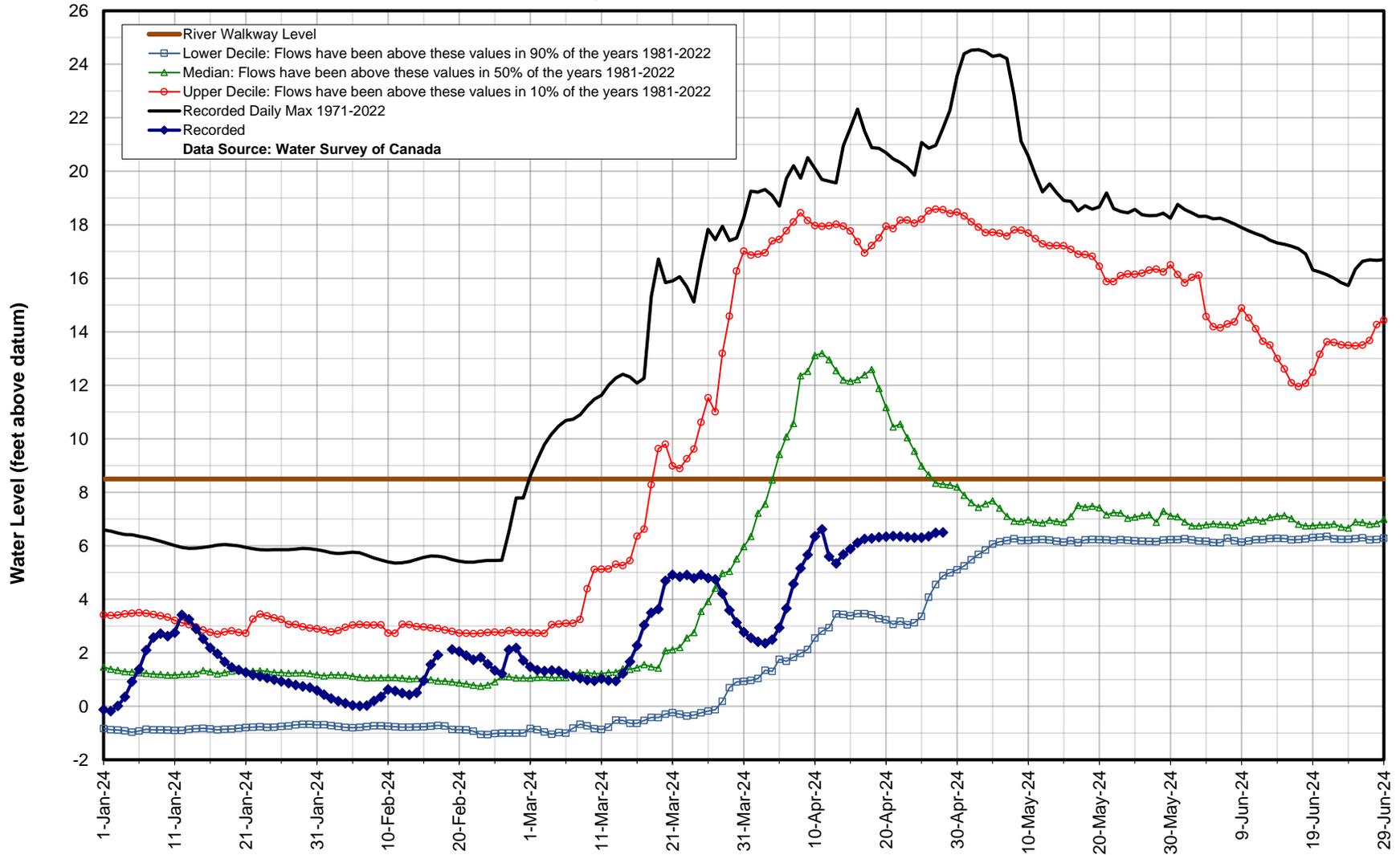
Apr 28, 2024 : 734.07 ft

050J015



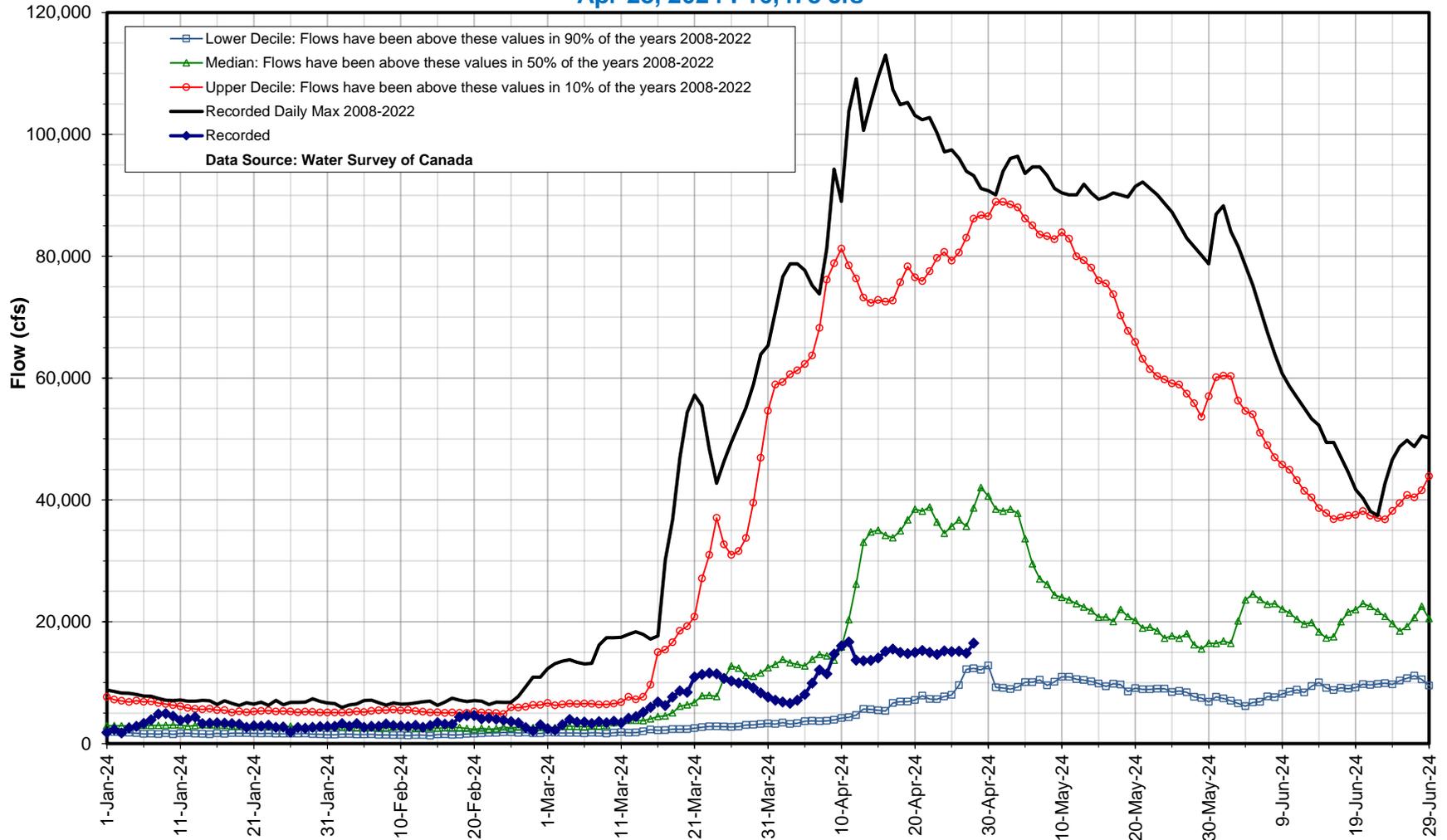
Hydrologic Forecast Centre - Manitoba Transportation and Infrastructure
Red River at James Avenue (Datum 727.57 ft)
Apr 28, 2024 : 6.5 feet

050J015



Red River at Selkirk
Apr 28, 2024 : 16,478 cfs

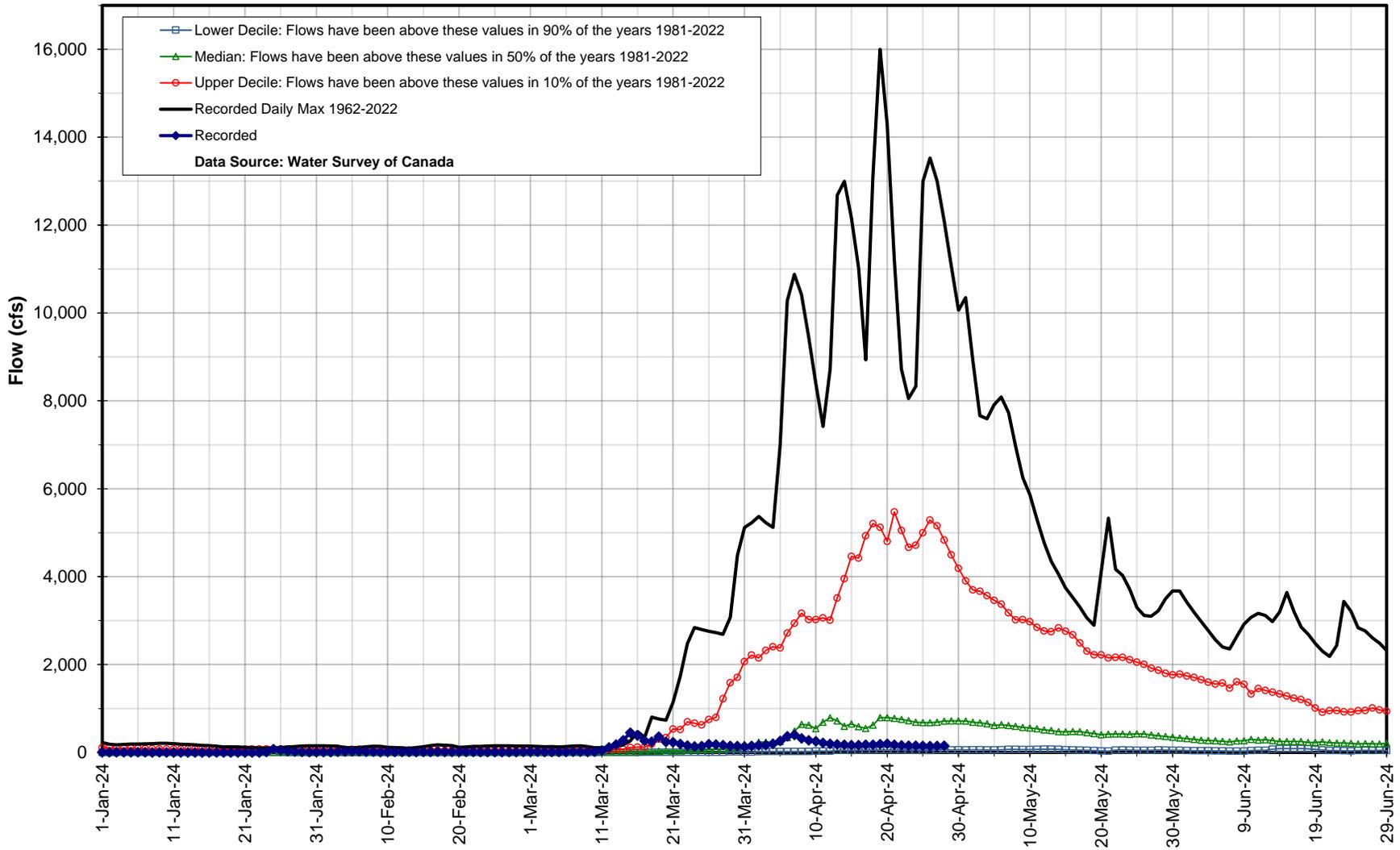
050J005



Pembina River near Windygates

Apr 28, 2024 : 152 cfs

050B007



Hydrologic Forecast Centre - Manitoba Transportation and Infrastructure

Roseau River near Dominion City

Apr 28, 2024 : 458 cfs

05OD001

