

EXISTING PROPERTY LINE PROPOSED PROPERTY LINE RETAINING WALL PROPOSED CULVERT

CONCRETE GRAVEL ASPHALT MULTI-USE TRAIL DIRECTION OF DRAINAGE ROAD CLOSURE



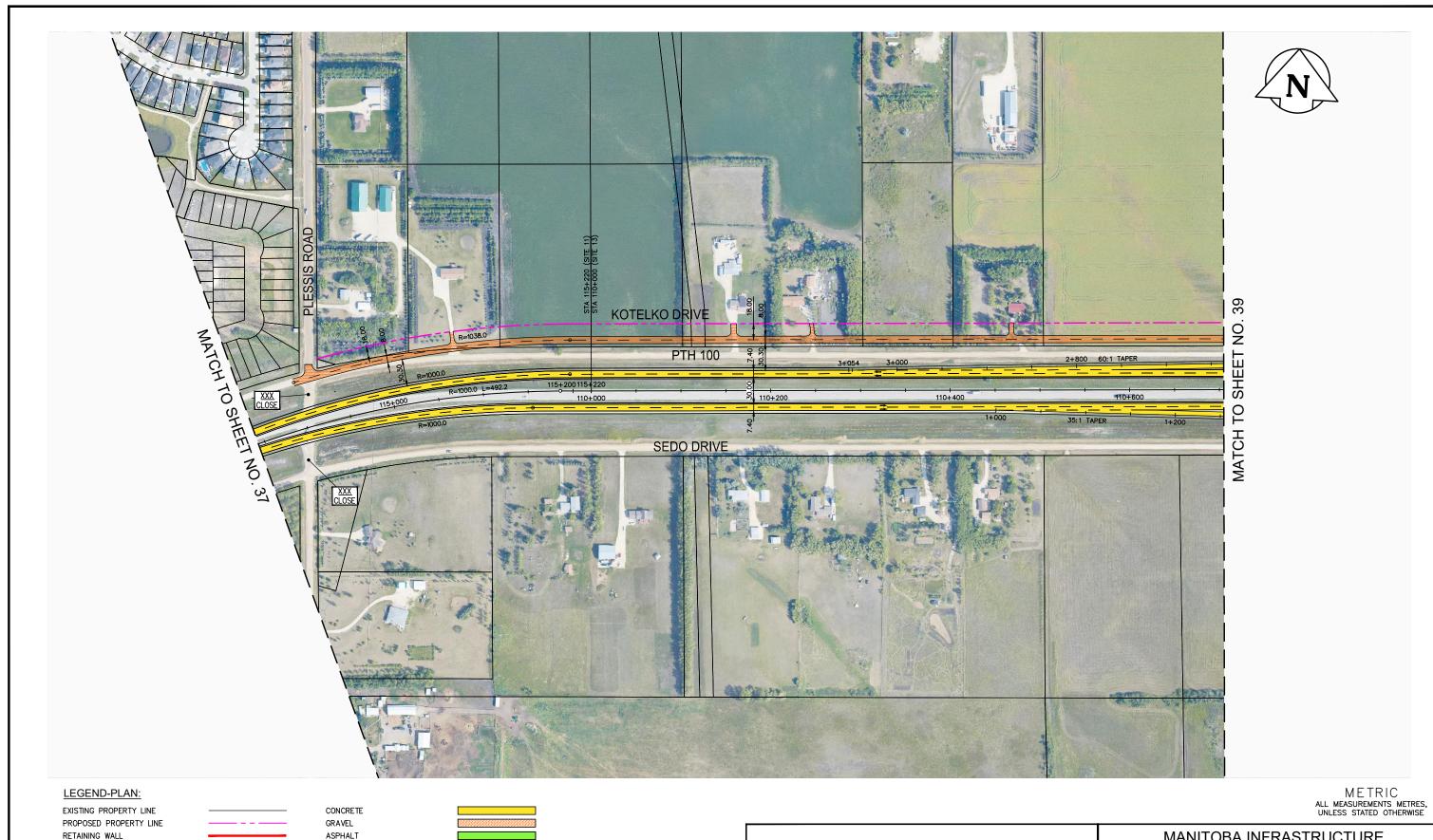


WSP Canada Group Limited Suite 111 - 93 Lombard Ave Winnipeg, MB R3B 3B1 t. 204.943.3178 f. 204.943.4948 www.wsp.com

## MANITOBA INFRASTRUCTURE SOUTH PERIMETER HIGHWAY DESIGN STUDY INITIAL STAGE PLANS PTH 100

SCALE: DWG. No. SHEET. No. DATE: 1:4000 20-06-26 INT-100-A 37 OF 42

NOTE:
These design documents are prepared solely for the use by the party with whom the design professional has entered into a contract and there are no representations of any kind made by the design professional to any party with whom the design professional has not entered into a contract.



PROPOSED CULVERT

NOTE:
These design documents are prepared solely for the use by the party with whom the design professional has entered into a contract and there are no representations of any kind made by the design professional to any party with whom the design professional has not entered into a contract.

-----

MULTI-USE TRAIL

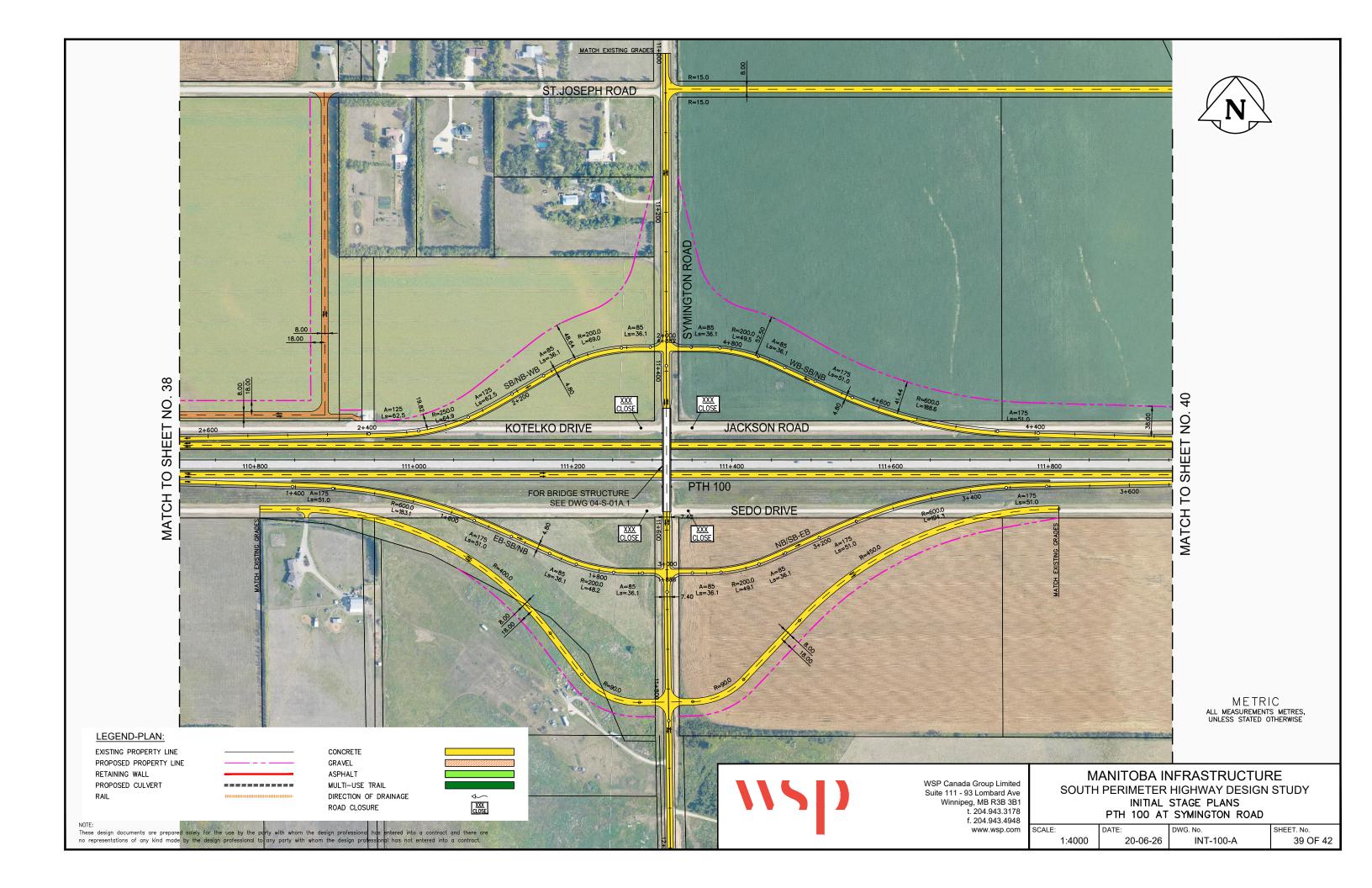
ROAD CLOSURE

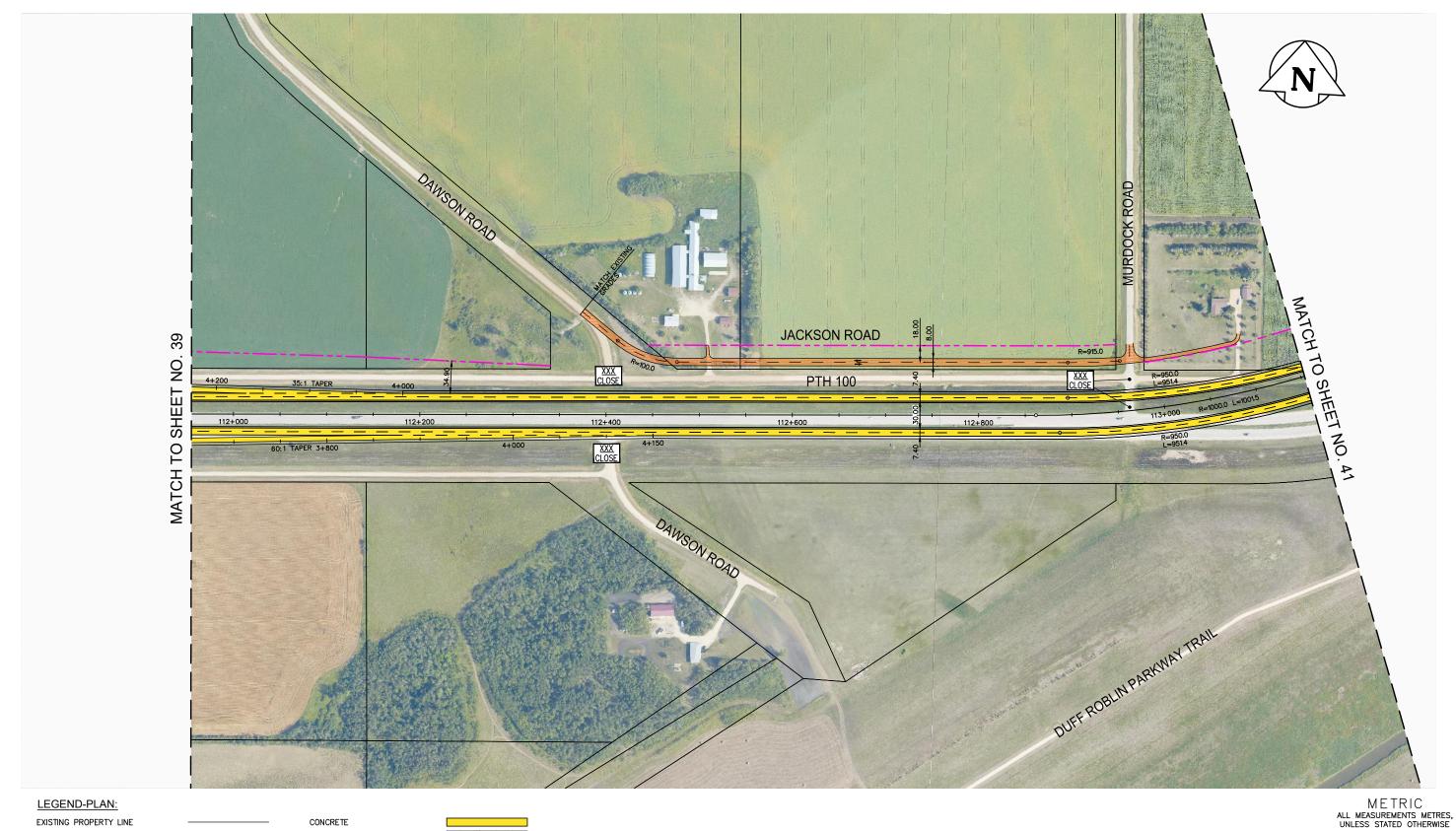
DIRECTION OF DRAINAGE

WSP Canada Group Limited Suite 111 - 93 Lombard Ave Winnipeg, MB R3B 3B1 t. 204.943.3178 f. 204.943.4948 www.wsp.com

## MANITOBA INFRASTRUCTURE SOUTH PERIMETER HIGHWAY DESIGN STUDY INITIAL STAGE PLANS

PTH 100 SCALE: DWG. No. SHEET. No. DATE: 1:4000 20-06-26 INT-100-A 38 OF 42





EXISTING PROPERTY LINE PROPOSED PROPERTY LINE RETAINING WALL PROPOSED CULVERT

-----

CONCRETE GRAVEL ASPHALT MULTI-USE TRAIL DIRECTION OF DRAINAGE ROAD CLOSURE





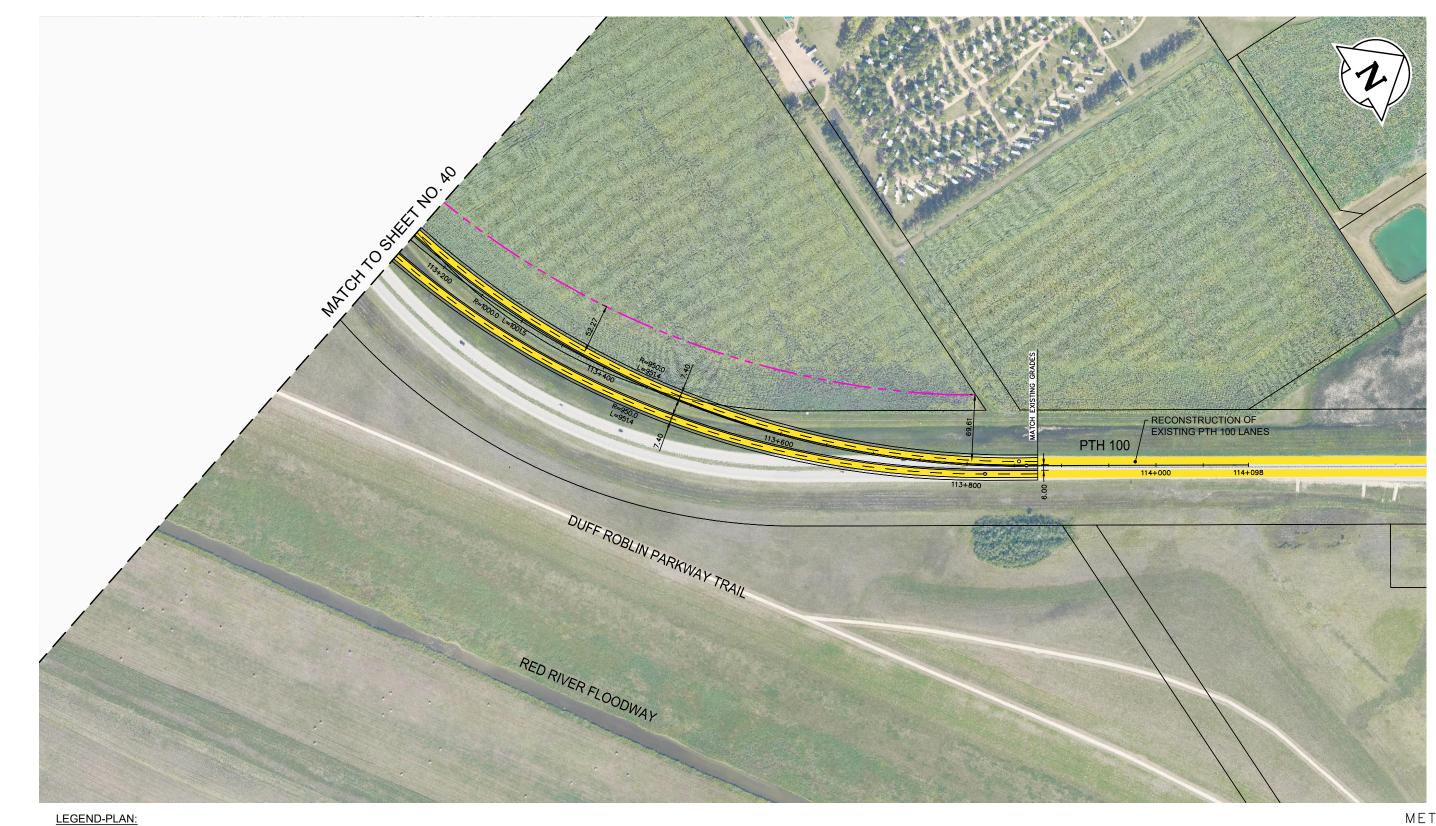
WSP Canada Group Limited Suite 111 - 93 Lombard Ave Winnipeg, MB R3B 3B1 t. 204.943.3178 f. 204.943.4948 www.wsp.com

## MANITOBA INFRASTRUCTURE

SOUTH PERIMETER HIGHWAY DESIGN STUDY INITIAL STAGE PLANS PTH 100 AT DAWSON ROAD

SCALE: DATE: DWG. No. SHEET. No. 1:4000 20-06-26 INT-100-A 40 OF 42

NOTE:
These design documents are prepared solely for the use by the party with whom the design professional has entered into a contract and there are no representations of any kind made by the design professional to any party with whom the design professional has not entered into a contract.



EXISTING PROPERTY LINE PROPOSED PROPERTY LINE RETAINING WALL PROPOSED CULVERT

CONCRETE GRAVEL ASPHALT MULTI-USE TRAIL DIRECTION OF DRAINAGE ROAD CLOSURE





WSP Canada Group Limited Suite 111 - 93 Lombard Ave Winnipeg, MB R3B 3B1 t. 204.943.3178 f. 204.943.4948 www.wsp.com

METRIC
ALL MEASUREMENTS METRES,
UNLESS STATED OTHERWISE MANITOBA INFRASTRUCTURE

SOUTH PERIMETER HIGHWAY DESIGN STUDY INITIAL STAGE PLANS PTH 100 AT FERMOR AVENUE (PTH 1 EAST)

SCALE: DATE: SHEET. No. DWG. No. 1:4000 20-06-26 INT-100-A 41 OF 42

NOTE:
These design documents are prepared solely for the use by the party with whom the design professional has entered into a contract and there are no representations of any kind made by the design professional to any party with whom the design professional has not entered into a contract.

