


2022-2024 Operating Plan Forest Management Licence #3 Louisiana-Pacific Canada Ltd

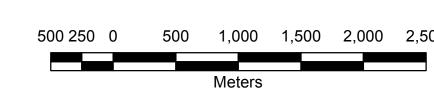
SWAN LAKE Operating Area



Louisiana-Pacific Canada Ltd.
Swan Valley Forest Resources Division
PO Box 998
Swan River, MB R0L 1Z0



Scale = 1 : 30 000



Mapping-Universal Transverse Mercator-Zone 14 North North American Datum-1983
Digital Data Developed from 2008 1:15 000 Supplimental Air Photography, 1:50 000 Digital Base Mapping, 2004-2012 Ortho Rectified Air Photos, field notes, and other available Coverages.

Map Symbol Legend

Backcountry

Recreational Development Resource Management

Ecological Reserve Area of Special Interest

Proposed Ecological Reserve Lakes and Waterbodies

Rivers & Streams

wetlands **Administrative Areas** Forest Management Units

Operating Areas Geographic Locations First Nations Lands

TLE Lands - Selections and Acquisitions Proposed Harvest Areas 2022 - Harvest

2022 - Contingency 2023 - Harvest 2023 - Contingency 2024-2026 - Harvest

Regenerating Blocks

☐ Potential Harvest Areas **Prior Harvest** Certificate Issued 2020-2021

Permanent Crossings Existing Bridge Existing Crossing

Existing Culvert **Proposed Crossings** Proposed Bridge

— Railways

Heritage Trail Designated Route

Snowmobile Trails

Transmission Line

Resource Roads

--- Closed Roads

Existing All Season

Existing Seasonal

Proposed All Season

--- Proposed Seasonal

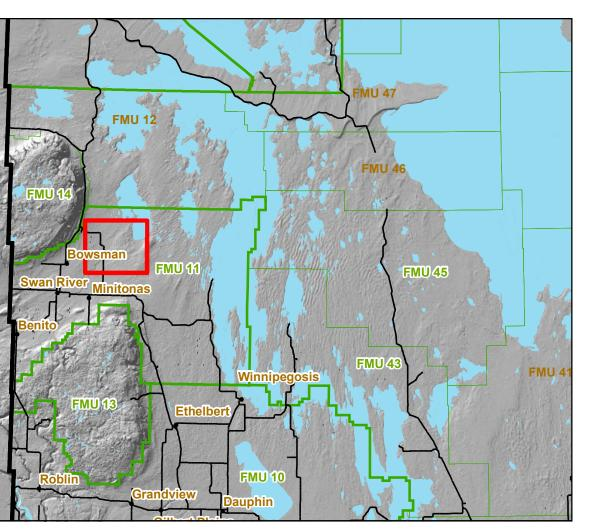
Road Closure

© Existing Gate

© Proposed Gate

····· Trails





Mapsheet Locator Plan

Although we take great care in the preparation of this information and are confident that it is accurate, we do not give any warranty as to its accuracy or suitability for any purpose other than as stated in writing in attached documentation. Users therefore assume the risk associated with the accuracy and results of the contents of this document, other supporting text and digital information. To the extent that the information has been generated by LP, Louisiana-Pacific retains all copyright.