

Hydrology Input for East Duck Mountain IWMP

prepared by

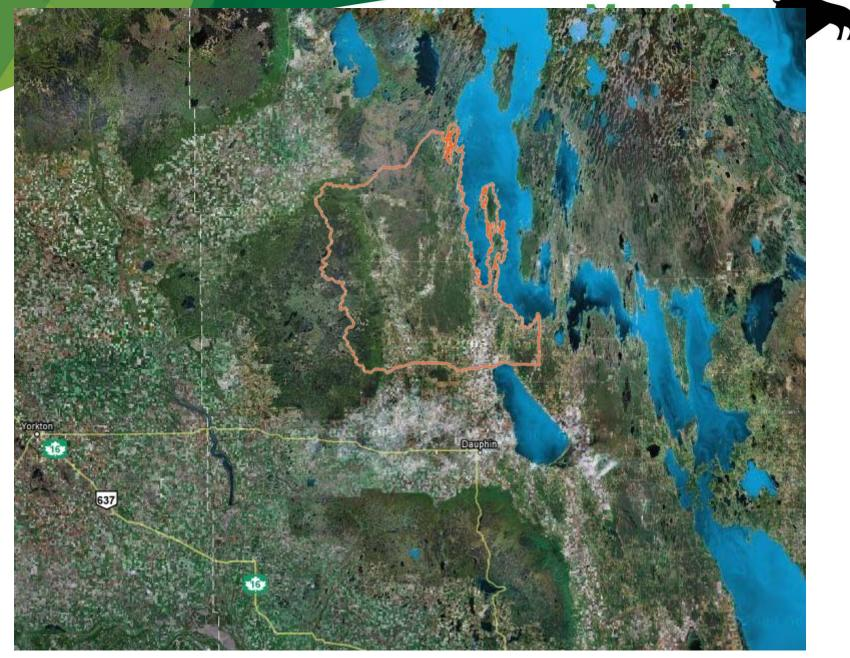
Manitoba Water Stewardship



Outline

- Overall view of:
 - drainage area
 - gauging stations
 - meteorological stations
- Runoff from selected rivers
 - annual volumes
 - monthly distributions
- Climate
 - precipitation
 - air temperature
- Flood flows



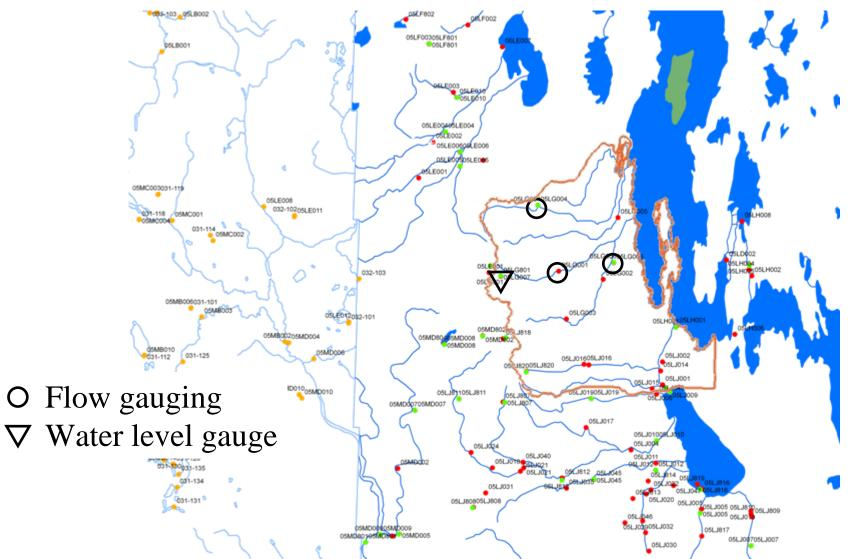


Source: Google Maps



Gauging stations in

East Duck catchment





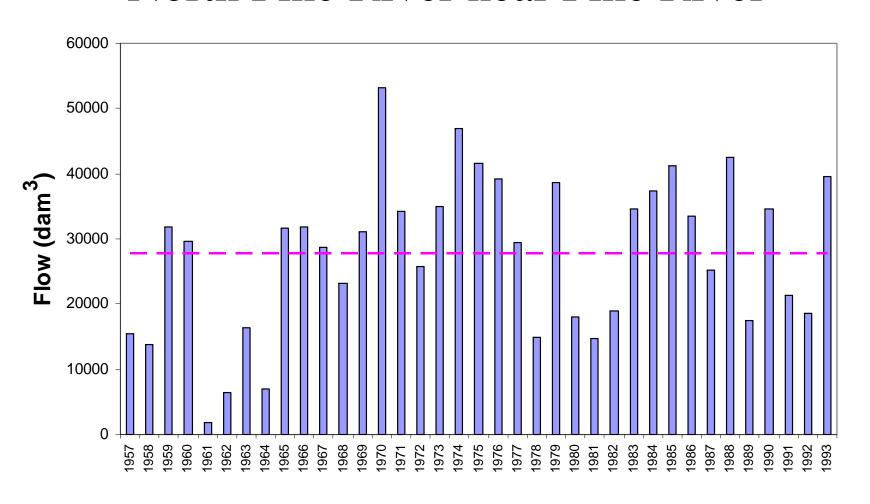


Summary of investigated stations

Measurement	Station #	Station name	Series	
Flow	05LG001	North Pine River near Pine River	1957 - 1993	
	05LG004	North Duck River at Cowan	1968 - 2007	
	05LG006	Garland River near Duck River	1967 - 1993	
Water level	05LG801	Beaver Lake near Pine River	1959 - 2008	

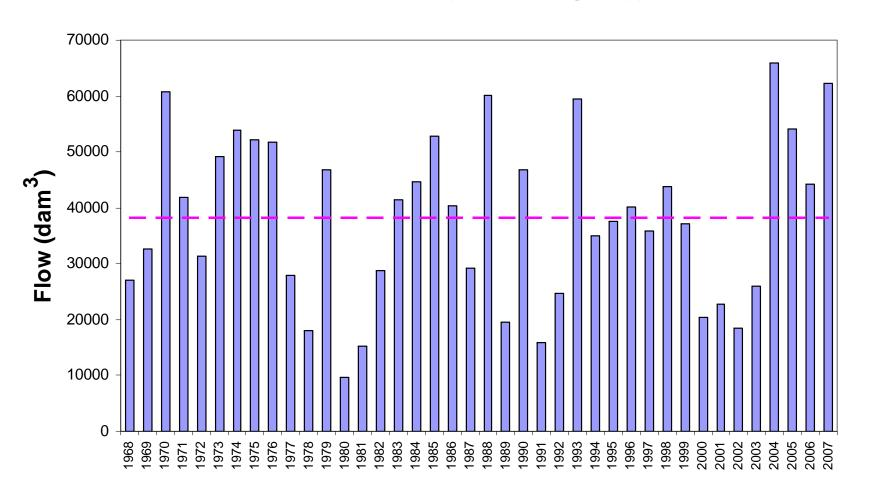


Annual flow volumes of North Pine River near Pine River



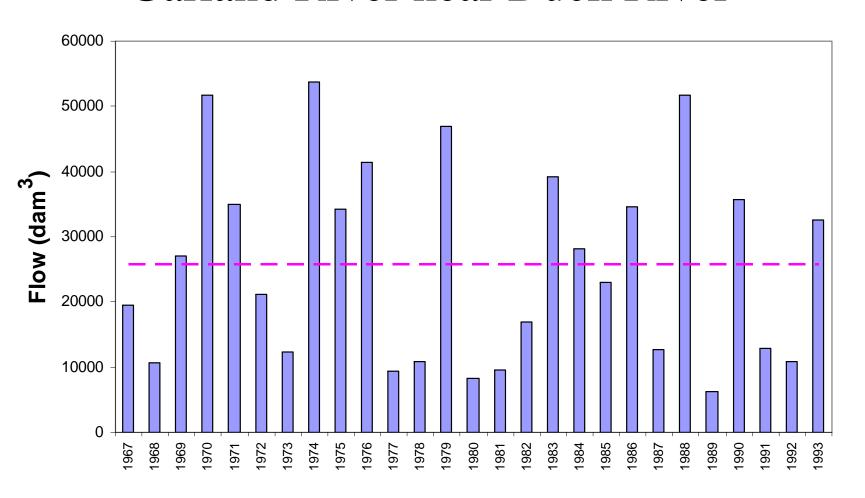


Annual flow volumes of North Duck River at Cowan





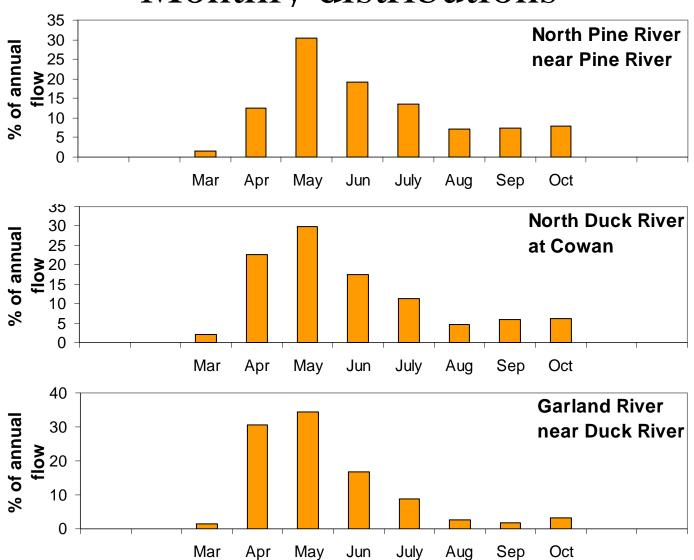
Annual flow volumes of Garland River near Duck River







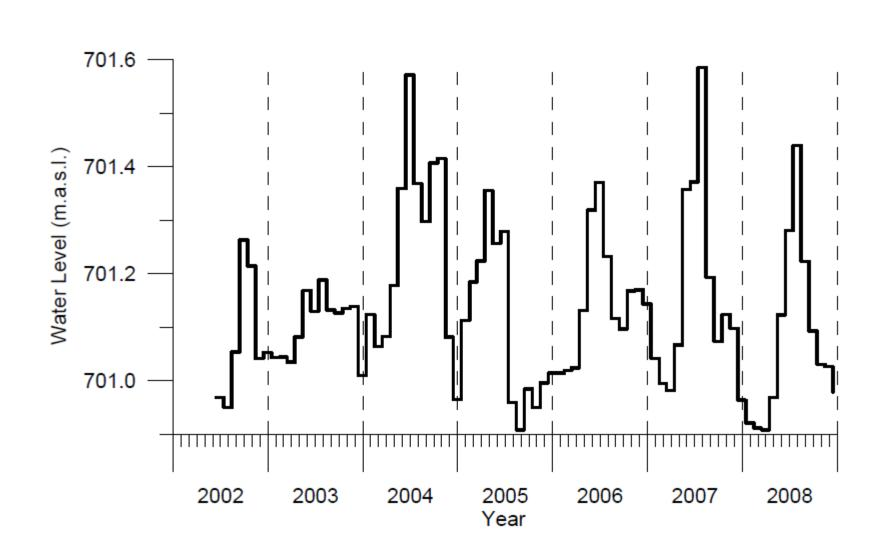
Monthly distributions





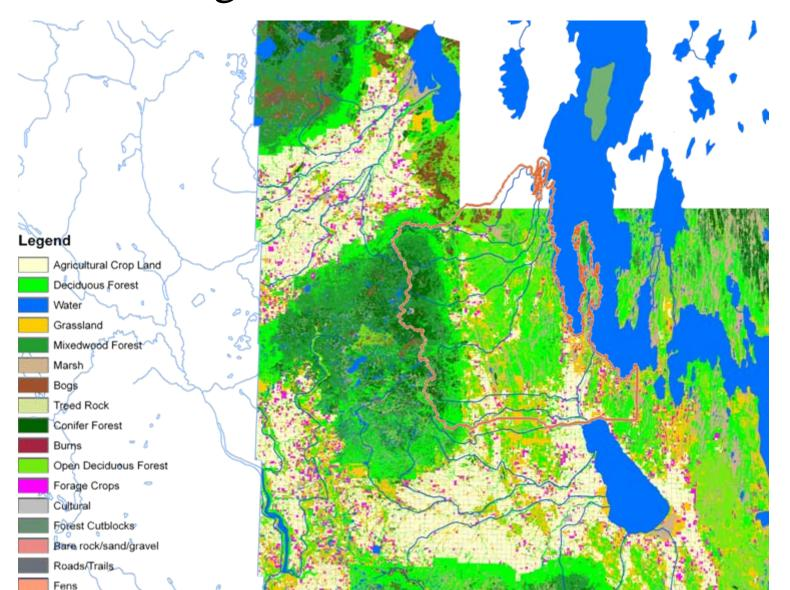


Mean monthly water levels in Beaver Lake





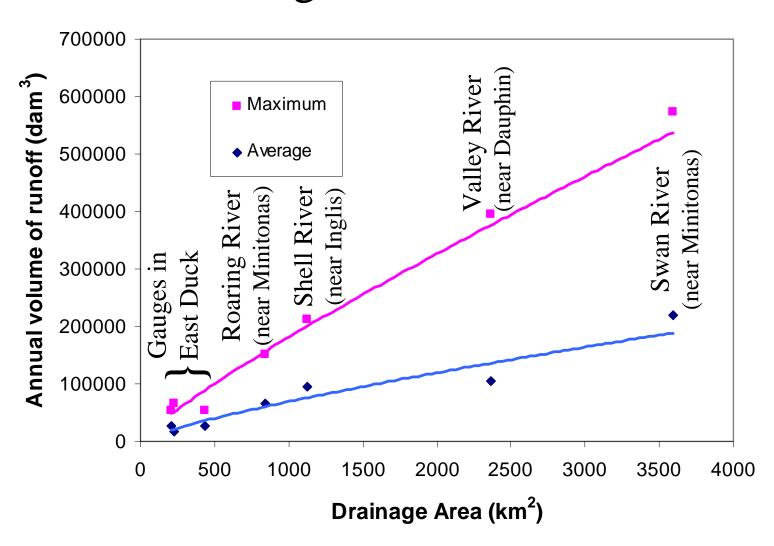
Land usage in East Duck catchment







Regionalisation





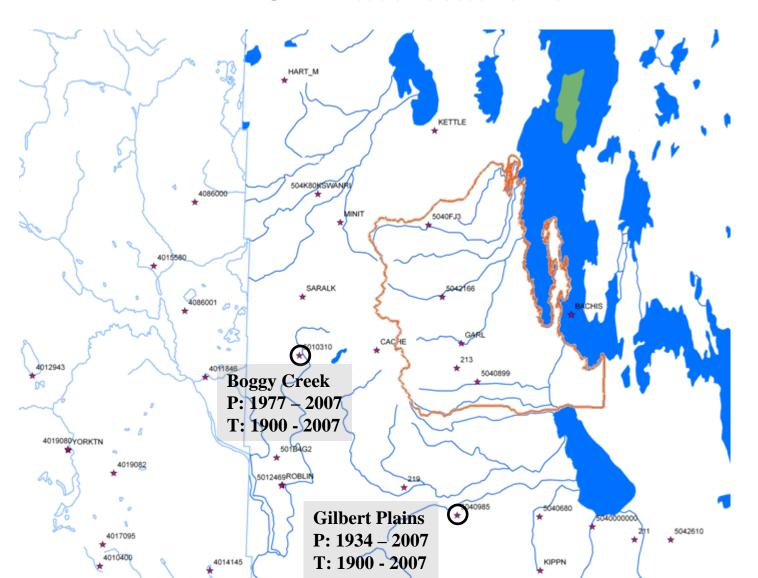


Summary of investigated stations

Catch- ment	Station #	Station name	Drainage area (km²)	Average annual discharge (dam³)	Maximum annual discharge (dam³)	High volume years
Swan Lake	05LE005	Roaring River near Minitonas	838	65,438	150,465	1988
	05LE006	Swan River near Minitonas	3,590	218,614	573,923	1995, 1988, 2006
East Duck	05LG001	North Pine River near Pine River	210	27,723	53,255	
	05LG004	North Duck River at Cowan	223	18,142	65,835	2004, 2006
	05LG006	Garland River near Duck River	434	25,809	53,770	
Shell- mouth	05MD005	Shell River near Inglis	1,130	95,484	211,678	1995
Dauphin Lake	05LJ010	Valley River near Dauphin	2,360	103,683	395,048	1995



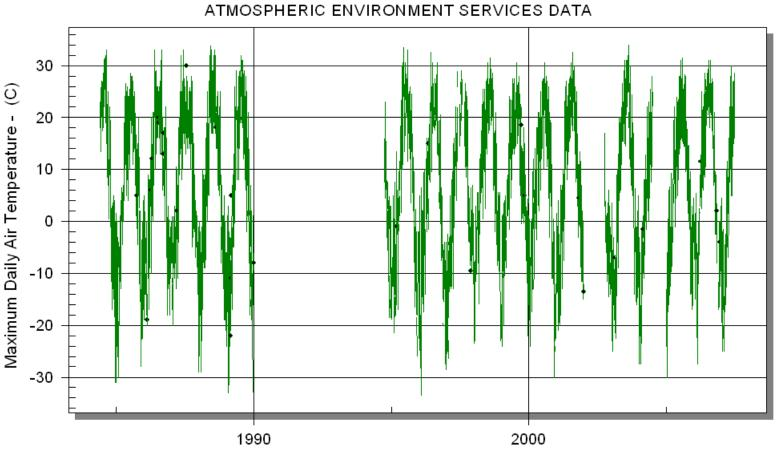
Climate stations





Air Temperature at Boggy Creek

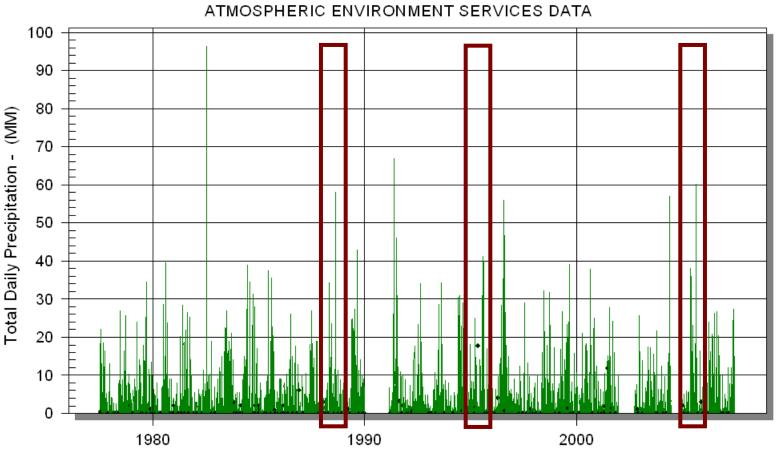






Precipitation at Boggy Creek

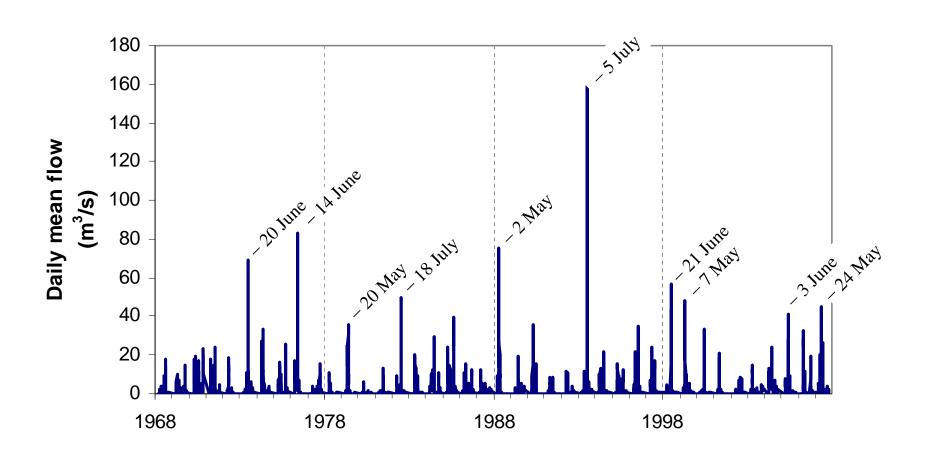






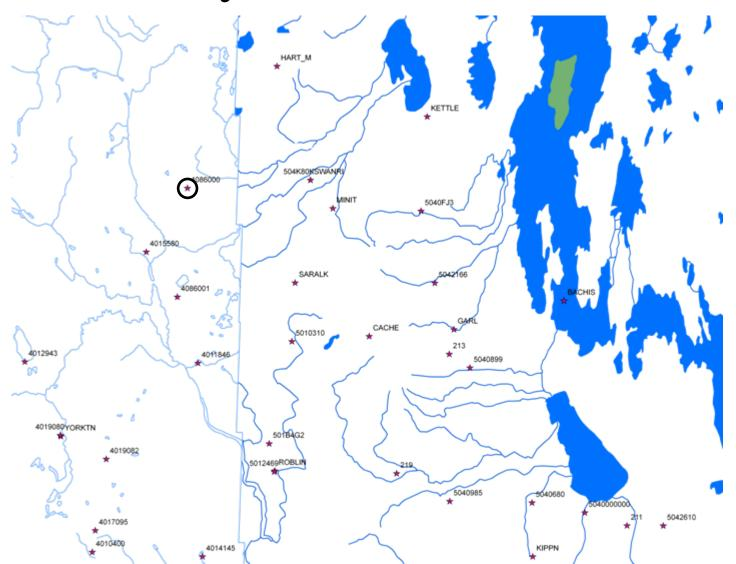


Daily mean flows of North Duck River at Cowan





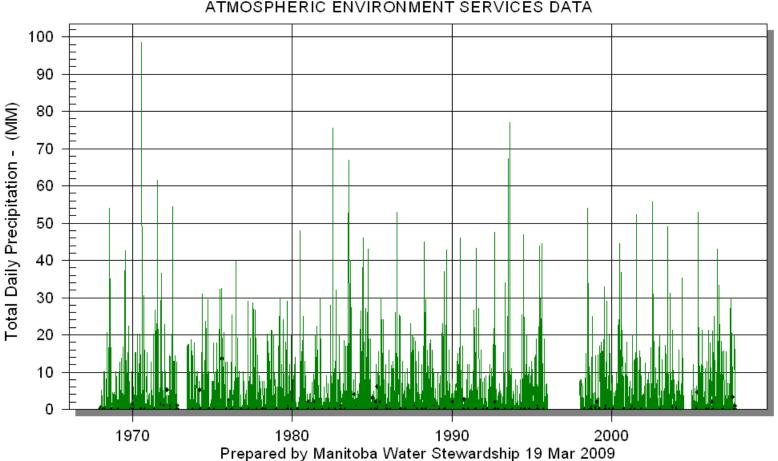
Pelly climate station





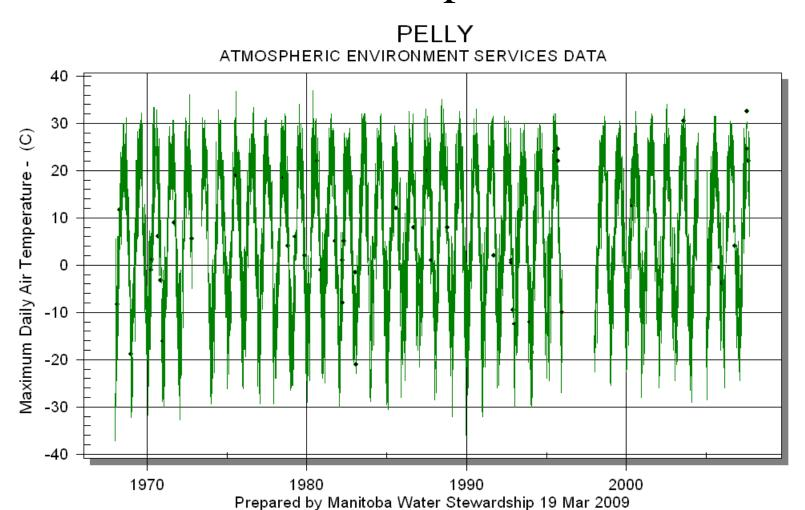
Precipitation

PELLY
ATMOSPHERIC ENVIRONMENT SERVICES DATA



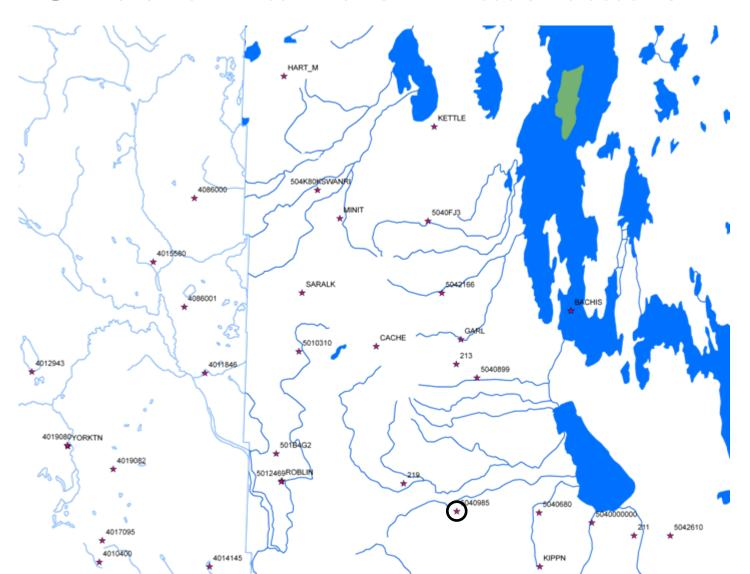


Air Temperature





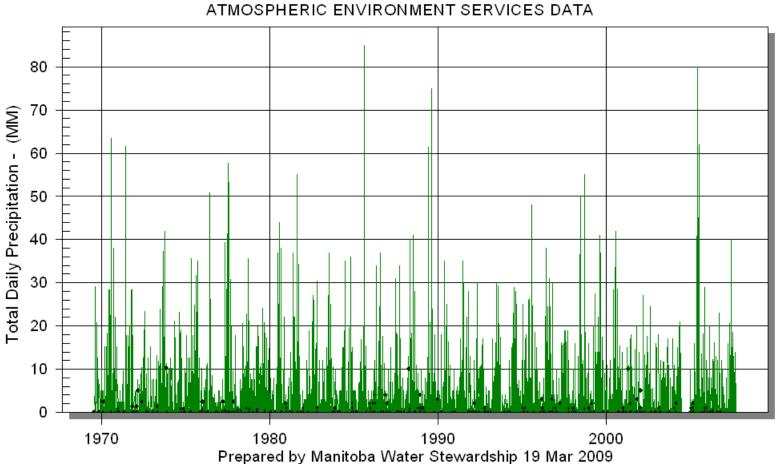
Gilbert Plains climate station





Precipitation

GILBERT PLAINS ATMOSPHERIC ENVIRONMENT SERVICES DATA





Air Temperature

GILBERT PLAINS ATMOSPHERIC ENVIRONMENT SERVICES DATA

